

2nd Workshop for Charting Regions Coordinators

Region M – Self assessment on the role of Charting Coordinators

Agenda Item 4

NCWG-5, Workshop for Charting Regions, Stockholm, Sweden, 4 November 2019



CONTENTS

International Hydrographic Organization

Region M Scheme & Development

Responsibilities & Co-ordination

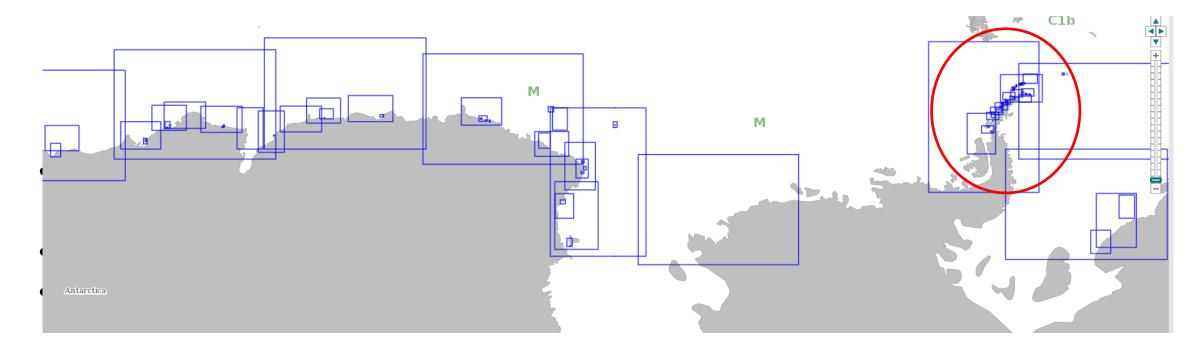
Opportunities

NCWG-5, Workshop for Charting Regions, Stockholm, Sweden, 4 November 2019



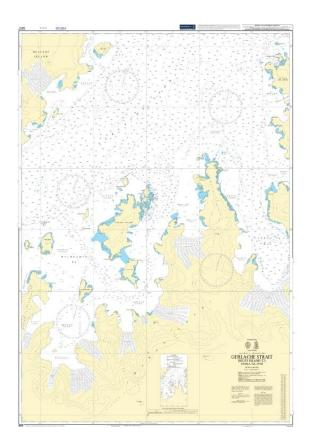
DEVELOPMENT AND MAINTENANCE OF INTEGRATED INT CHART / ENC SCHEMES IN REGION D (ANTARTICA)

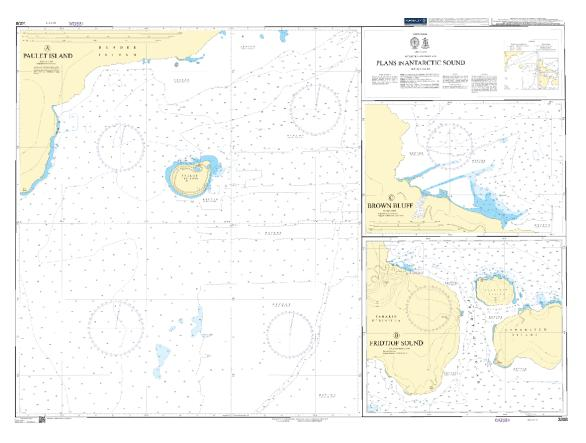
- 92 INT charts, 115 schemed (23 to be published)
- Majority of charts cover the Peninsula





- New INT charts continue to be published
 - INT 9144 & 9166 published in 2019

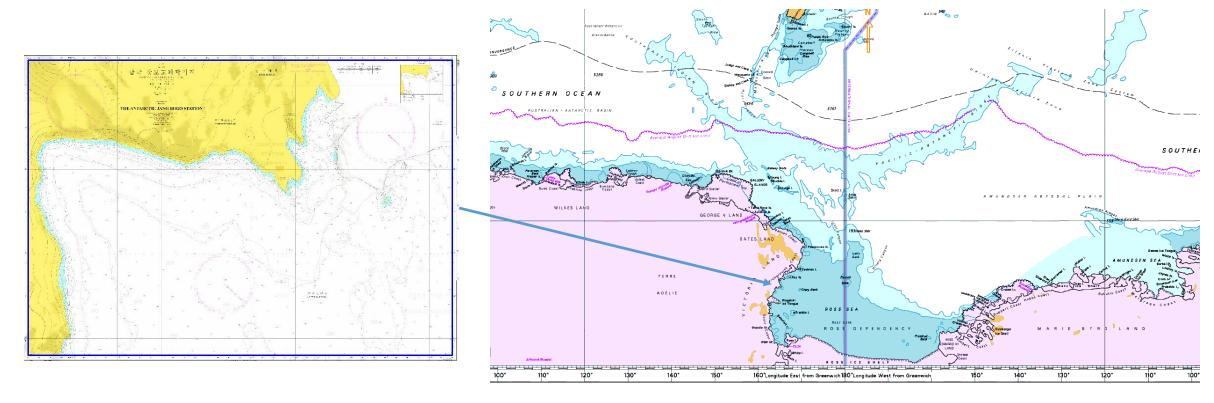




NCWG-5, Workshop for Charting Regions, Stockholm, Sweden, 4 November 2019



- New INT charts continue to be proposed
 - Republic of Korea proposal currently being considered by HCA



NCWG-5, Workshop for Charting Regions, Stockholm, Sweden, 4 November 2019

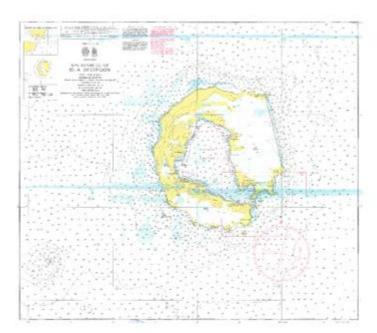



ALLOCATION OF PRODUCTION RESPONSIBILITIES AND COORDINATION IN REGION M (ANTARTICA)

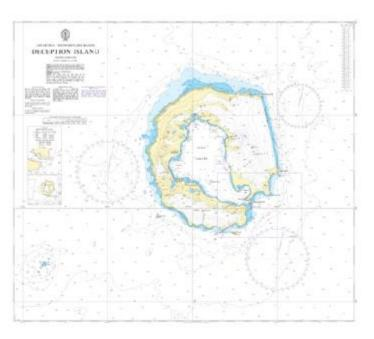
- Existing production responsibilities are defined by the region M scheme
- Proposals are sent to the co-ordinator for review and then circulated to HCA charting/technical representatives by the regional co-ordinator
- Following review the final recommendation is circulated to the HCA members by the Assistant Director (Yves)
- Work is generally by correspondence but I intend to use technical engagements and RHCs as opportunities to discuss relevant matters



- In areas of interest there can be multiple producers of national charts.
 - Deception Island charted by Argentina, Chile, Russia, Spain & UK
 - INT chart produced by Argentina, equivalent ENC by Chile







New proposals in region will need consider ENC requirement



OPPORTUNITIES FOR REGION M

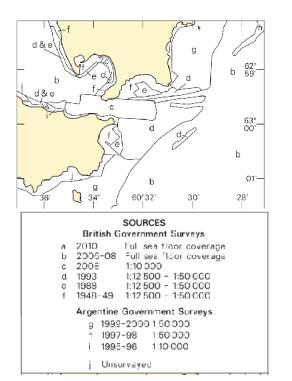
International Hydrographic Organization

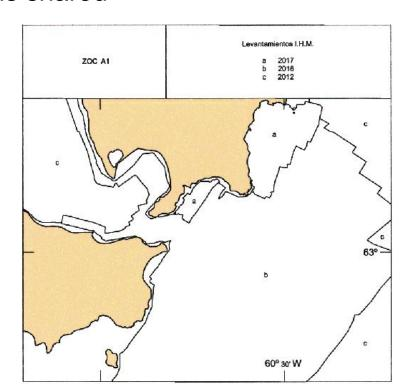
- Encouraging alignment between ENC and INT chart production and content
 - Single producer of the INT chart and equivalent ENC aligned data content

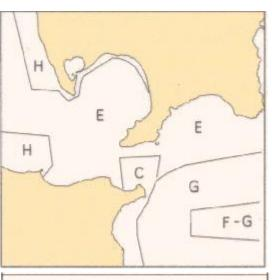
 Need to ensure new ENCs without a paper chart equivalent are submitted to the co-ordinator



- Where HO compilation resources are limited the region needs to review its ability to update products for the latest survey information.
 - To avoid charting nations moving away from the INT scheme/concept
 - To demonstrate use of data collected
 - To ensure data is shared



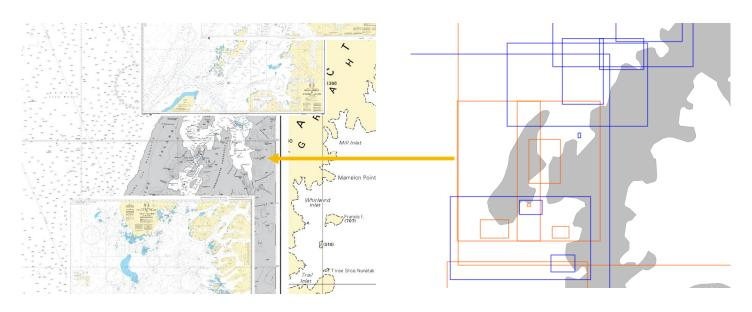








 Reviewing outstanding INT coverage to meet customer demand and changes to regulations



- No INT chart produced currently equates to no ENC is this due to lack of data or resource
- Could 1 chart provide the same coverage solution with less resource

> Improving the monitoring of data sharing within region to promote the timely updating of navigational products. (HCA16/21)

 Where possible avoid the duplication of modern surveys in the same area



Thank you for your attention