Eliminating ENC Overlaps USCHC Case Study

WENDWG5 – Agenda Item WWG5-05B March 3-5 2015

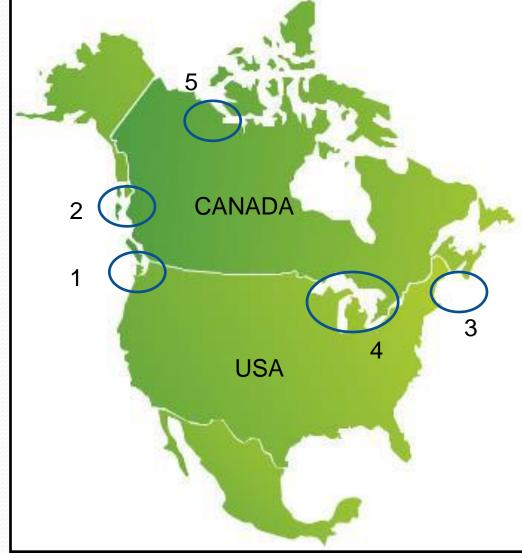




Overview

- The IHO's Revised WEND Principles (1/1997 as amended) state:
 - ENC duplication should be avoided. Only one country should be responsible for ENC production in any given area.
 - Responsibility for the production of ENCs can be delegated in whole or in part by a country to another country, which then becomes the producing country in the considered area.
 - When the production limits are the official limits for national jurisdiction waters, commercial rights shall belong to the ENC producing country.
- The USCHC has worked for several years to harmonize its ENC coverage and this presentation will share the experiences that were encountered in this effort

Target Areas of ENC Overlap



- 1. Juan de Fuca Strait
- 2. Dixon Entrance
- 3. Gulf Maine
- 4. Great Lakes
- 5. Beaufort Sea

United States-Canada Hydrographic Commission

Magnitude of Overlaps

Band	Number of US produced ENCs affected	Number of Canadian Produced ENCs affected
1	1	2
2	6	12
3	11	10
4	8	16
5	10	17
6	1	0
Total	37	57

The USCHC identified a total of 94 **ENCs** affected by overlaps in six scale bands.

Challenges, Practices, Lessons Learned

- Navigational Purpose Usage Band Differences
- Unique language requirements
- National Boundaries Cartographic Boundaries
- Flexibility in Usage Bands
- Reconciling Reduced National Coverage
- Commercial Rights / Intellectual Property
- Client Outreach and Feedback
- Sustainability and ENC Maintenance
 - ENC portfolio modification and integration

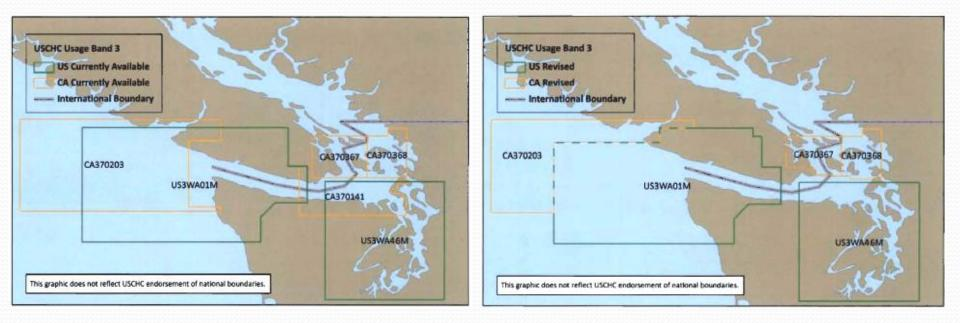
Note – Policy decisions \geq technical effort

Unique Language Requirements

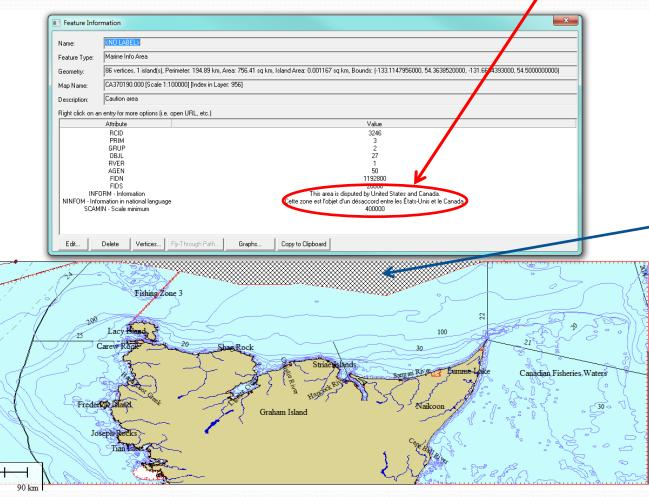
- Canada's Official Languages Act require official navigational products to be both English and French
- United States products are English only
- USA agreed to incorporate French text
 - Canada provide copy-ready French translations
 - US would not QC the content
- Codified in a 'Coding Guide for Transboundary ENCs agreement

National Boundaries – Cartographic Licence

Mariner Needs Considered Over National Boundaries



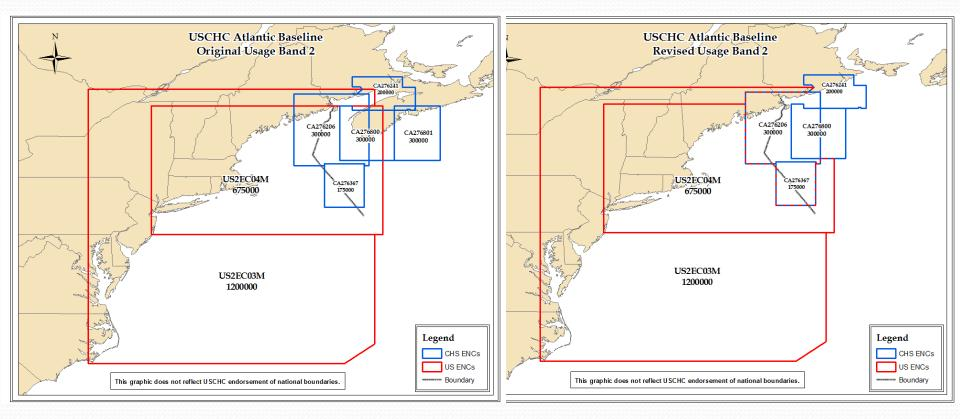
This area is disputed by the United States and Canada National Boundaries – Cartographic License



Canada ENC CA370190 showing disputed area and the associated note found in the information fields within **ENC**

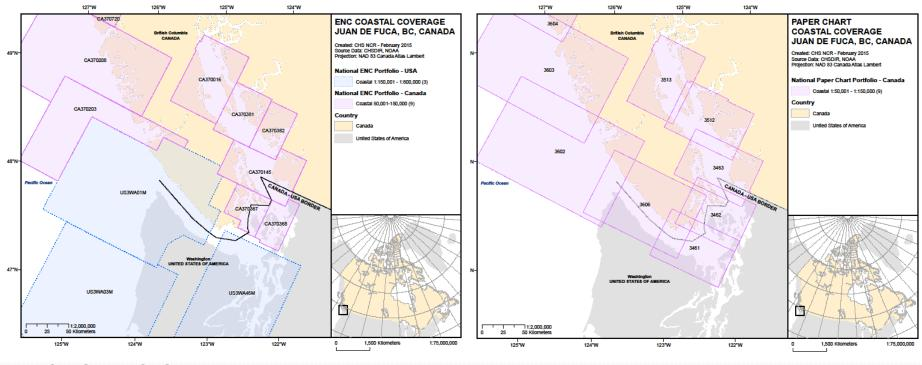
Reduced National Coverage

Nations Agree to accept Official Coverage of Another Nation



Reduced National Coverage – A Canada Case

 ENC coverage by a Member State begins to diverge from its Paper Chart portfolio



CHS ENC Coverage-Magenta

CHS Paper Chart Coverage-Magenta

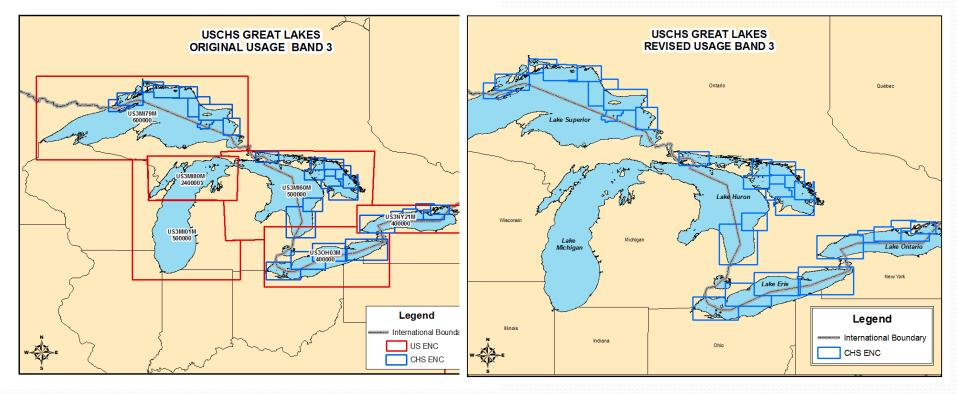
Flexibility in Usage Bands

• Canada and US had established their usage bands ranges before they were defined by the S-57 Standard

Navigational Purpose	Code	NOAA Scale Ranges	CHS Scale Ranges	IHO Recommended Scale Ranges
Berthing	6	<1:5,000	1<1:2,000	<1:4,000
Harbor	5	1:5,001-1:50,000	1:2,001-1:20,000	1:4,001-1:21,999
Approach	4	1:50,001-1:150,000	1:20,001-1:50,000	1:22,000-1:89,999
Coastal	3	1:150,001-1:600,000	1:50,001-1:150,000	1:90,000-1:349,999
General	2	1:600,001-1:1,500,000	1:150,001-1:500,000	1:350,000-1:1,499,999
Overview	1	>1:1,500,001	>1:500,001	>1:1,500,000

Flexibility in Usage Bands

• US agreed to shift ENC at scales between 1:240K and 1:600K to UB2 where Canada and US had more similar scale ranges and thus improve navigation product coverage for mariners



Commercial Rights & Intellectual Property

 Each USCHC MS has full rights and responsibility for distribution (commercial rights) of Transboundary ENCs which it produces

Intellectual Property Rights were encoded into ENCs:

© Fisheries and Oceans Canada 200X / Pêches et Océans Canada 200X. Published by the Canadian Hydrographic Service / Publié par le Service hydrographique du Canada. A licence is required from the Canadian Hydrographic Service (www.charts.gc.ca) to reproduce or distribute this work.

In addition, this product contains U.S. Government works or data, and is published with the authorization of the Office of Coast Survey. No copyright is claimed by the United States Government under Title 17 U.S.C. with regard to their works or data contained in this product. Therefore no license is required from the U.S. Office of Coast Survey to reproduce or distribute U.S. data shown on this product.

Client Outreach and Sustainability

- A mutually agreed upon communication plan was developed to include a web notice presence plus a direct communique to selected user groups
- A Level of Service Agreement for data exchange was developed and this remains evergreen for updates as found appropriate

Continued Communication

- Due to changing schemes, occasionally issue new ENCs with an overlap
- Work bi-laterally within the established framework to resolve the issue
 - Currently have three areas of minor overlap

Conclusions

- USCHC gained valuable technical and policy experience while resolving its ENC overlaps
- Member States may benefit from experience of others
- No existing IHO repository for the documenting RHC achievements in resolving ENC Overlaps
- <u>**Recommendation 1:**</u> Note the Best Practices document by USCHC for resolving ENC overlaps
- <u>Recommendation 2:</u> Agree to establish a document repository on the WENDWG webpage and invite MS' to document and submit their achievements in resolving ENC overlaps in their region.

Questions?