EAtHC11-09.1C







National Report 11th EAtHC Meeting

Technical Activities

25th November 2010



IHPT Mission & Tasks

(...) Develop activities related to marine sciences and technologies ...



Environmental Support to Naval Operations

Public Service

R&D

National & International Cooperation

Provision of Services






Areas of Activity

Hydrography

Marine Geology



Oceanography

Chemistry & Pollution

Navigation



Technical and Scientific Data



Physical Oceanography, Chemistry and Marine Geology

Base Environmental Characterization

Environmental Monitoring

Operational Forecast

Applied scientific Research



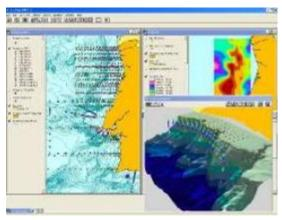
Data Centre

GIS Support to:

- R&D activities
- Naval operations

Technical and scientific data bases

IDAMAR





<u>Hydrographic Surveys – Multibeam systems</u>

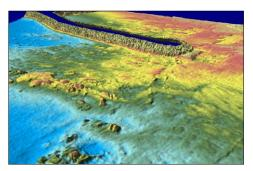




<u>Deep waters (2 systems) > 200m</u> Shallow /medium waters < 2000 m







Shallow waters (2 portable systems) < 120m (high resolution)



Hydrographic Surveys

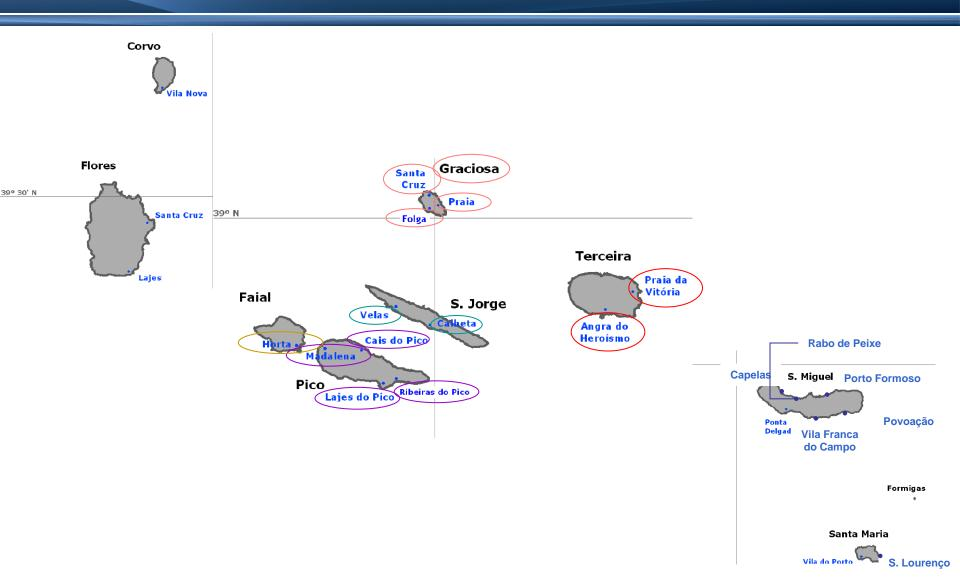
Status of Hydrographic Surveys (C-55) (update 2010)

		Α	В	С
Portugal (Continental Portugal)	depths < 200 m	100	0	0
	depths > 200 m	99 (98)	0	1 (2)
Portugal (Madeira Archipelago)	depths < 200 m	65 (62)	0	35 (38)
	depths > 200 m	66	1	33
Portugal (Açores Archipelago)	depths < 200 m	54 (53)	46	0 (1)
	depths > 200 m	55 (18)	1	44 (81)





Hydrographic Surveys





Hydrographic Surveys

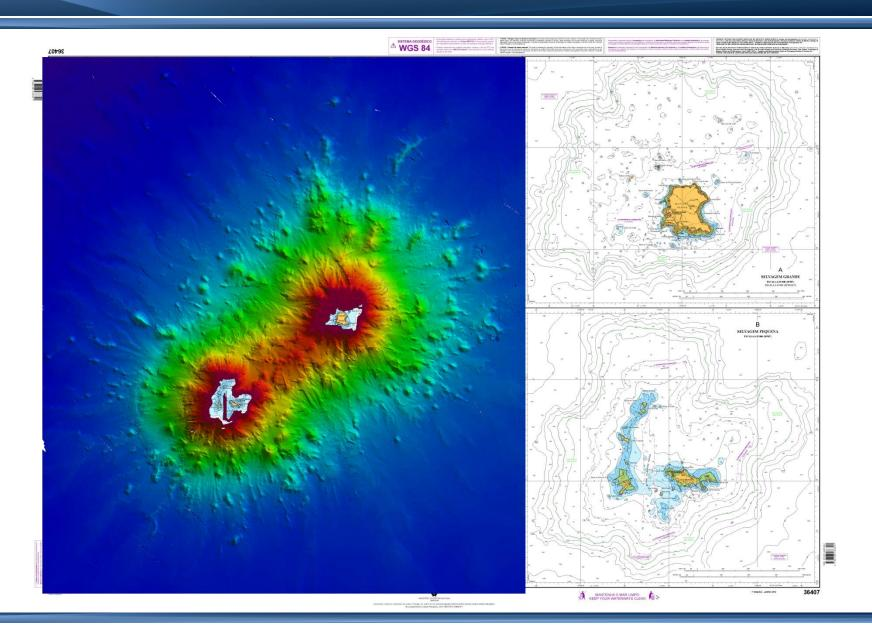


Ilhas Selvagens





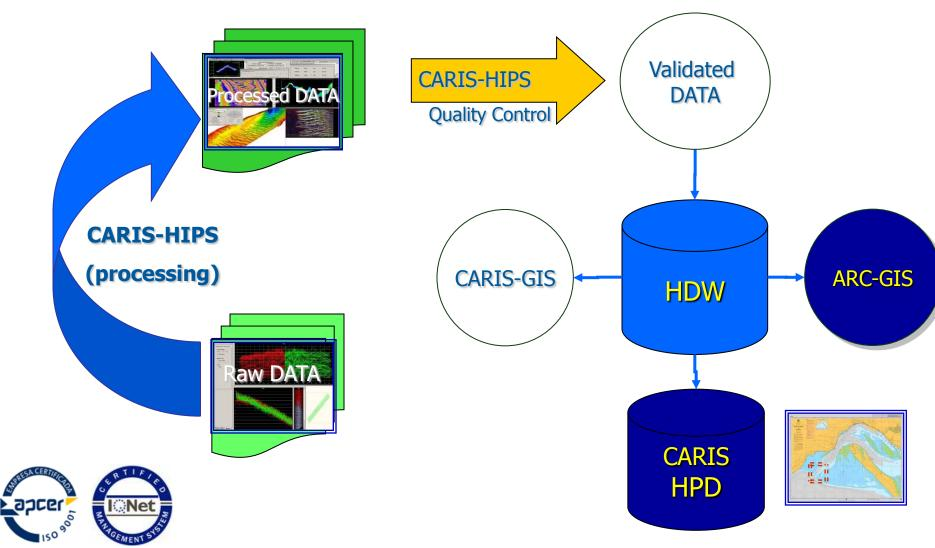
Hydrographic surveys








Cartographic Production



ISO 9001 - Quality Management Systems Certification (2008)



Cartographic Folio



NC: 85

Oceanic, costal, approach & harbour series – 55

Leisure series – 12

Fishery series – 6

Instruction series – 1


Military series - 2

Bathymetric series – 3

Sedimentological series – 8

ENC: 76

Available through IC-ENC

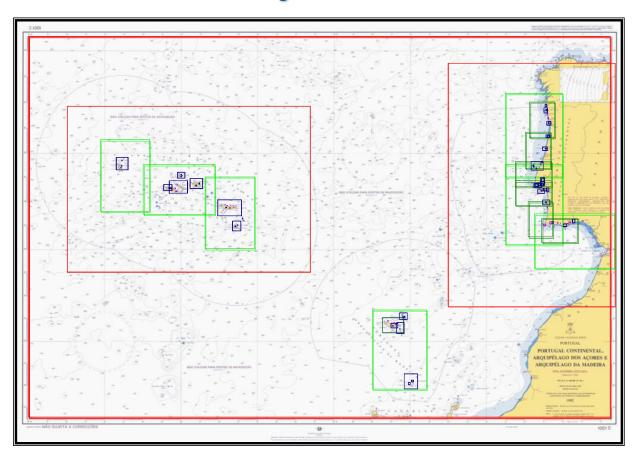




Cartographic Production

National scheme

Median Scale





Nautical Charts:

- NC Production (New Eds.): 24 (11th Meeting)
 26 (10th Meeting)
- Migration to WGS 84 (56%);

Electronic Navigational Charts:


• ENC Production (New Eds.): 41 (11th Meeting) 35 (10th Meeting)

Completion of ENC coverage and NC Folio in 2010.





Print on Demand



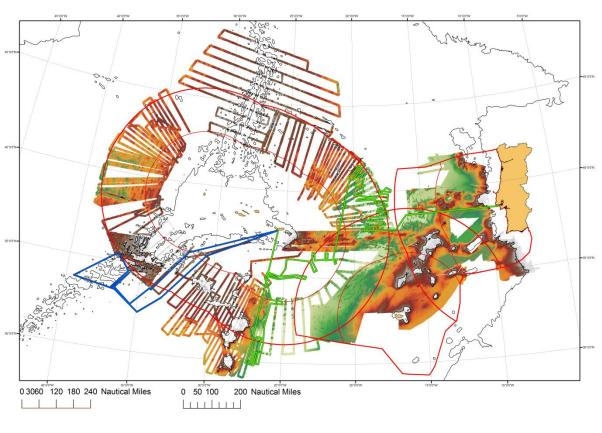
2010:

78% of PT cartographic folio is available on PoD;



Other hydrographic activities

Continental Shelf Extension



Portugal submitted the proposal of extension of the contiental shelf to the CLCS on May 2009.

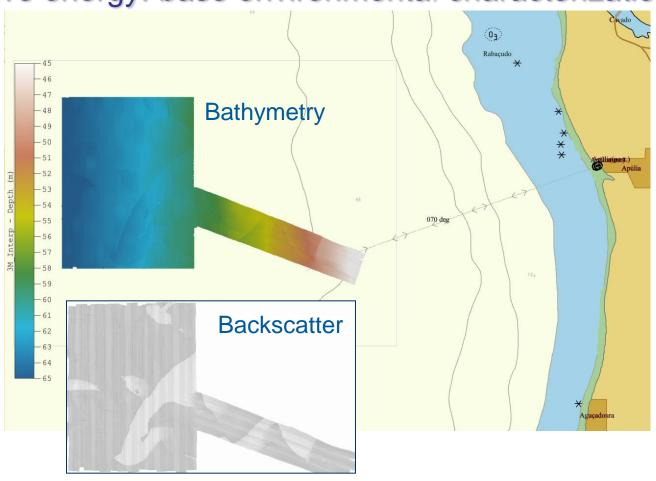
1 000 days of surveys on board Hydrographic ships, (**1,8 Million Km2**).





Other hydrographic activities

Wave energy: base environmental characterization





Safety of Navigation

- Nautical Publications;
- Navigation Methods;
- Notices to Mariners;
- Coastal Navigational Warnings.



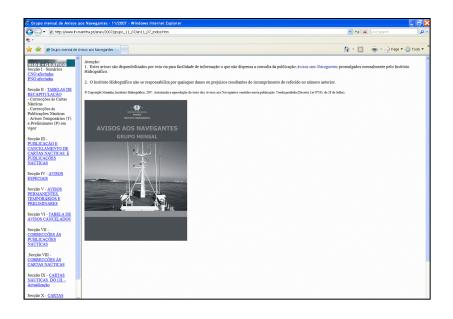


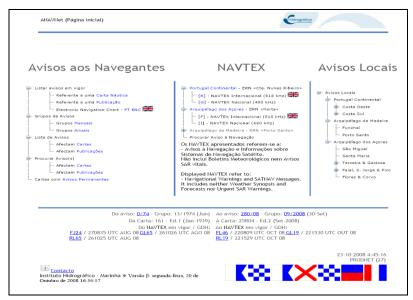


Dissemination of **NtM**

1999 released in IHPT official website **NtM** as a single PDF file;

2007/2008 released in IHPT official website a **NtM** service – the ANAVnet.





Education & Training

School of Hydrography and Oceanography

- Hydrography course (IHO Cat. A);
- Hydrography course (IHO Cat. B).

The courses are taught in Portuguese.



Cooperation within EAtHC Region

IHPT followed up the cooperation with Cape Verde (framed by Bilateral Agreement);

√ 7 Hydrographic Surveys (2009 - 2010);

(Completion of harbor surveys, initiated 2005)

- NC "Porto Grande" (DEC 2008);
- NC "Palmeira and Sta. Maria (Sal) and Sal-rei (Boavista)" (JUN 2009).





World Hydrography Day, 2010


1st Hydrographic Engineering Conference

(80 papers & 140 participants)

This event will take place every two years at IHPT.



IHO Manual on Hydrography Portuguese version







www.hidrografico.pt

