

Fugro Services: Marine Expertise and Experience in Hydrography

Presentation for the Hydrographic Committee on Antarctica

Don Ventura, Fugro Pelagos Incorporated

11 October 2012



Company Profile



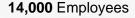


Fugro provides the **people, equipment, expertise and technology** that support the exploration, development, production and transportation of the world's natural resources.

Resources









70 Vessels



75 CPT Trucks



27 Laboratories



29 Jack-up Platforms



60 Aircraft



250 Land-based Drill Rigs17 Offshore Drill Rigs



151 ROVs



8 AUVs




282 Offices

Fugro's **people**, **vessels**, **equipment** and **facilities** are continually growing in number and capability in order to meet the demand for continuous high quality services in ever-more challenging regions of the globe.

Fugro Pelagos Services & Products






- Services Lines
 - Hydrographic Surveying/Charting
 - Cable Route Survey
 - Coastal Zone Mapping
 - UNCLOS/EEZ
 - Ports and Harbors Survey
- Product Lines
 - Positioning software
 - Positioning signals










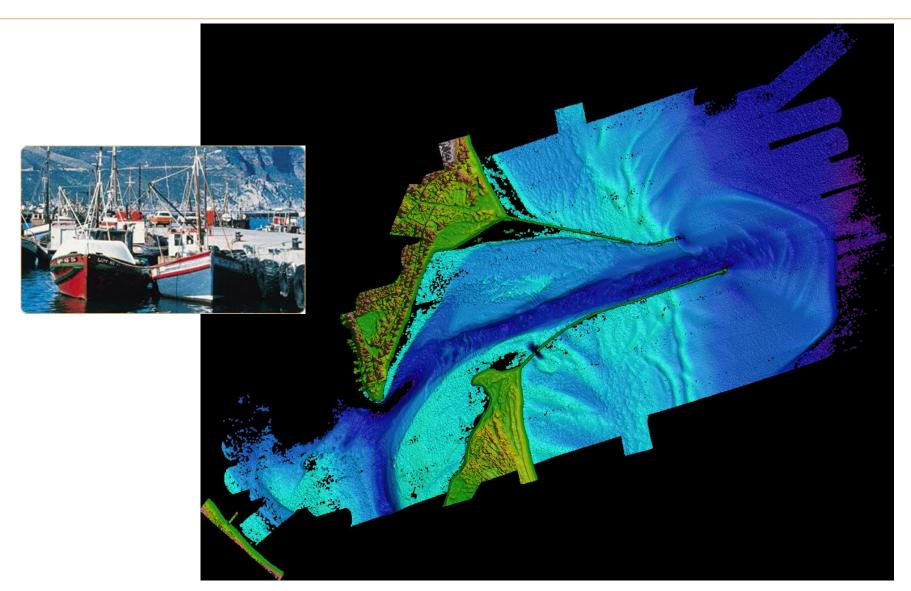
Hydrographic Charting





Ports & Harbor Surveys




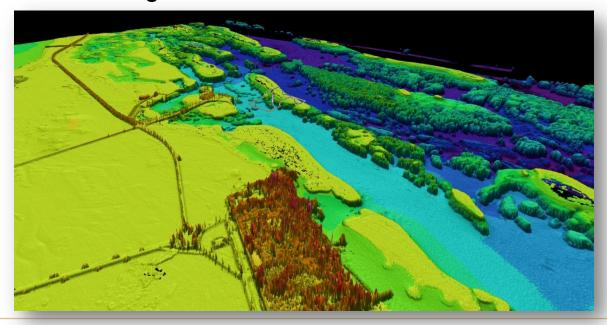




Fugro ALB Systems: Optech SHOALS 1000T


- Optech SHOALS 1000T
 - 2000Hz
 - Nd:YAG pulsed dual frequency laser
 - 532, 1064nm (green and near-IR)
 - IR reflects from seasurface; green from seabed
 - Orientation and navigation through Applanix POS AV410 IMU
 - Includes 8mp digital camera firing at 1Hz; resolution 8-20cm












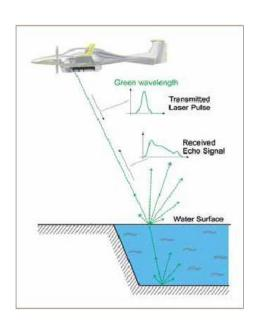


- System designed and built by Fugro ALB
- Capable of meeting IHO Order 1a
- •High powered laser capable of depths to 80m subject to environmental conditions
- •Large aperture receiver and automatic gain control for superior system performance
- Efficiently utilizes aircraft of opportunity
- Designed for continual upgrade and enhancements






- Developed by RIEGL Laser Measurement Systems
- System purchased in 2012 (co-owned by FPI and FLC)
- 250 KHz Laser; only 26kg
 - Suited for topo and hydrographic survey
 - Coastline shallow water mapping
 - Riverbed profiling









Fugro ALB systems can operate from fixed or rotary wing aircraft








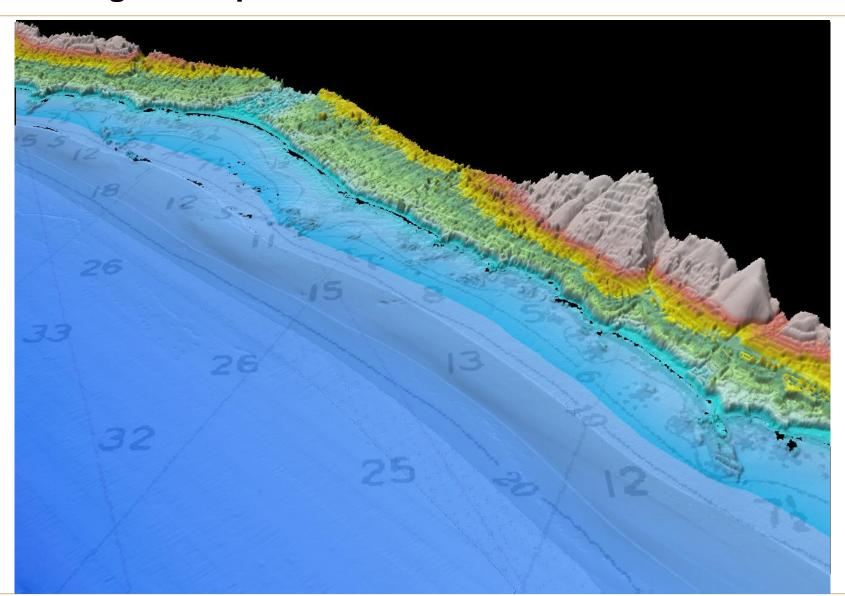
Multiple products from single acquisition








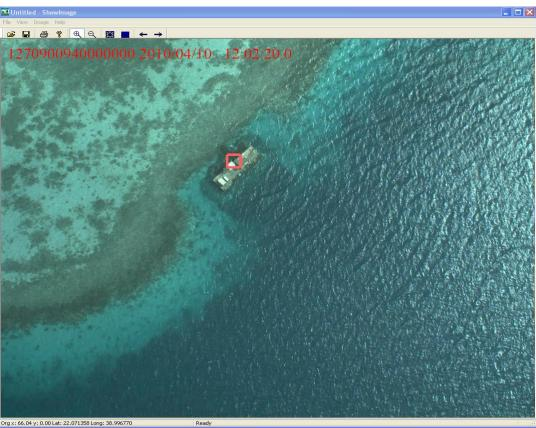
Closing the Gap with ALB



- TUGRO

Additional Datasets – Digital Imagery

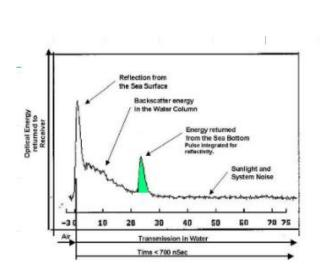




In addition, geo-referenced digital downward looking imagery is used in conjunction with the Lidar data, particularly for the correct interpretation of cultural detail. For example, the geo-referenced imagery is useful to discriminate between boats, navaids and jetties in harbours and marinas, or to identify isolated anomalies as above.

Additional Datasets – Reflectivity



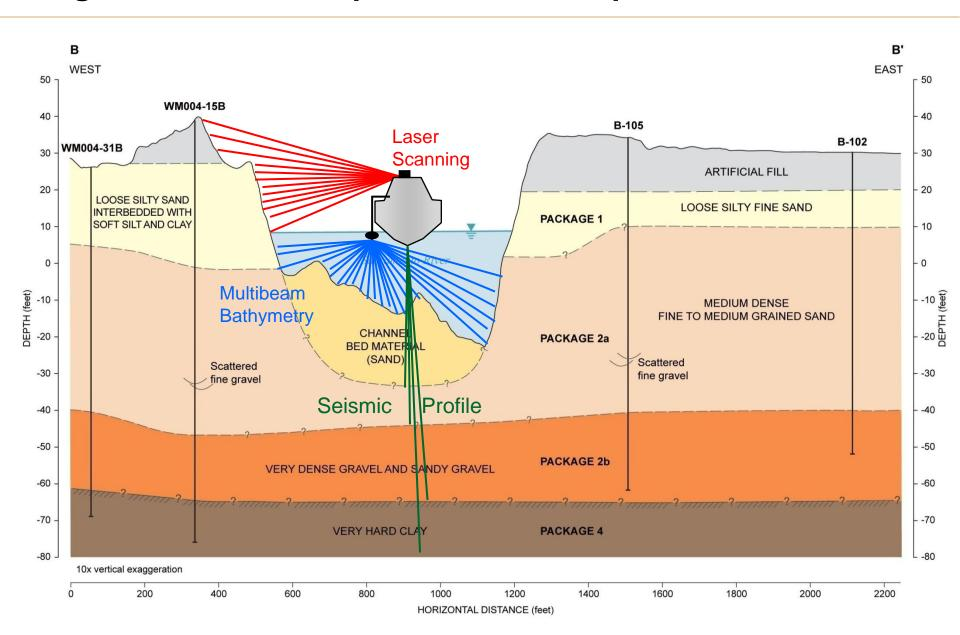




The reflectivity of an ALB pulse represents a measure of the amount of energy reflected from the seabed for each individual laser pulse at the wavelength of the laser, 532 nm (green/blue).


Fugro BOATMAP – Operational Concept








BOATMAP – High Resolution Port Infrastructure







- Distance learning hydrographic surveying courses
- Flexible learning that fits around working patterns and location
- University level qualifications and professional body recognition
- Individual CPD modules, undergraduate and postgraduate qualifications









Our partners

MARINE SCIENCE & ENGINEERING WITH PLYMOUTH UNIVERSITY











Five steps to a degree and professional body recognition Register your interest @ www.plymouth.ac.uk/hydro

Work with a tutor to build the right progression route, tailored to suit your requirements

Join the course!

Complete the lectures, practical surveying sessions afloat and build your portfolio

Graduate with Plymouth University and gain professional body recognition

www.plymouth.ac.uk/hydro



STUDENT

INTERNATIONAL RESEARCH

- Hydrographic Academy

Hydrographic Academy





Distance learning in hydrographic surveying

The Hydrographic Academy represents an exciting, engaging and unique opportunity for anyone interested in gaining academic and professional qualifications within the hydrographic industry.

Working together with industrial partners, the Academy offers students the chance to gain undergraduate and postgraduate qualifications in hydrographic surveying as well as professional body accreditation. Using a combination of distance learning and fieldwork will allow students to progress their knowledge whether they are starting from fresh or honing skills acquired within their working life.

The Hydrographic Academy aims to use the latest concepts and technology in distance and online learning to meet the training and education needs of the global hydrographic survey industry.

Coming soon in 2012

Register your interest

Visit the HA blog







- Whole modules selfcontained on a USB stick
- No need for an internet connection
- Tutor support by email/Skype
- Online discussion area





Thank You

