

HCA13-08.5.1Af

Hydrographic Commission on Antarctica

National Report by

France (SHOM)





Hydrographic Commission on Antarctica

National Report by

France (SHOM)

Surveys: Crowd-Sourcing experimentations

- Charting progress in Antarctica
- Activities Planned for 2014
- Relevant information



Crowd-sourcing experimentations

<u>Target:</u> Sounding acquisition during the Artic expedition with the single beam echo sounder fitted



SHOM provides a Compact Turn-Key System:

- Methodology,
- Hydrographic software,
- Specific user manual,
- Rugged computer,
- Technical support.





Objective:

Test trusted crowd-sourcing and the capacities of use a semi-autonomous Hydrographic system during several months, on a not well known seabed.



Crowd-sourcing experimentations

http://www.tv.reson.com/video/8153079/hydrography-in-antarctica-on-sailboat

Initiative by Xplore Expeditions (IAATO)

Reliability of MBES survey + sailing ship + Antarctica ?

> Cat. B Hydro provided by SHOM





→ 34 hours over 7 days of actual surveys,

→15 square nautical miles of S-44 compliant data (1b to 2 order)

Crowd-sourcing experimentations




Only 6 months after...

- WHD: Survey data handed over to HCA
- >7 Crafty charts as « aids to navigation »

> Expected Chart update by AR, CL, UK

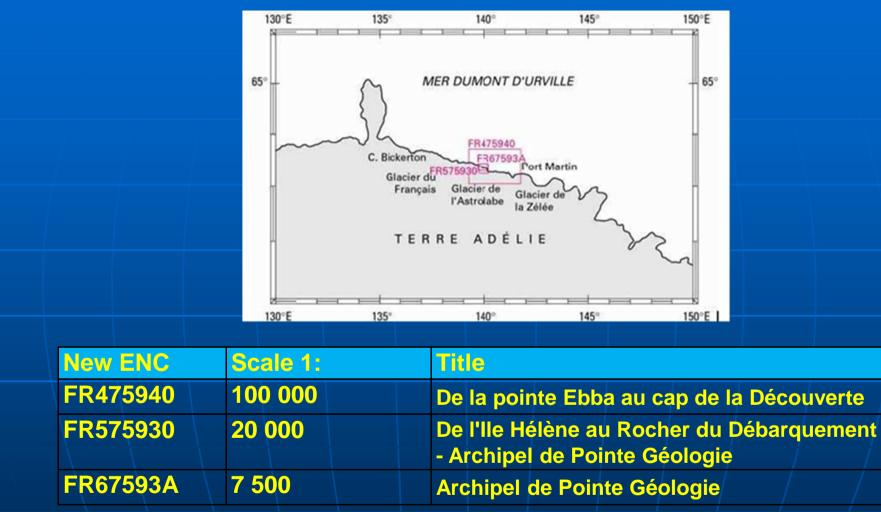
MSI information

PA Rock in the Gerlach Strait, Officialy named « SHOM Rock » Pointed on UK charts 3566 & 3570





Charting progress in Antarctica



→ Planified cells to be precised in 2015-2018 production scheme.



Planned activities for 2013/14



<u>01/2012:</u> full reinstallation including new sensors (Oxygen, PAR and Fluo).
<u>01/2013:</u> data transmission aborted due to some cable problem.
<u>2014: Intervention to fix data</u>
<u>transmission and data download.</u>

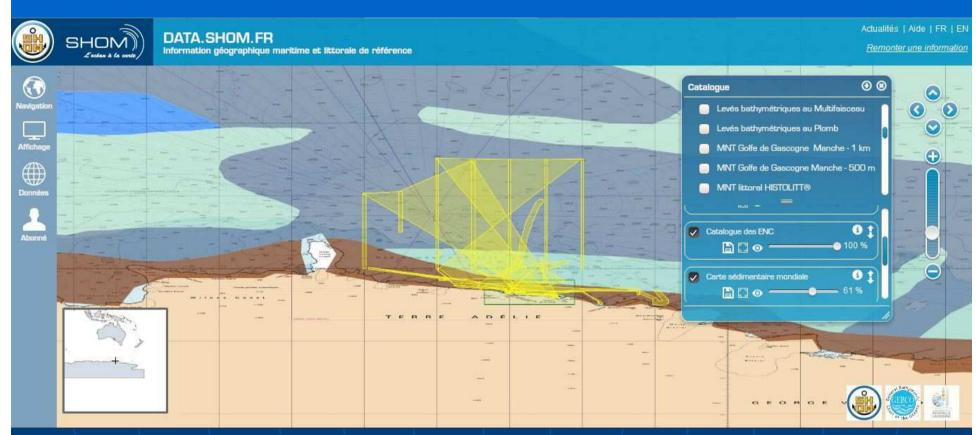
Dumont D'Urville Tide Gauge Station

Installed in 1997
Part of ROSAME network
Operated by LEGOS





SHOM's Maritime webportal: data.shom.fr



Maritime & coastal geographic information portal, INSPIRE compliant.

→ 2 additional services:

infonaut.data.shom.fr, cartodyn.data.shom.fr.

→ More information:

http://www.shom.fr/les-services-en-ligne/portail-datashomfr/

Thank you Muchas gracias