# 19<sup>th</sup> Meeting of the Meso America – Caribbean Sea Hydrographic Commission

# National Report by France



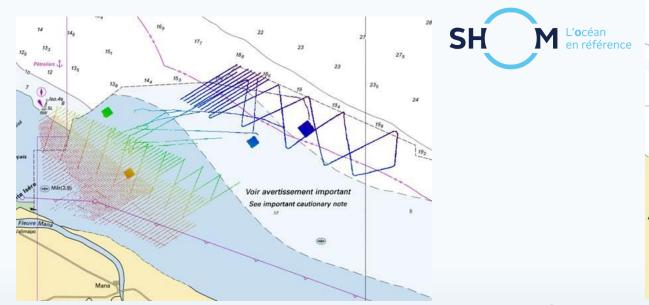
International Hydrographic Organization Organisation Hydrographique Internationale



#### • New surveys

### New surveys along the coast of French Guyana:

BH2 Borda September-October 2018



Approach to the mouth of Mana river

A definition of the second definition of the s

Approaches to Approuague and Oyapock rivers

MACHO

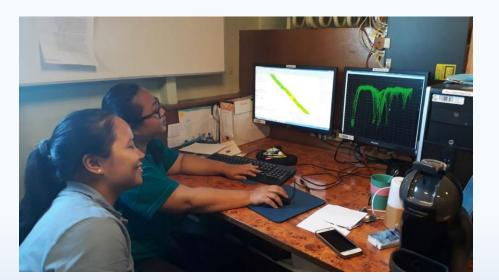


#### • New surveys

New surveys along the coast of French Guyana:

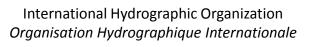
BH2 Borda September-October 2018

Opportunity for on-board training for 2 MAS hydrographers



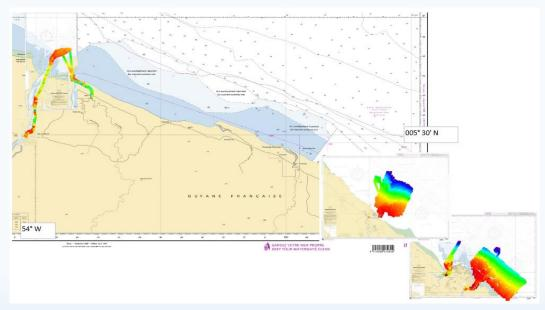
- Shallow water survey on-board one of the hydrographic launches (MBES, SBES, SVP)
- MBES processing on-board BH2 Borda



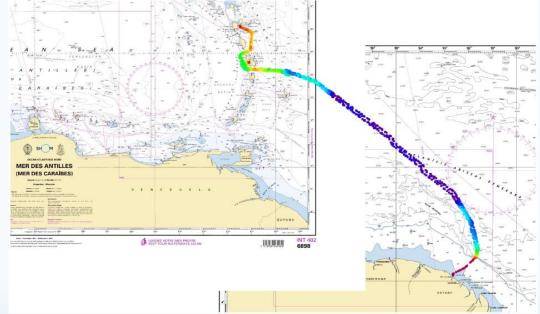


#### • New surveys

# Several third parties surveys on French waters received in 2018 (French Guyana, Martinique and Guadeloupe)



French Guyana's EEZ – DM Guyane



French Guyana & Antilla - RV Ridley Thomas

MACHC



### New equipment's

Mid-life upgrade of BHO Beautemps-Beaupré has been conducted

### • New charts

Since last conference:

○ **4 new ENC cells :** FR57472E, FR57102A, FR57102C & FR57102D

○ 3 new INT charts : INT4070 (FR7625), INT4184 (FR7631) & INT4182 (FR7630)

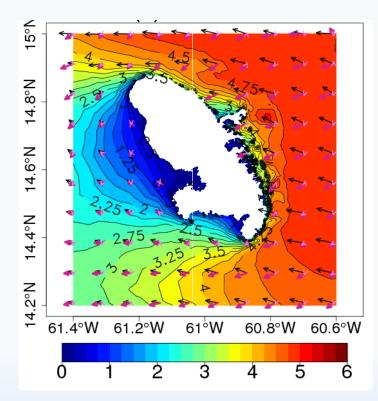
○ 4 new editions of national charts : 6892, 7101, 7102 & 7377



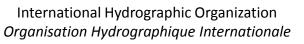
- Storm surges and waves modeling capacities
  - Production of a first range of multi-scale bathymetric digital terrain models, crucial to improve coastal hydrodynamics modelling,
  - Fully operational implementation of a regional storm surge forecast model and coastal wave models over French Antilles and French Guyana.

Example of coastal wave forecast around Martinique island









# Survey plan 2019-2020 in the MACHC region

### • 2019

Combined topo-bathymetric lidar survey of the French Collectivities of Saint-Martin and Saint-Barthélemy scheduled in February 2019

#### • 2020


Pursue of survey works (MBES) in coastal waters of Saint-Martin and Saint-Barthélemy in 2020

Long term recovery effort following Irma hurricane





Since December 3<sup>rd</sup> 2017, easier access to Shom core data: bathymetric data, wrecks, cables, bottom types, maritime limits, and toponyms databases



### Distributed under Creative Commons « CC-BY-SA 4.0 » licence





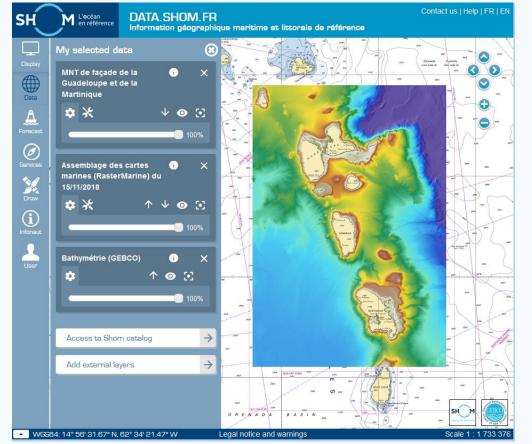
Shom's maritime and coastal geographic information portal <u>data.shom.fr</u> regularly updated and improved:

- Improved / new tools: improved cartographic tools, new timeline function
- Improved / new content: oceanographic data, administrative limits, new bathymetric DTMs

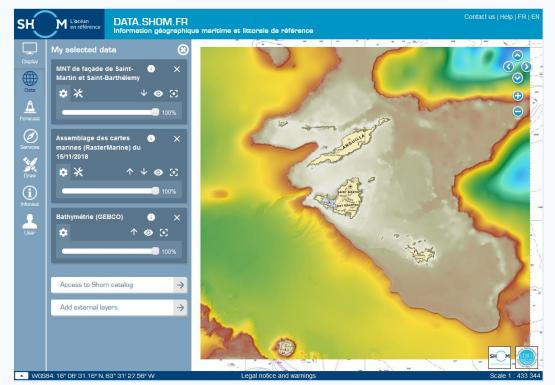




### Shom's portals Data.shom.fr Diffusion.shom.fr



100m global bathymetric DTM of Martinique and Guadeloupe islands

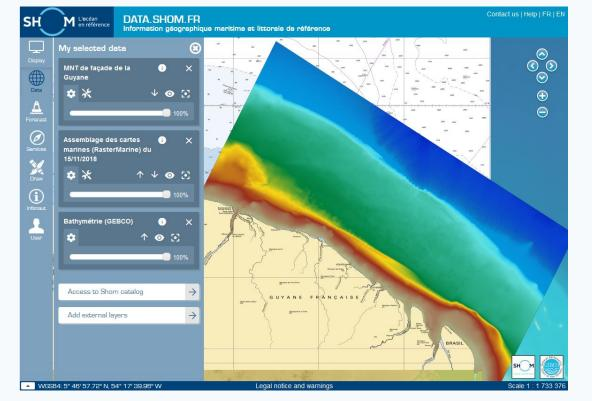


100m global bathymetric DTM of Saint-Martin and Saint-Barthélemy



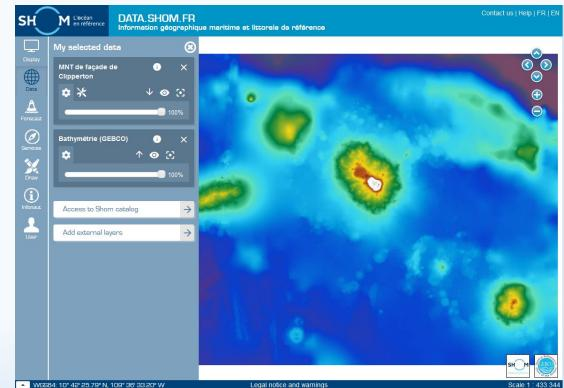






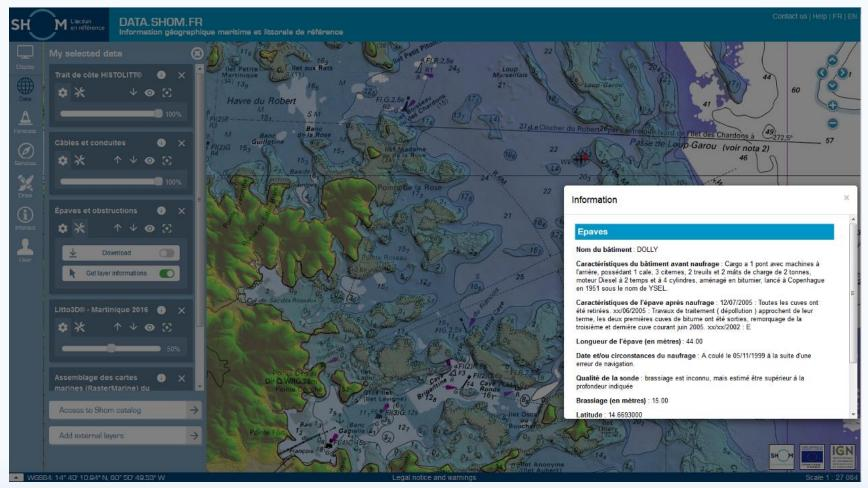
#### 100m global bathymetric DTM of French Guyana

#### 100m global bathymetric DTM of Clipperton Island







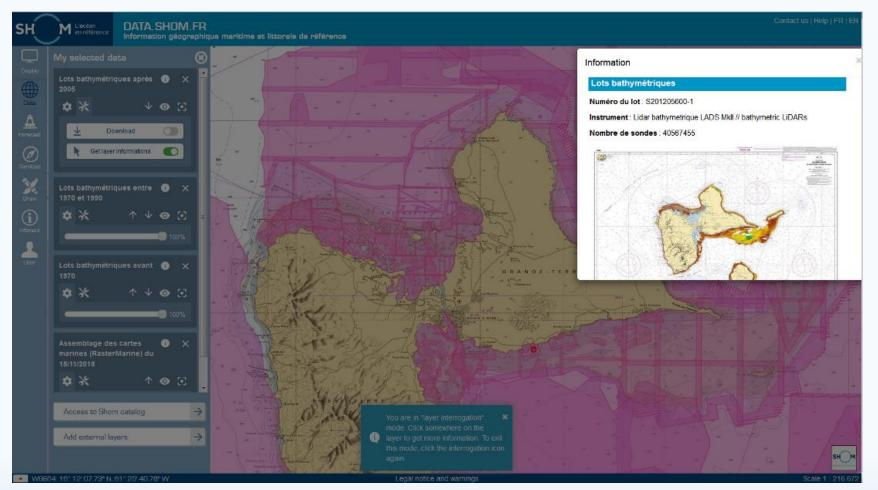


#### Nautical charts (RasterMarine), coastline, topo-bathy lidar, wrecks



### Shom's portals Data.shom.fr Diffusion.shom.fr





### Shom's portals Data.shom.fr Diffusion.shom.fr

#### Bathymetric data



International Hydrographic Organization Organisation Hydrographique Internationale



French maritime limits portal consultation and diffusion of the official information on the maritime delimitations of France



### https://limitesmaritimes.gouv.fr/





# ANY QUESTIONS ?



#### dmi-rex-d@shom.fr

Adresse postale 13 rue du Chatellier CS 92803 29228 Brest CEDEX 2

> Internet www.shom.fr data.shom.fr diffusion.shom.fr

Renseignements Tel. +33 (0) 2 56 312 312



International Hydrographic Organization Organisation Hydrographique Internationale

