



# Capacity Building in the Region

Derrick R. Peyton IIC Technologies

1<sup>st</sup> Extraordinary ROPME Sea Area Hydrographic Commission Meeting February 9-11, 2014

#### **Overview**



- Capacity Building: What it means
- Issues & Challenges + Trends
- IIC Technologies: Hydrographic Data Value Chain
- IIC Academy: Capacity Building
  - Nautical Cartography
  - Multibeam Surveying
  - Surveying & Mapping
- Individual Hydrographic Certification
- Take Home Message



## **Capacity Building: What it Means**

#### **Capacity Building: What it Means**



The IHO has an active program to create capacities, which helps countries to develop and improve their hydrographic capabilities. The capacity-building projects are carried out, very often, in cooperation with other international organizations and the growing involvement of the industry.

Capacity Building is defined as the process by which the Organization assesses and assists in sustainable development and improvement of the States, to meet the objectives of the IHO and the Hydrography, Cartography and Maritime Safety obligations and recommendations described in UNCLOS, SOLAS V and other international instruments.



## **Issues & Challenges + Trends**

#### **Issues & Challenges: Organizational**



- Multidisciplinary learning
- Producing while Learning; Earning while Learning
- Continuous Improvement
- Evaluate Training Effectiveness
- Retention of staff and knowledge
- Minimize cost; Academic Bubble
- Certification: Investment

#### Issues & Challenges: Student's View



- Professional, progressive instruction, modern equipment
- Engaging instruction: hands-on, practical
- Marketable; Certification
- Flexible; Multi-media: video, on-line, remote learning;
- Modular: learn in stages; practice in between "blended learning"
- Earning while Learning; convenience: location, hours, access
- Quality

#### **Issues & Challenges: Trends**



- Digital age: remote connectivity
- YouTube, Wikipedia
- Khan Academy: 1000's of hours, <u>www.khanacademy.org</u>
- MOOC's: Massive Open Online Courses
- Udemy Free Courses:
  - o "our goal is to disrupt and democratize education by enabling anyone to learn from the world's experts"
- ITunesU free courses: play audio/video lectures, read
- Standford, UC Berkley, MIT, Duke, Harvard, UCLA, Yale,
   Carnegie Mellon: 100,000s of students registered for free

#### **Hydrographic Agencies: Trends**



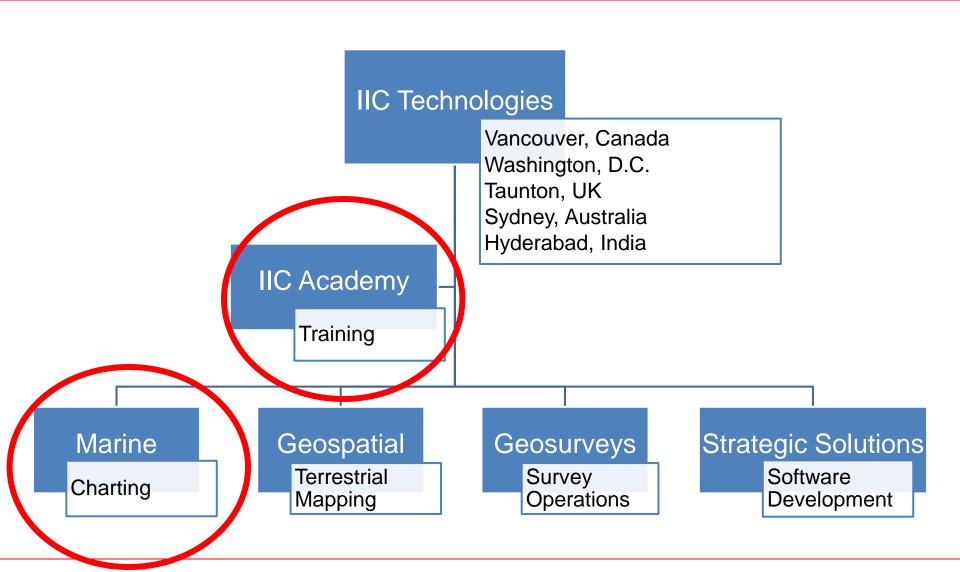
- Strong push for standardization in training: e.g. Australia HO ENC program
- Embedded instruction, longer term: e.g. LINZ paper chart compilation
- Intensive instruction on expensive platforms: e.g. Multi-beam echosounder training in India; USM paper chart and ENC training
- HOs are keen to invest in capability: e.g. Oman S-8 training
- Regional investment: e.g. Korea's East Asia initiative for establishing an
   S-8 program
- IHO has a very strong capacity building mandate: end desire is highly functioning national HOs around the world



# IIC Technologies Hydrographic Data Value Chain

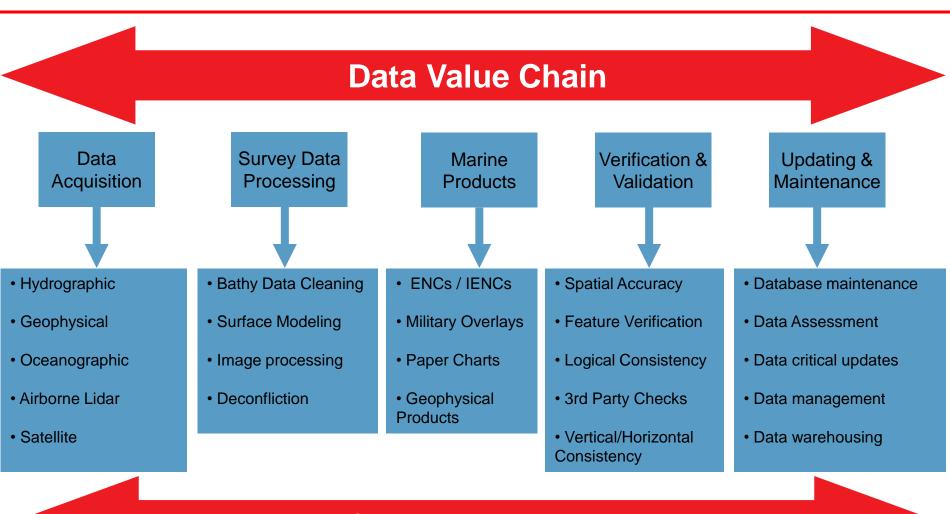
#### **IIC Technologies: Overview**





#### **Hydrographic Data Value Chain**





#### **Capacity Building**







Headquartered at Visakhapatnam, the Academy seeks to be an international center of excellence offering customized programs on nautical cartography, terrestrial and marine surveys, GIS, photogrammetry and LiDAR.

#### **Overview**



Foundation: "learning by doing and reflection"

**Industry Ready**: practice component is executed in the production floor using realistic case studies. Employable and productive

**Scalability & Modular**: The development of course content is highly modular. This enables customization of courses to meet the specific requirements of the end-users.

**Flexible**: The delivery of programs are highly flexible, delivered anytime, anywhere.

**Results**: Employable and productive.

**Recognized Programs**: The Academy has made positive impact on capacity building in geospatial related areas, which has been recognized by international bodies.

#### **Quality & Performance Measurements**



# Feedback Survey from Reporting Managers to Assess the Efficacy of Training on the Foundations & Practice Of Photogrammetry

Name of the Employee

Report period		Dec 2012 to Mar 2013				
#	Performance Attribute	Poor	Fair	Average	Good	V Good
<u>Technical</u>						
1	Understands 3D planimetric and DTM compilation techniques	[ ]	[ ]	[ ]	[]	[]
2	Competence in extraction and compilation of planimetric and DTM features	[]	[ ]	[]	[]	[]
3	Can work SSK – IFSC, ISSD, ISDC and micro-station	[ ]	[]	[ ]	[]	[]
4	Can perform 3D compilation as per project specs	[ ]	[]	[ ]	[]	[ ]
5	Adheres to standard processes and norms during compilation	[ ]	[]	[ ]	[ ]	[ ]
Behavioural						
6	Understands instructions and seeks appropriate clarifications	[ ]	[]	[ ]	[]	[]
7	Accepts feedback willingly with positive spirit to improve	[ ]	[]	[]	[]	[ ]
8	Plans work and meets all deadlines	[ ]	[]	[ ]	[ ]	[]
9	Takes ownership of all assigned tasks	[ ]	[]	[ ]	[ ]	[ ]
10	Cooperates with other team members and reporting managers	[ ]	[ ]	[ ]	[ ]	[]

Please suggest at least one area on where training needs improvement:



#### 2011 – 2013 Progress Report

Trained over 1200 participants, in areas related to marine and land survey, nautical cartography, GIS, photogrammetry, and LiDAR, both in India and abroad.



#### **IHO Cat B S8 (Nautical Cartography)**



#### Full IHO Cat B S8 (Nautical Cartography)

20:128

FIG - IHO - ICA International Board on Standards of Competence for Hydrographic Surveyors and Nautical Cartographers







CERTIFICATE OF RECOGNITION

The FIS-180 - ICA International Board on Standards of Competence for Bydrographic Surveyors and Mautical Cartographers, having reviewed the coarse programme "Marine Geospatial Information" submitted by the IIC TECHNOLOGIES ACADEMY (INDIA) against the "Standards of Competence for Mautical Cartographers" \$ 8 (316 edition), and being satisfied that it musts the requirements prescribed for a category B course, hereby awards this certificate of recognition for a period of 6 years.

Signed at Monaco

Prof. Dr. Lysanbros Tsoules Chairman of the Board

This day the lot of July 2012



Figure 2. The modular design of IIC's S8 nautical cartography course.

Planned for 2014 - IHO Cat B S8 (Nautical Cartography) (Portable).... (recognition pending)

#### **S8 Cat B MGI course - India**





#### **IHO Cat B S8 - Oman**



The course was conducted between 06 May and 08 Nov 2013. Seven participants from the Royal Navy Oman attended the course. Six participants have already received their end-of-the-course completion certificate, and the seventh officer who had discontinued the course being on the family-way has rejoined and continuing. She is expected to complete the course on 17 Mar 2014.







#### **Training & Modular Courses Abroad**

#### **Nautical Cartography course - KSA**



Ten participants from the GCS attended the course. The faculty and course content support was provided by the Academy to facilitate GCS complete their first S8 Cat B course on Nautical Cartography.







## On site training



Secondments of skilled staff to provide onsite, on the job training and mentoring

Customised training drawn from the full range of course content within the S5 and S8 syllabi.

Brazil, DHN

2 Data Production Cartographers 3 Months

LINZ, New Zealand 1 Data Production Cartographer

6 Hydrography, 10 Cartography GCS, Saudi Arabia

KIOST, Korea Establish Cat B S8 Program

S8 MI & M3 (AHO Australia)

2 year

9 Months

1+ Years





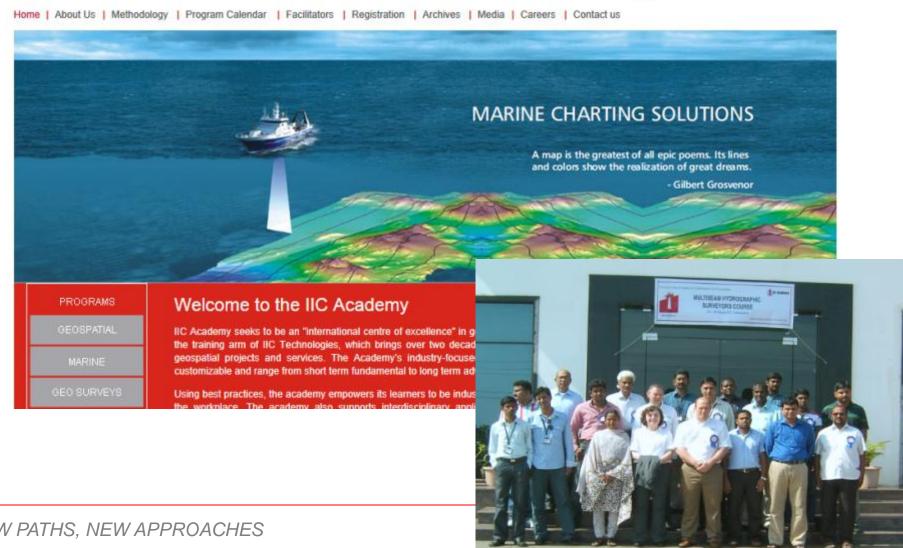
#### **Hydrographic Operations**

#### **Annual Multibeam Training Course**

(February 2012, 2013, 2014... 2015)







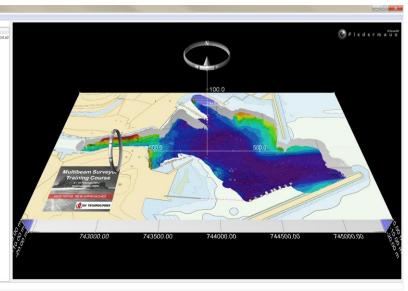
NEW PATHS, NEW APPROACHES

# Annual Multibeam Training Course (February 2012, 2013, 2014... 2015...)













#### Multibeam processing - Nigeria



A two week course on multibeam processing and analysis was conducted for the Geo-Lab Technical Services, Harcourt, Nigeria. Twelve participants attended the course.



## Cat B S5 Capacity Building: Saudi Arabia











#### **Capacity Building: India IWAI**



# Inland Waterways, Navigation Software training Kolkata, India



#### **Courseware Developed**



- Hydrographic survey S5 Cat 'B';
- Marine Geospatial Information S8 Cat 'B' (modules 1 to 3);
- Cartographers Training Program on ENC Production;
- Basic of Charts, ENC Production and Navigation Displays
- Foundations and practice of LiDAR;
- Foundations and practice of Photogrammetry;
- Foundations and practice of GIS;
- GIS and AutoCAD customized course for Dhharay Technology;



#### Recent papers presented / published



Recruiting and Training for the Future -Marine Geospatial Information Learning

Shekhar MURTHY, India IIC Technologies Academy

Duncan WARDLE, UK IIC Technologies Group

Derrick PEYTON, Canada IIC Technologies Group

Topic L: The hydrographic profession

#### INTRODUCTION

Amongst its wide range of geospatial services, IIC has been producing ENCs and Charts on behalf hydrographic offices for more than a decade. During this time we have trained several hundred

**HYDRO 2012** 

# Approaches to Hydrographic Training and Capacity Building

Technology and Blended Learning for Flexible, Modular Training

The Challenge: To provide a stimulating educational framework that blends relevant theory with practical exercises without removing individuals from their work environment for too long a period and optimising investment in complex and expensive equipment that may only be used a few weeks per year. The IHO FIG/IHO/ICA International Board for Standards of Competence (IBSC) has recognised the need for the competency standards to continue to evolve to meet these contemporary and future requirements. This paper presents an approach taken to modernise the training and capacity building aspects of these challenges.

**Hydro International Jul-Aug 2013** 

## Pedagogical Foundations for Effective Competency Building in the Hydrographic and Cartographic Sectors

Sub-Theme: Mapping for Sustained Development

**INCA 2012** 

Shekhar Murthy

President IIC Academy Visakhapatnam, India shekhar.murthy@iictechnologies.com Ronald Furness

Adviser, IIC Technologies Inc., Sydney, Australia ronald.furness@iictechnologies.com Duncan Wardle

Course Director (MGI), IIC Academy., Taunton, United Kingdom duncan.wardle@iictechnologies.com



## **Surveying & Mapping Programs**

#### **National Survey Authority - Oman**



Overall fifty participants from the NSA, Oman attended different courses on:

- (a) Photogrammetry
- (b) Field Surveying
- (c) GIS
- (c) QA-QC

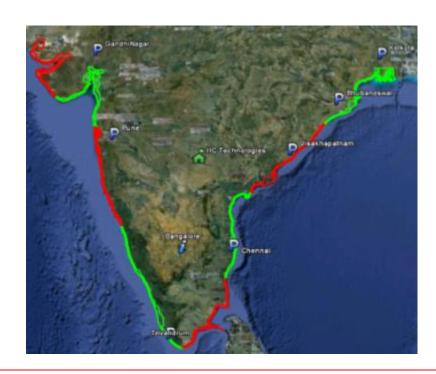


#### **Survey of India - processes**



The SICOM-II project also involves training of the Survey of India employees in use of the software, systems and processes developed by IIC. Three batches of 20 participants each were trained over the next 3-4 months





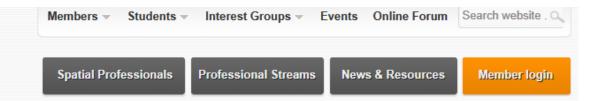


#### **Hydrographic Certification**

#### **Australia**







## List of Certified Hydrographic Surveyors

Home / List of Certified Hydrographic Surveyors

#### Australasian Hydrographic Surveyors Certification Panel (AHSCP)

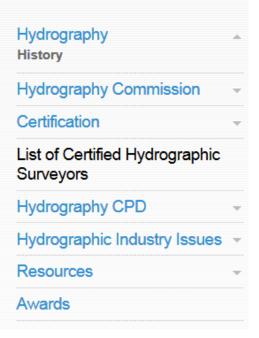
Download the list of Current Certified Professionals in Hydrographic Surveying (15 November 2013, PDF)

The following hydrographic surveyors were certified during September 2013:

- · Mr Timothy Conner (CPHS1)
- · Mr Colin Davidson (CHPS2)
- · Mr Eric Fremouw (CPHS2)
- · Mr Josyula Chandrasekhar (CPHS2)

#### **Scheduled Certification Meetings and Future Applicants**

Future certification meeting dates and the names of applicants to be assessed will be posted on the <u>AHSCP</u> <u>page</u>. Should an individual or organisation wish to provide comment on an applicant, this is to be provided to the <u>AHSCP</u> Secretary at least two weeks prior to the scheduled meeting. Comment can be made using the Referees







Recommendations to the

ACLS Offshore Issues Committee

on a process for

# CERTIFICATION OF HYDROGRAPHERS IN CANADA

#### Canada

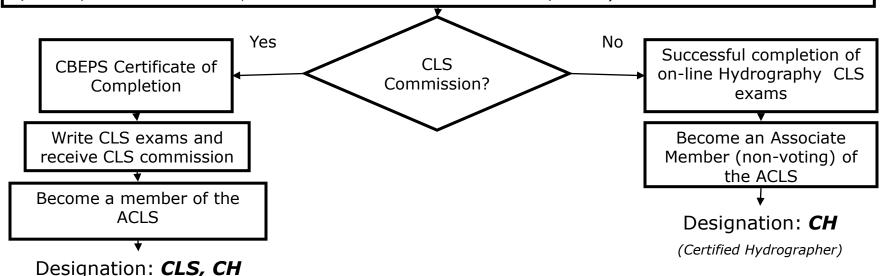


Have five (5) years varied experience related to hydrographic surveying <u>Exemption</u>: 3 years credit provided with proof of successful completion of relevant IHO/FIG/ICA Cat A or CAT B accredited training\*.

Submit a Hydrographic Field Survey (Training) Report based on a minimum of four weeks supervised field training. <u>Exemption</u>: not required with proof of successful completion of relevant IHO/FIG/ICA Cat A or CAT B accredited training.

#### Obtain Basic Marine Qualifications:

- 1) Transport Canada (TC), Marine Emergency Duties: MED A1 and or MED A3
- 2) TC Small Vessel Operator Proficiency (SVOP)
- 3) Industry Canada- Restricted Operator's Certificate-Marine Communications (ROC-MC)



\* Compliant with IHO S-5, S-8 Guidelines for Individual Recognition

NEW PATHS, NEW APPROACHES

(CLS & Certified Hydrographer)

#### **Take Home Message**



Capacity Building involve more than training. It should be a **strategy** that involves a long time vision towards the enhanced production, modernization, and development of human resources leading to overall organizational objectives.

#### Capacity Building is;

- training of hydrographers and cartographers
- enhanced capacity of data collection and production
- embedded assistance and training
- modular, flexible, blended

There are various forms of capacity building frameworks available within the ROPME region



#### **Thank You**

www.iictechnologies.com