

UK National Report

United Kingdom Hydrographic Office

7th ROPME Sea Area Hydrographic Commission Muscat, Oman 20-22 February 2017





Building on Achievements UK activity since previous RSAHC

- Chart production
- ENC Production
- Publications
- Hydrographic Activity



Chart Production

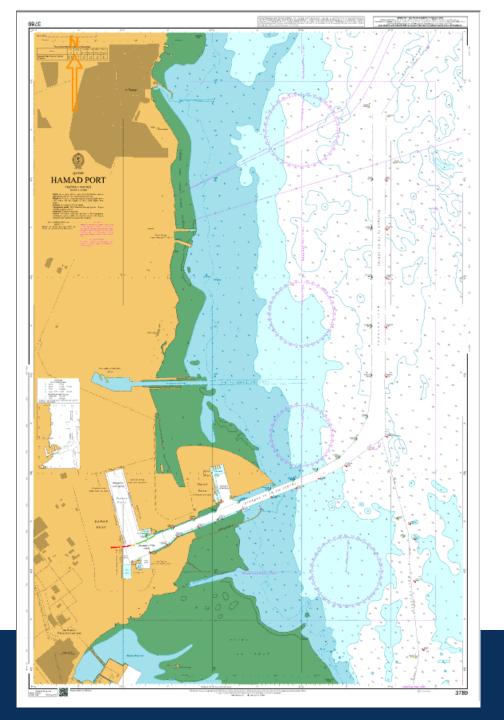
United Kingdom Hydrographic Office

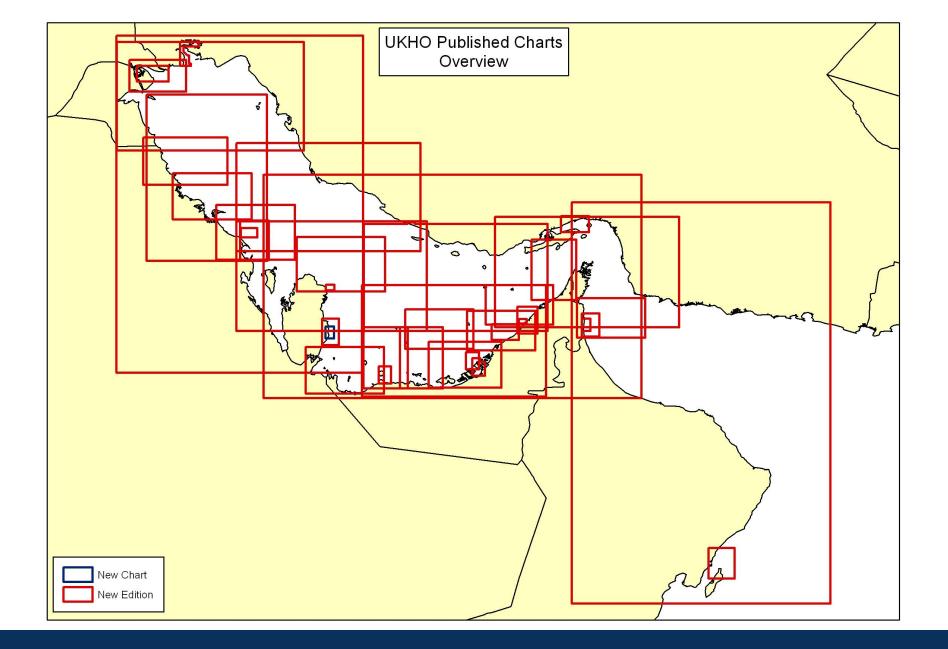
Within the RSAHC region, the UK has produced a total of 55 new chart editions and 1 new chart since the last meeting which was held in February 2015.

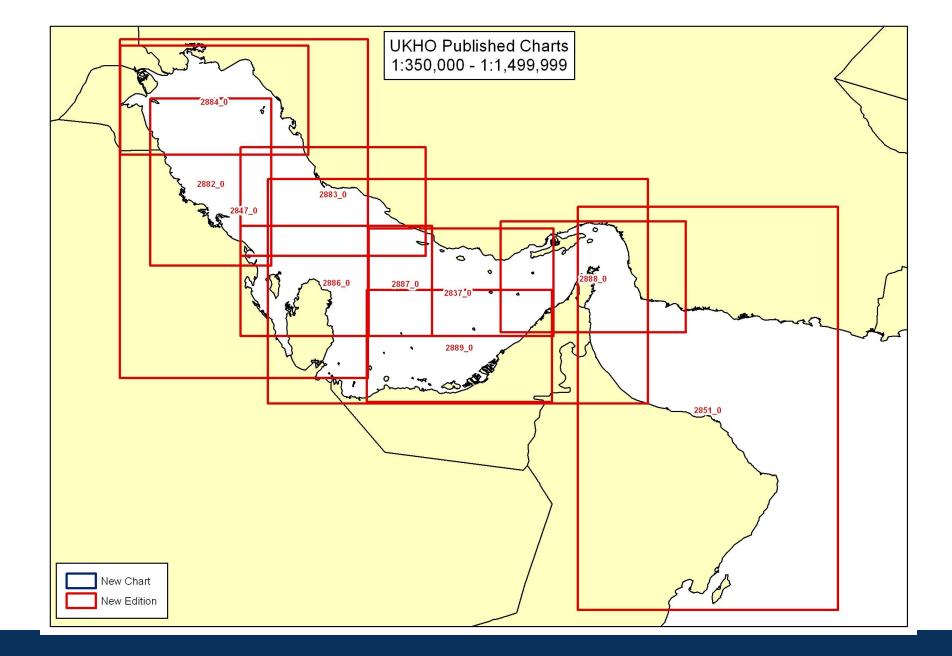


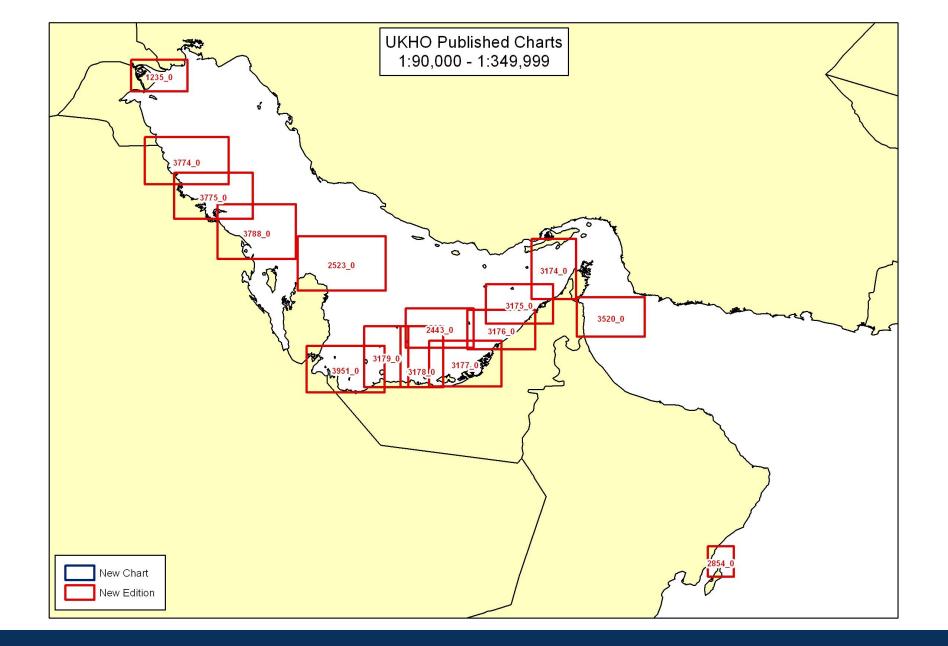


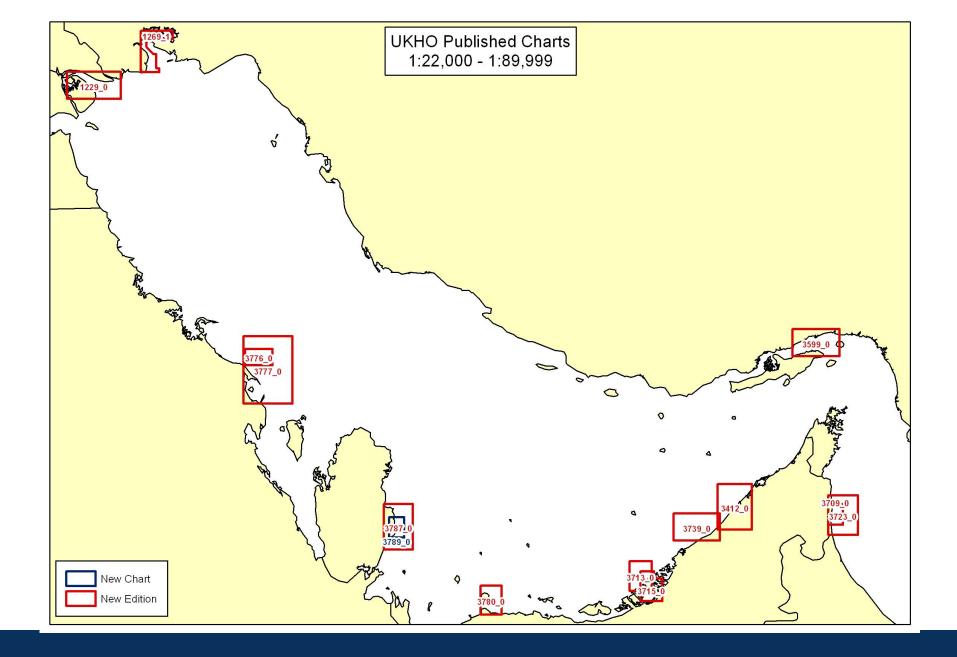
New chart - Hamad Port, Qatar

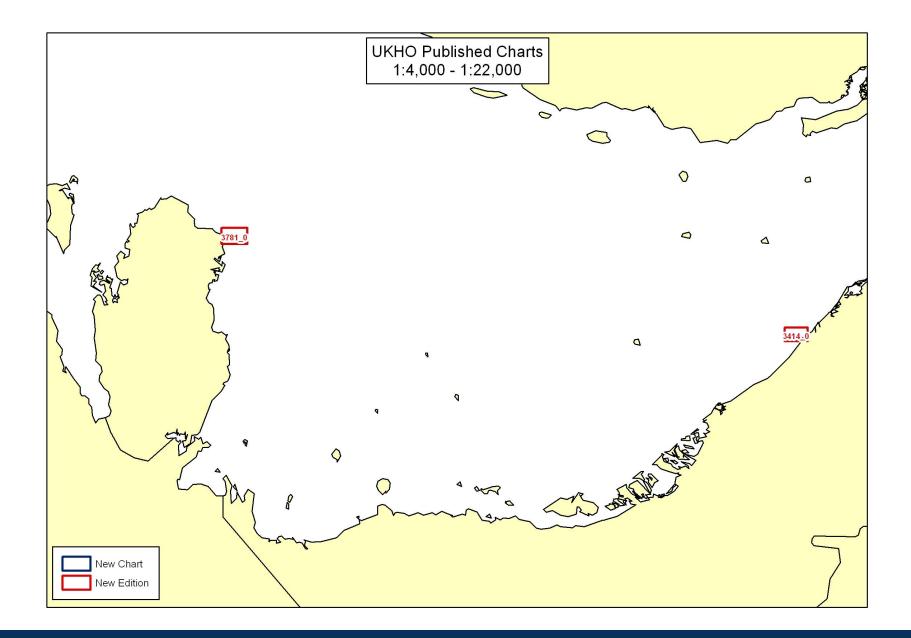












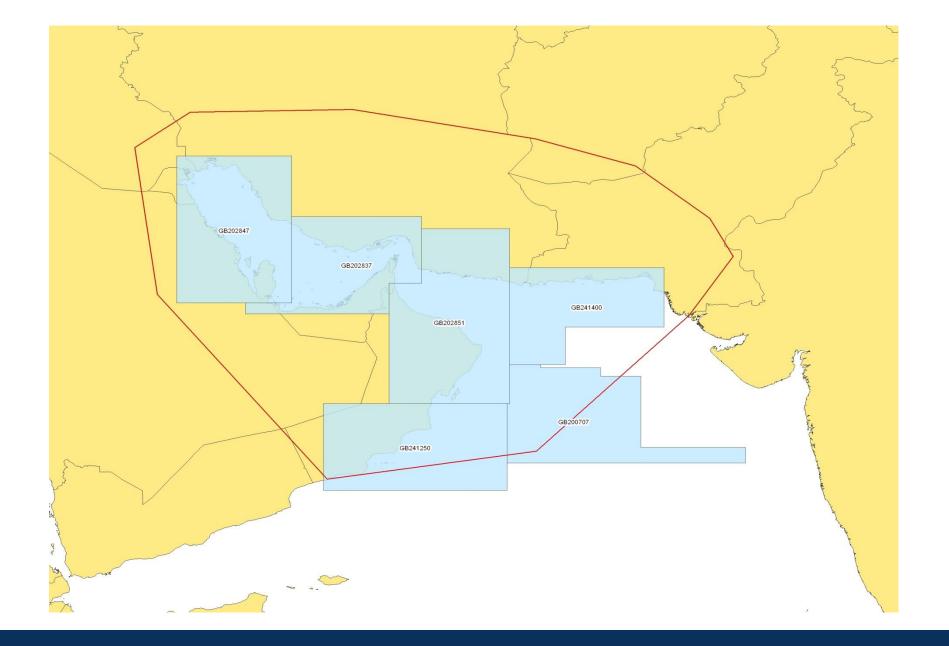
ENC Production

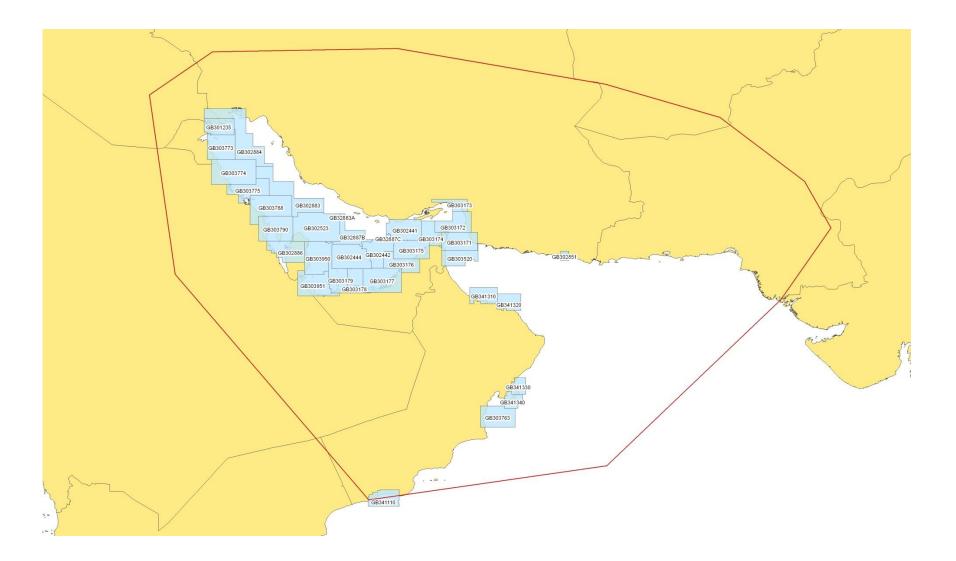


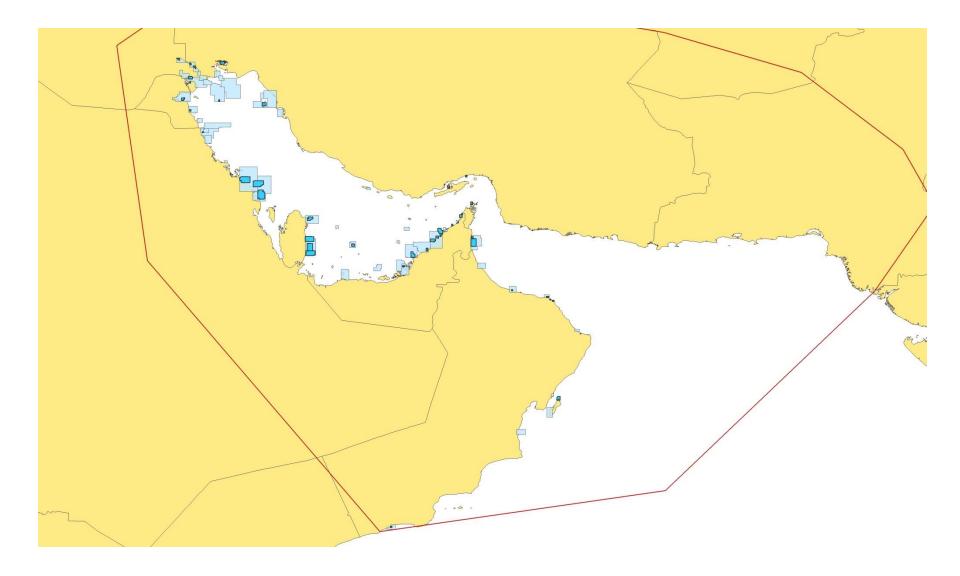
United Kingdom Hydrographic Office

Within the RSAHC region, the UKHO has released a total of 134 cells.

| RSAHC Region Released Cells | |
|-----------------------------|--------------|
| | Number of GB |
| ENC Usage Band | ENCs |
| General (2) | 6 |
| Coastal (3) | 35 |
| Approach (4) | 51 |
| Harbour (5) | 41 |
| Berthing (6) | 1 |
| Total number of released | |
| ENCs | 134 |









Publications

United Kingdom Hydrographic Office

Sailing Directions

The current status of Admiralty Sailing Directions in the RSAHC region is as follows:

- NP38 West Coast of India Pilot (last published June 2016)
- NP63 Persian Gulf Pilot (last published February 2015)
- NP64 May 2015 (last published May 2015)

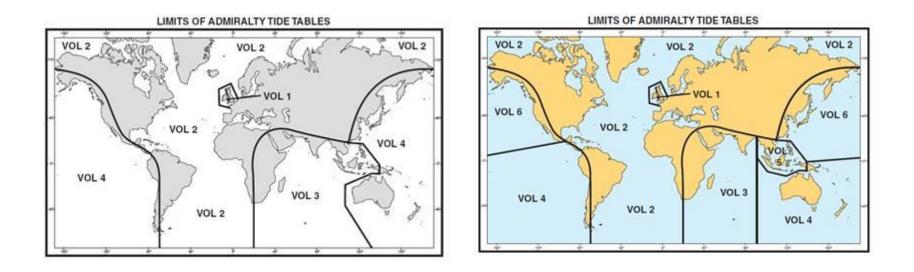


List of Lights

NP77, LL Volume D is updated annually. The current version is 2016/17

Tides

NP203-17, Admiralty Tide Tables Volume 3





Support to Capacity Building

United Kingdom Hydrographic Office

- UKHO provides the coordination of RSAHC Capacity Building (CB) activity through the CB Coordinator and has recently developed a new 3 year CB Plan for 2018-2020
- UKHO provided the instructors for the MBES Processing Workshop in Abu Dhabi in June 2015 and the instructors for the ENC QA Workshop in Bangkok, Thailand earlier this month.



World Hydrography Day 2017

United Kingdom Hydrographic Office

> *"Mapping our seas and oceans – more important than ever"*





World Hydrography Day was established in 2006, under a UN resolution by the International Hydrographic Organisation (IHO). Its purpose is to give prominence to hydrography and the work of the IHO and its member states around the globe.

In order to promote World Hydrography Day 2017, the UKHO will be hosting an interactive family day at the Museum of Somerset. The local community will have the chance to learn about hydrography and why its relevant in today's environment, through a mix of maritime related activities. including the opportunity to meet expert mariners.



OFFIC OUNCE

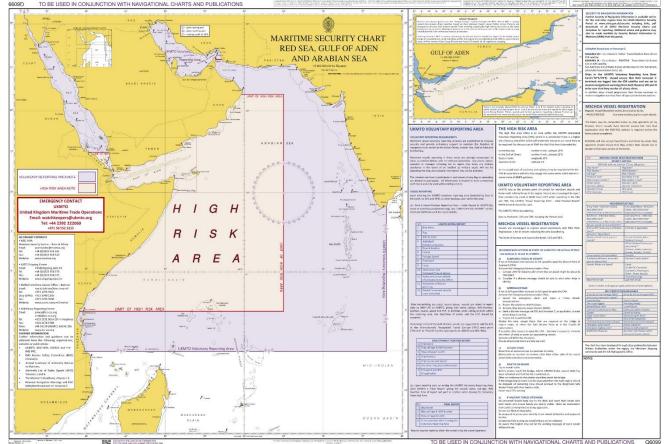
Counter Piracy Operations

United Kingdom Hydrographic Offic

Maritime Security Chart

Q6099

Red Sea, Gulf of Aden and Arabian Sea





Looking Ahead Continuing UK activity 2016-17 and beyond

United Kingdom Hydrographic Office

- Product generation and renewal for charts and publications
- Capacity Building assessments, training, coordination, technical assistance
- Hydrographic Activity





Questions