

The CARIS Ping-To-Chart Solution




Charles de Jongh – CARIS

SAIHC Meeting – Lisbon – 17th September 2013



caris


- Specializing in marine GIS Solutions
- Continuous Improvement and Innovation
- Solutions developed for the maritime community





caris

- Hydrographic Survey Processing and Visualization
- Port & Waterway Management
- Chart Production







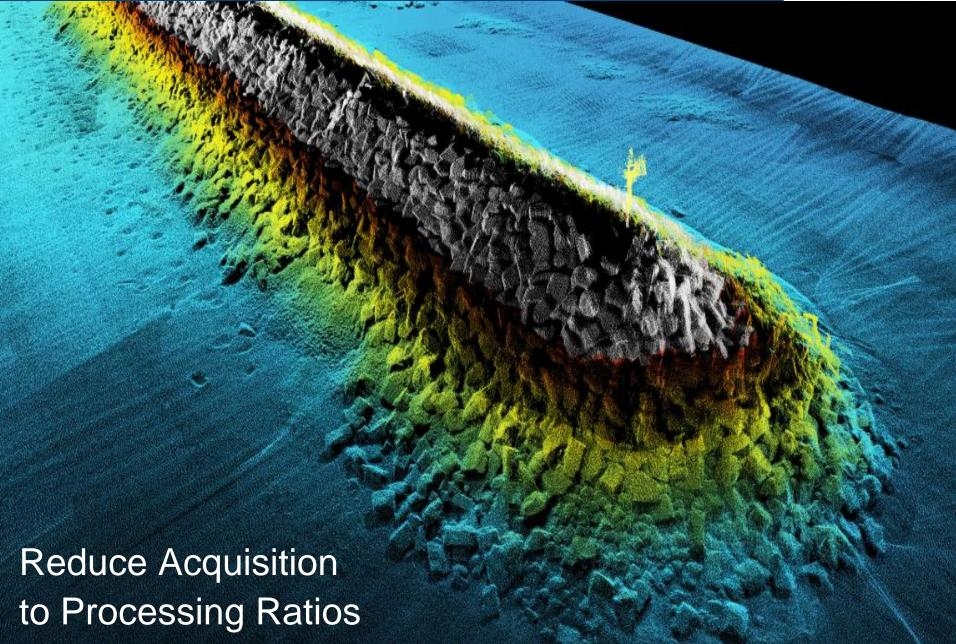


The Full Picture from Seafloor to Surface

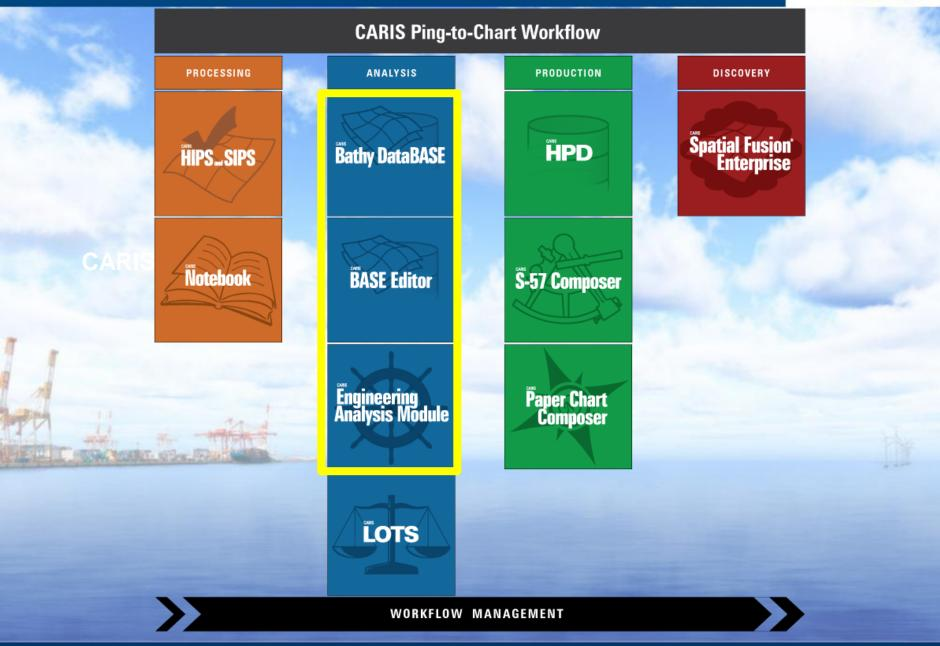
- Single & Multibeam
- Backscatter
- Side scan sonar
- LiDAR

Bathymetry with Water Column Imagery



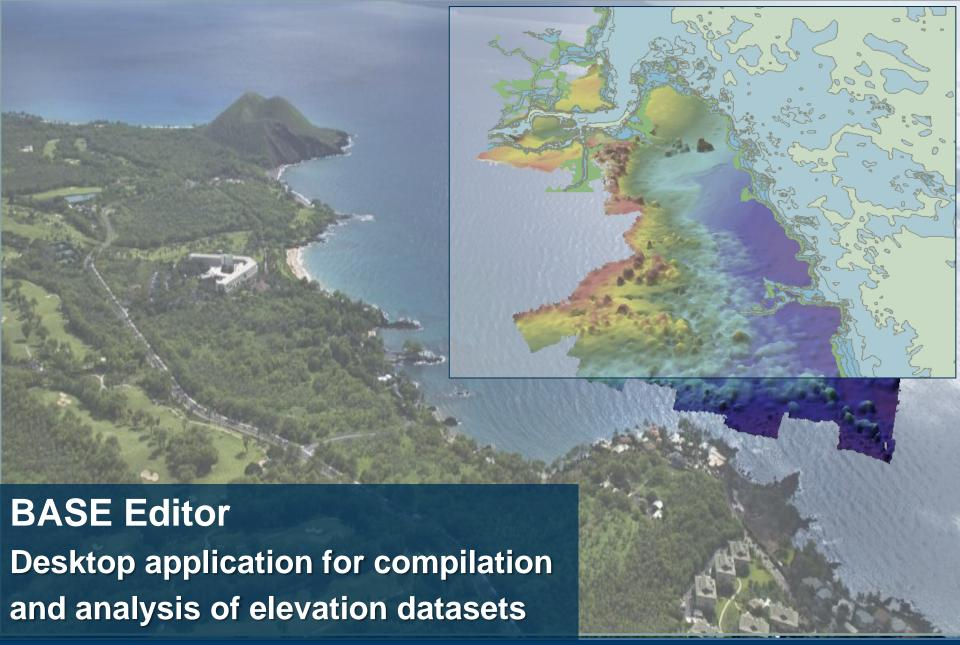







Bathy DataBASE
Efficiently manage
bathymetric information



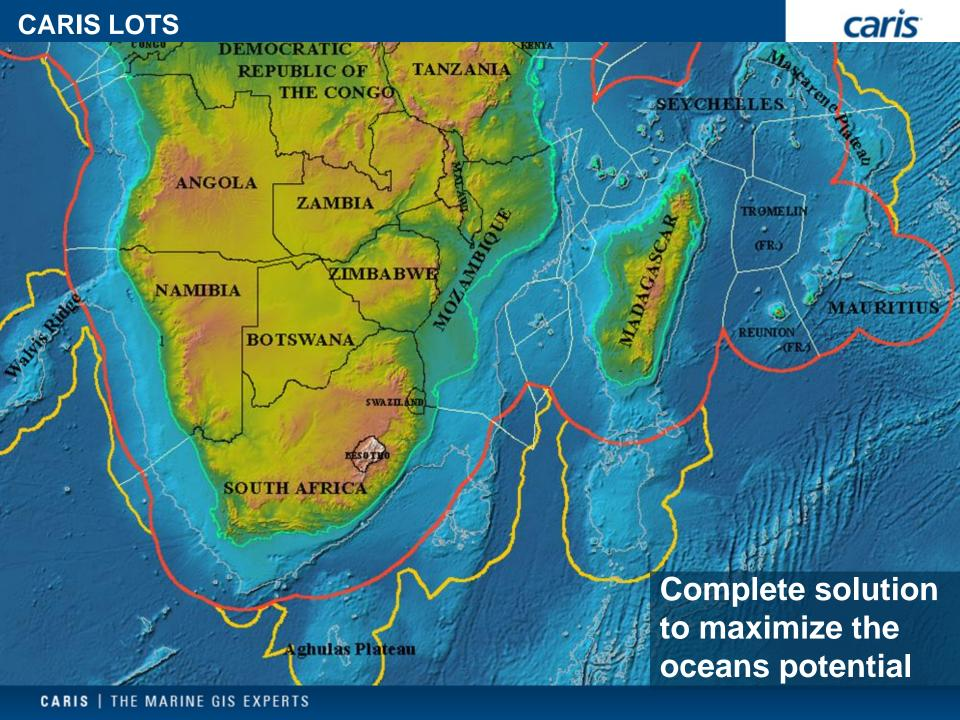










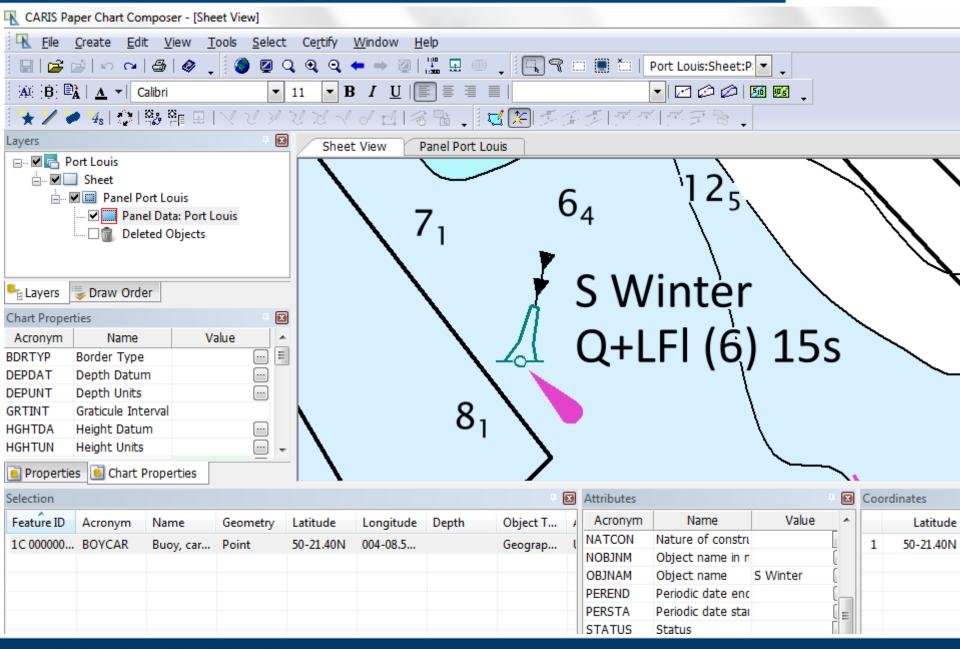






CARIS Chart Production Tools







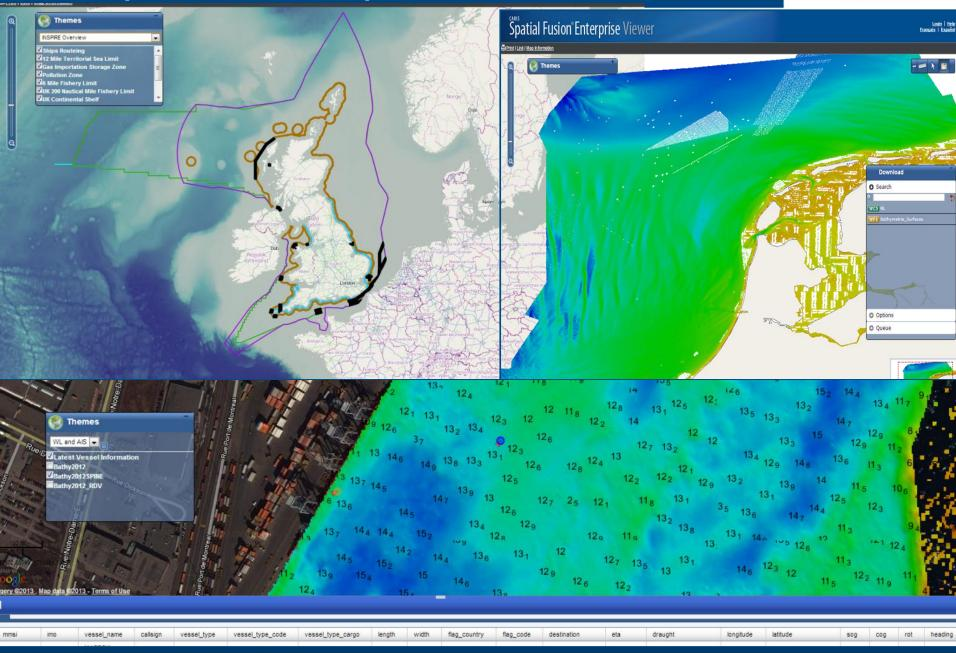
Hydrographic Production Database Eliminate Redundancy in Data Management



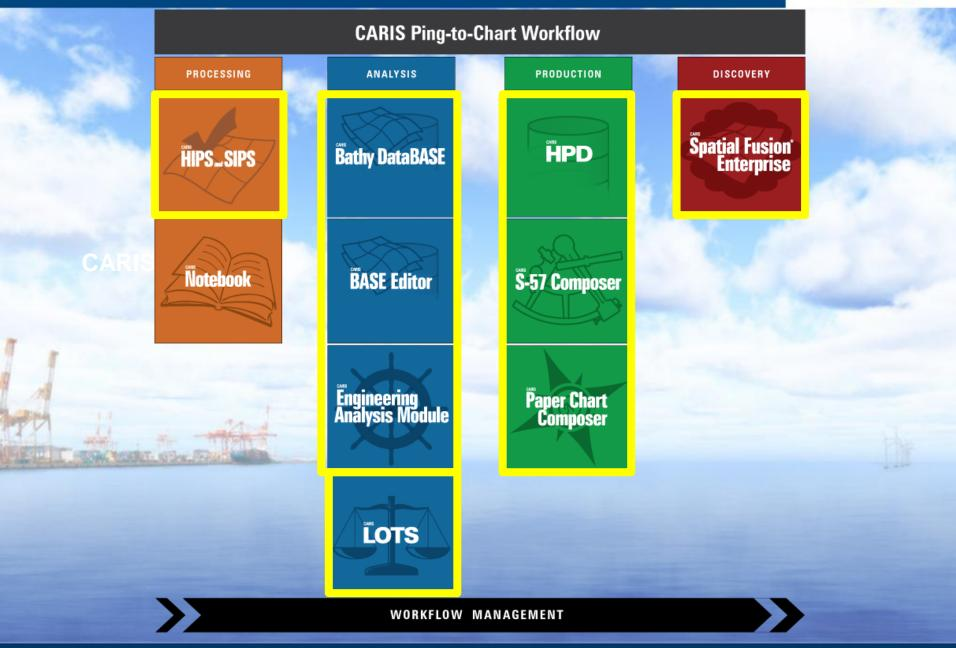


CARIS Spatial Fusion Enterprise











Free viewer for 2D and 3D geospatial data



