# UK National Report United Kingdom Hydrographic Office

10<sup>th</sup> Southern Africa and Islands Hydrographic Commission, Lisbon, 17-18 September 2013





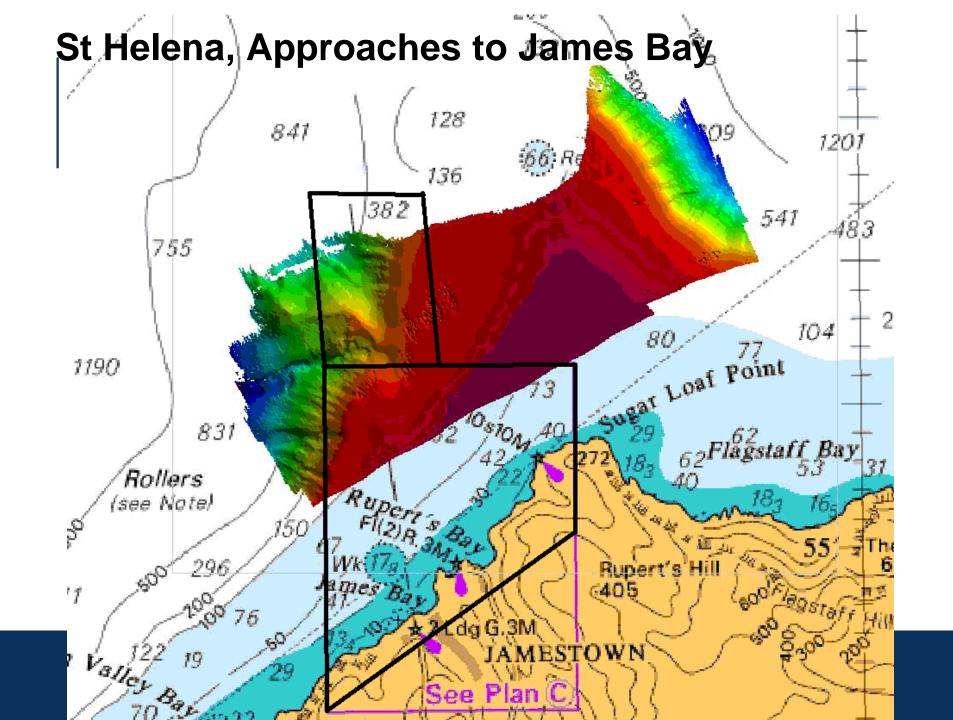
# **Building on Success UK activity 2012-13**

- Data gathering
- Chart production
- ENC Production
- Publications



### **HMS Protector**




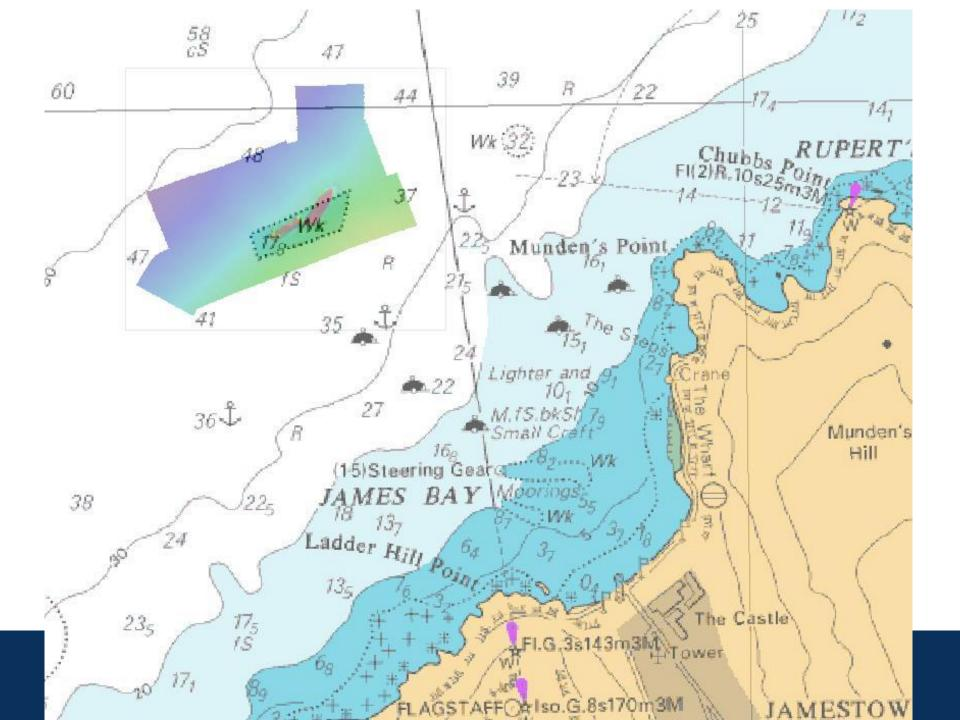





# **RFA DARKDALE**

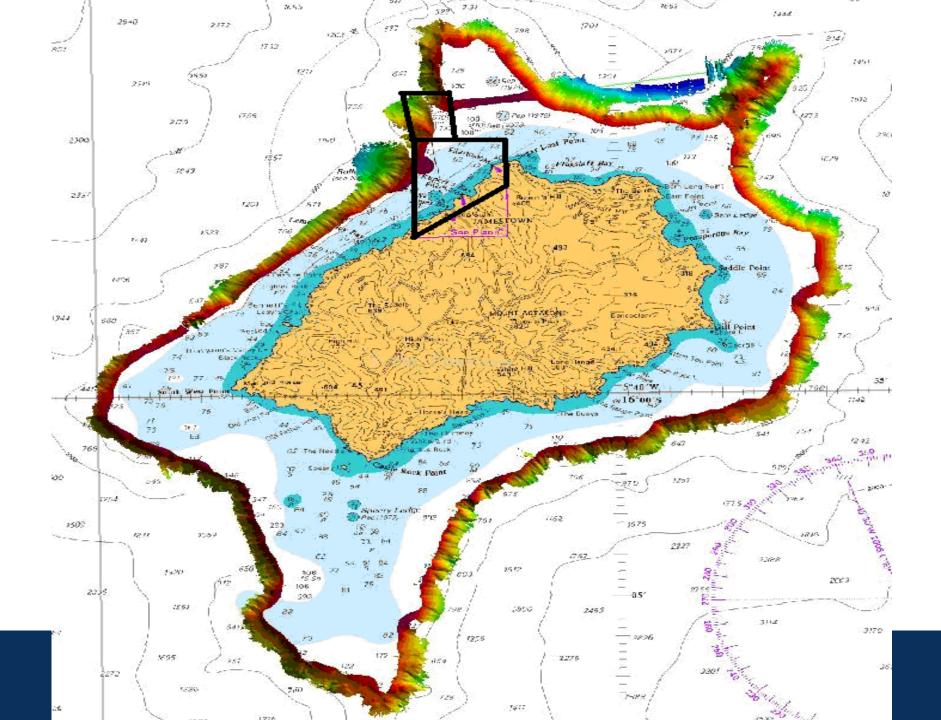
United Kingdom Hydrographic Office













#### **Chart Production**

# 13 New Edition charts, including 11 INT charts



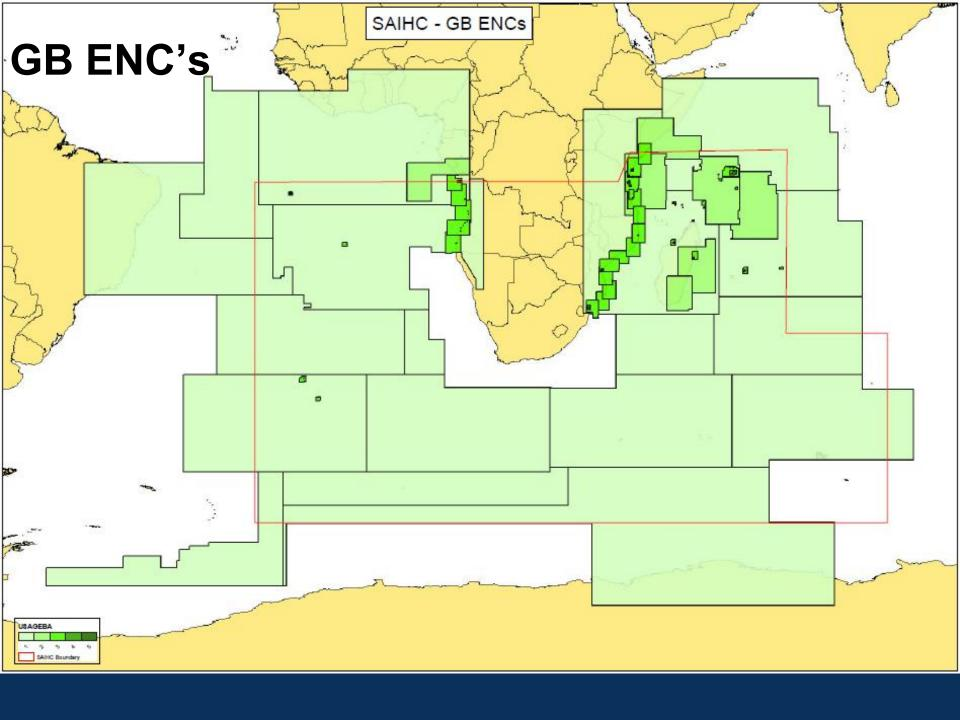
#### **ENC Production**

United Kingdom Hydrographic Office

109 GB cells currently available in SAIHC region, coverage currently comprises:

- 16 Harbour
- 33 Approach (-1)
- 33 Coastal (+1)
- 7 General
- 20 Overview (+2)







1New Edition of Sailing Directions

-NP03 Africa Pilot Vol 3

May 2013





# Looking Ahead Continuing UK activity 2013-14 and beyond

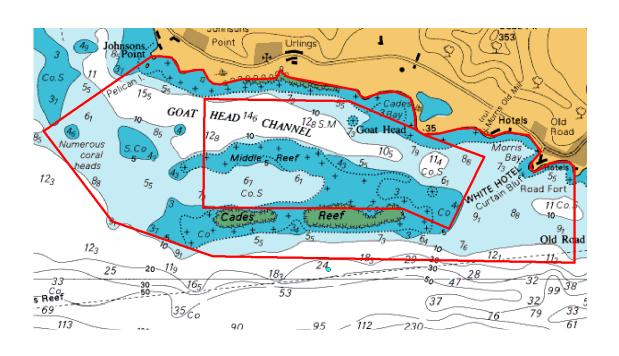
- Chart Production 4 New Editions 12 months
- Publications 2 New Editions Sailing Directions in 2013/14
- Continuing efforts to support local data gathering initiatives, and to link these into a broad programme of prioritised chart compilations and new editions.



# **Satellite Derived Bathymetry**

#### **Trial 2013**

Antigua





#### **Questions**