INTERNATIONAL HYDROGRAPHIC ORGANIZATION

INTERNATIONAL OCEANOGRAPHIC COMMISSION (of UNESCO)

UNDERSEA FEATURE NAME PROPOSAL

Ocean or Sea: <u>East Sea</u>		Name Proposed: <u>Hupo Bank</u>	
Coordinates:	A – of midpoint or sum	mit: Lat. <u>36° 40′N</u> Lor	ng. <u>129° 45′E</u>
	25 kilometres in E direction from Hupo Hang ('Hang' means harbor)		
	B – extremities (if linear	feature):	
	Lat. 36° 22′N Long. 129° 43′E	to	Lat. 37° 07′N Long. 129° 36′E
Description (kin	d of feature): Bank		
Identifying or c	eategorizing characterist	ics (shape, dimensions, total	relief, least depth, steepness, etc.):
Hupo Bank is a	n elongated, narrow featu	ire in a N-S direction w	ith a slope angle of about 4°
to 8°. The le	ngth is about 85 km, and	the width varies in the i	range of 2.5 to 16.5 km. The
water depth ave	rages less than 150m. T	he top of Hupo Bank, w	which is located at 36° 43′ 09°
N, 129° 43′ 55"	E, is called 'Wangdolcho	o' ('cho' means a reef)). Wangdolcho is 5.3 m deep
and represents a	hazard to surface navigat	ion.	
Associated feat	ures:		
Chart reference	e:		
Shown	with name on chart No.	. 102A (scale 1:0.75 mln), No. 138 (1:0.5 mln) and
	No. B462.	3(Bathymatric chart, 1:0	.5mln) Published by Korea
Shown	but not named on chart	No	
Not sho	own but within area cove	ered by chart No	
D 6 1 1	·		

Reason for choice of name (if a person, state how associated with the feature to be named):

The name 'Hupo' is originated from the nearest harbor called Hupo Hang, located on the east coast of Gyeongsangbuk Province in Korea. The name 'Hupo Bank' has been used in many research papers since the early 1970s.

Discovery facts:

Date: Apr. ~ Nov. 1996 by (ship): Haeyang 2000

By means of (equipment): Multi-Beam Echosounder (SeaBeam 2100)

Navigation used: <u>DGPS (Trimble DGPS 4000DS)</u>

Estimated positional accuracy in nautical miles: ± 0.0027 miles

Description of survey (track spacing, line crossings, grid network, etc.):

The line spacing of survey tracks was less than 400 m in order to ensure 100 % coverage of our multi-beam system.

Nature and repository of other survey activities (dredge samples, cores, magnetics, gravity, photographs, etc.):

Gravity and magnetic surveys were also conducted.

Supporting material (enclose, if possible, a sketch map of the survey area, profiles of the features, etc., with reference to prior publication, if any):

See attached bathymetric maps, 3-D image maps, and survey track chart.

Submitted by: The Korea Committee on Marine Geographical Names, Republic of Korea

Date: June 08, 2007

Address: 1-17, 7-ga Hang-dong, Jung-gu, Incheon, 400-800, Republic of Korea

Tel: +82 32 885 3825 Fax: +82 32 885 3088

Concurred in by (if applicable):

National Authority (if any): National Oceanographic Research Institute

Address: 1-17, 7-ga Hang-dong, Jung-gu, Incheon, 400-800, Republic of Korea

Tel: +82 32 885 3825 Fax: +82 32 885 3088 **Note**: this form should be forwarded, when completed:

a) If the undersea feature is located in territorial waters :-

to your "National Authority of Undersea Feature Names" or, if this does not exist or is not known, either to the International Hydrographic Bureau or to the Intergovernmental Oceanographic Commission (see addresses below);

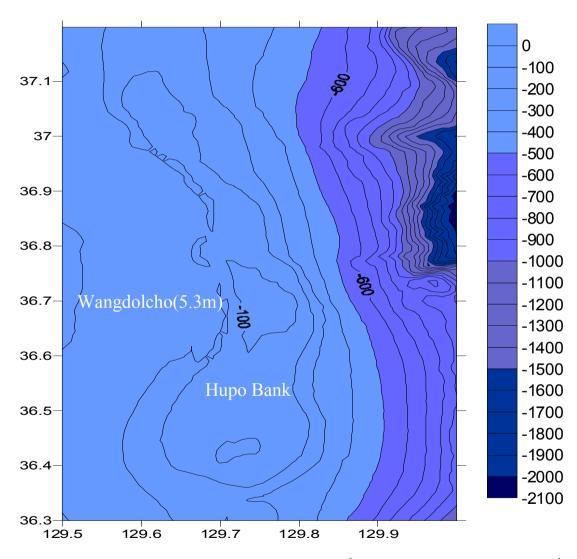
b) If the undersea feature is located in international waters:-

to the International Hydrographic Bureau or to the Intergovernmental Oceanographic Commission, at the following addresses :

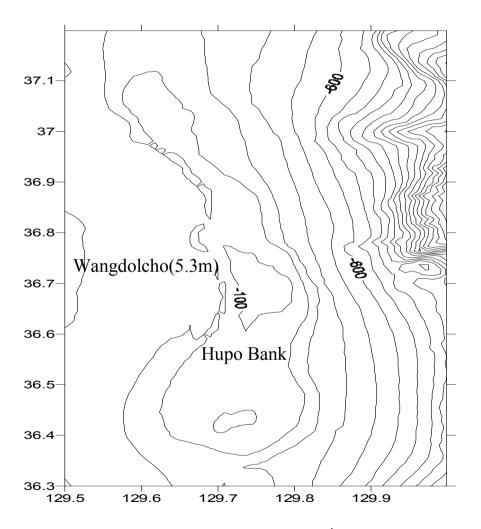
International Hydrographic Bureau 4, quai Antoine 1er B.P. 445
MC 98011 MONACO CEDEX Principality of MONACO Fax: +377 93 10 81 40
E-mail: info@ihb.mc

Intergovernmental Oceanographic Commission UNESCO
Place de Fontenoy
75700 PARIS
FRANCE
France
France 12 1 45 68 58 12

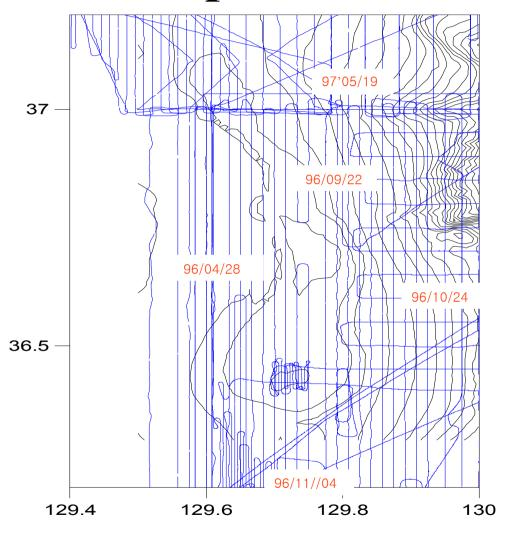
Fax: +33 1 45 68 58 12 E-mail: info@unesco.org



Bathymetric contour Map of Hupo Bank (Contour interval: 100m)



Bathymetric contour Map of Hupo Bank (Contour interval: 100m)



The track lines and date in survey area

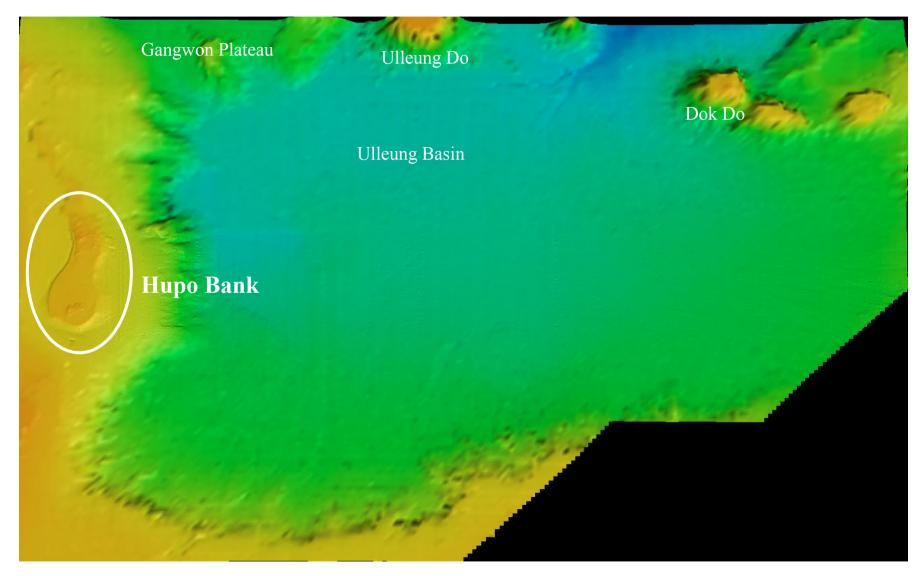


Image Map of Hupo Bank




Image Map of Hupo Bank

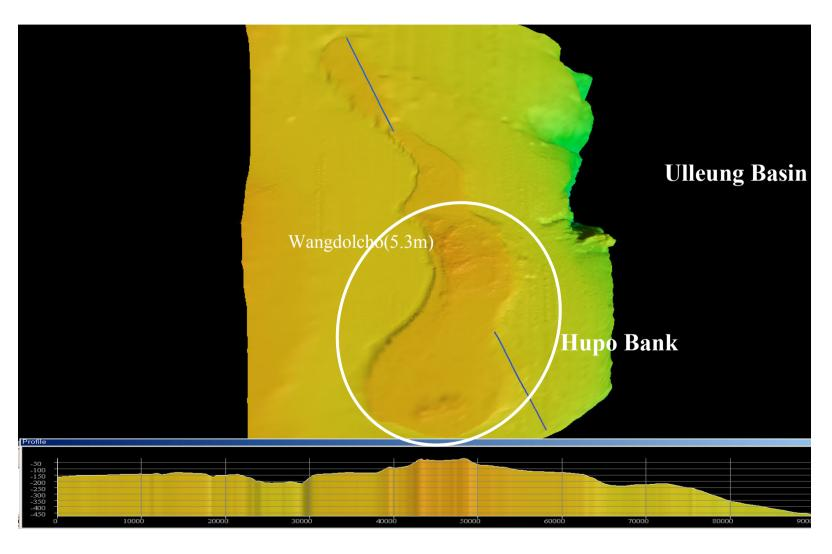


Image Map and Profile at the cross of Hupo Bank