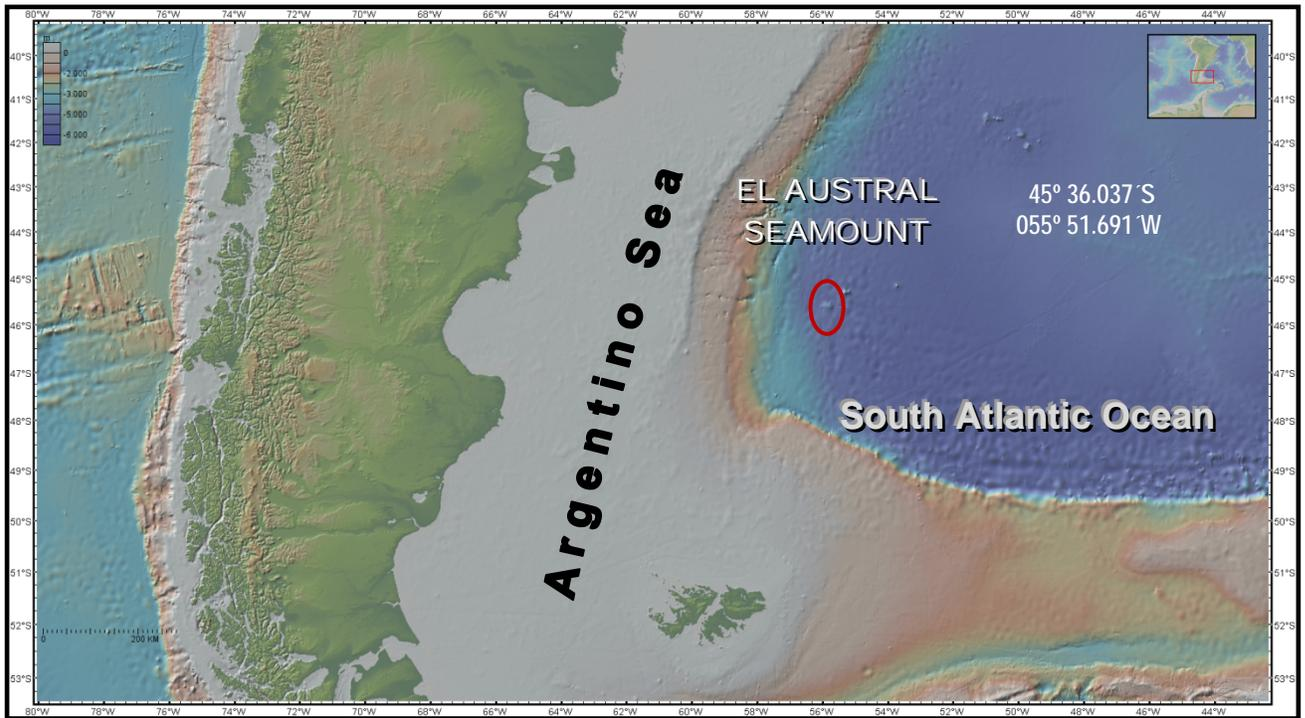


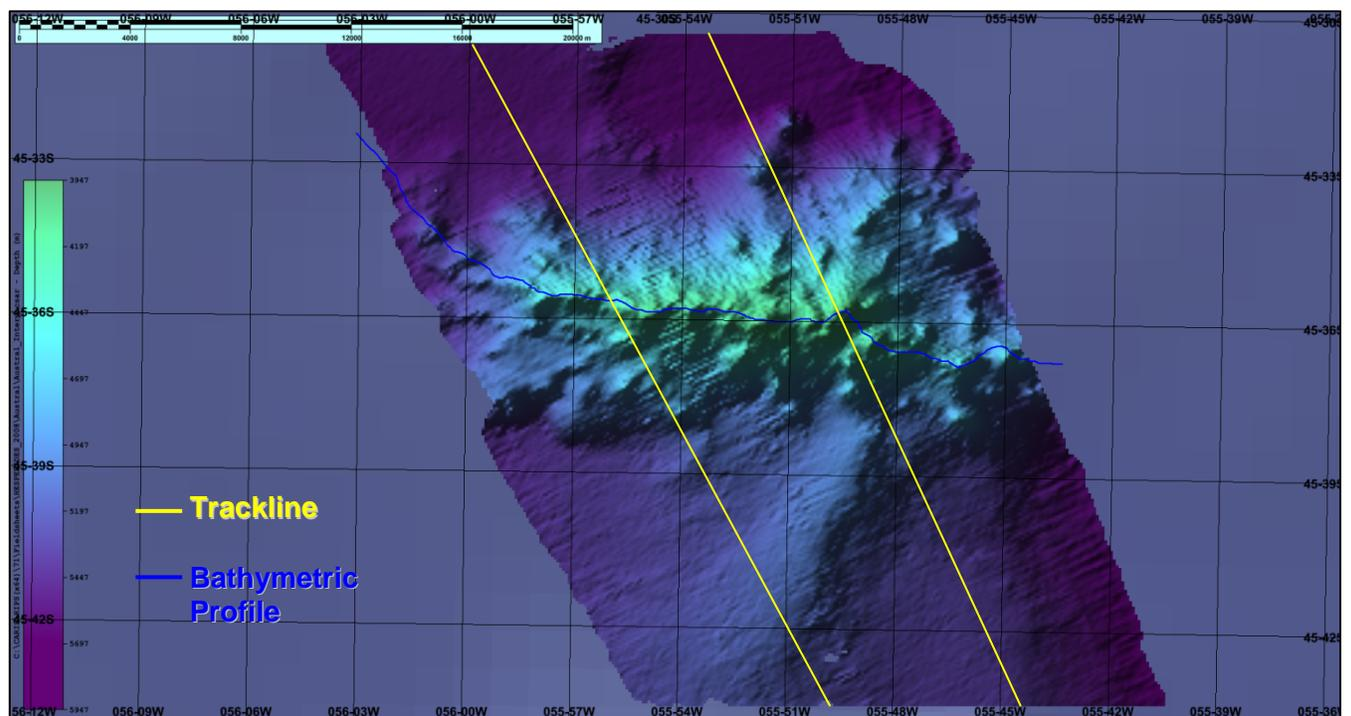
ANNEX 1 to EL AUSTRAL SEAMOUNT proposal form.

1. Location map.

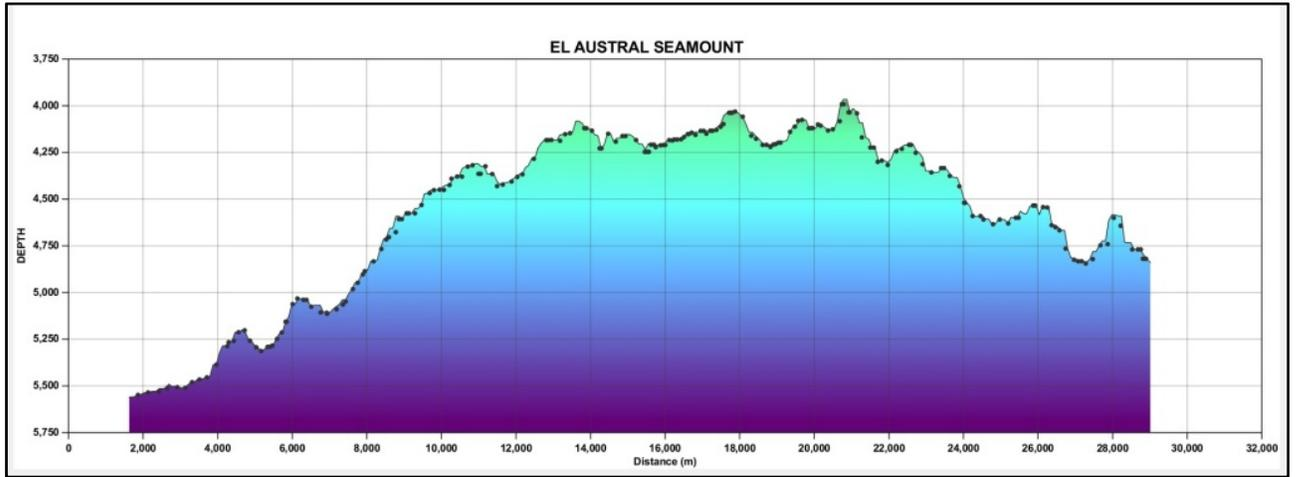


Credits: <http://www.geomapapp.org>, Ryan, W. B. F., et al. (2009), Global Multi-Resolution Topography synthesis, *Geochem. Geophys. Geosyst.*, 10, Q03014, doi:10.1029/2008GC002332

2. Map relief with tracklines.



3. Bathymetric profile.



4. EL AUSTRAL Seamount - 3D views.

