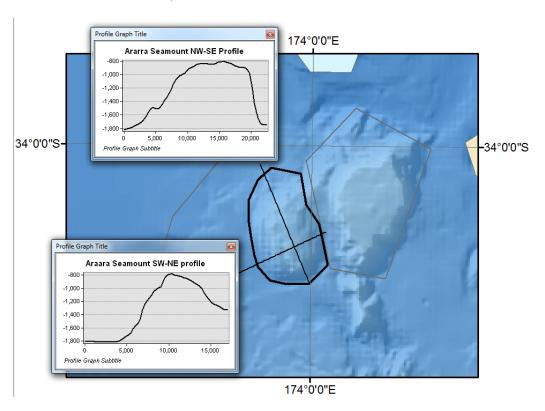
Additional information / data provided by NZGB

(re: e-mail from V. Stagpoole, dated 12 May 2016)

Araara Seamount – shapefile re-drawn because of new data. Note there has been a question on wheather it is more than 1000 m high. The Summit height is 788 m and from the profiles (below) over half the base of the feature is at 1800m depth, although there is a shallower saddle to the adjacent feature.



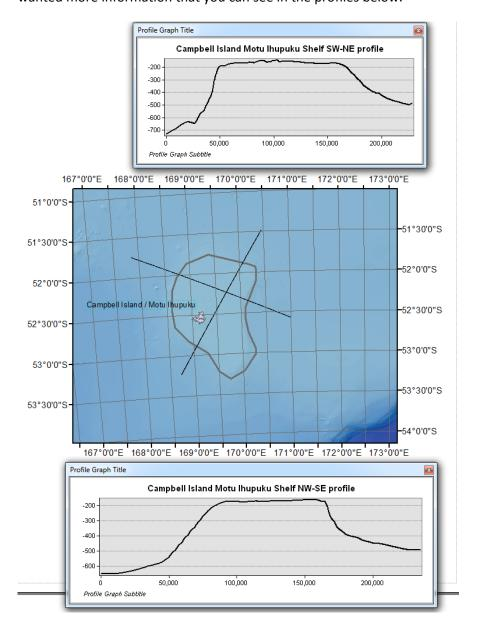
(Profile elevations and distances in metres)

Bounty Channel – shapefile re-drawn because better data is now available

Bream Knolls – This originally only had one of the knolls within the shapefile. It now has been corrected to include both knolls.

Brodie Canyon – shapefile re-drawn because better data is now available.

Campbell Island / Motu Ihupuku Shelf – Shapefile requested by Action SCUFN27/65. Yas wanted more information that you can see in the profiles below.



(Profile elevations and distances in metres)

Hikurangi Channel – shapefile re-drawn because better data is now available.

Iselin Seamount – I am awaiting a new compilation of data before updating info on this feature.

Karitāne Channel – shapefile re-drawn because better data is now available.

Mokohīnau Canyon – Shapefile requested by Action SCUFN27/65.

Ōhena Knoll – There was a question from Yas about extent of the Shapefile, but I can confirm that the shapefile is correct (location conflicted with Pūkākī Canyon).

Paritū Trough - Shapefile requested by Action SCUFN27/65 and after a question from Yas has been corrected to align with bottom of trough.

Pūkākī Canyon - Shapefile requested by Action SCUFN27/65. Review of this feature has resulted in changes to the Okains Canyon Shapefile.

Pūkākī Seachannel – In GEBCO gazetteer but with East-West coordinate transposition. A new shape file provided (there is not much data in this area and shape may change in the future with the collection of new information).

Pūkākī Saddle - Shapefile requested by Action SCUFN27/65.

Pukekura Canyon - Shapefile requested by Action SCUFN27/65 (also, name not in NZGB database yet).

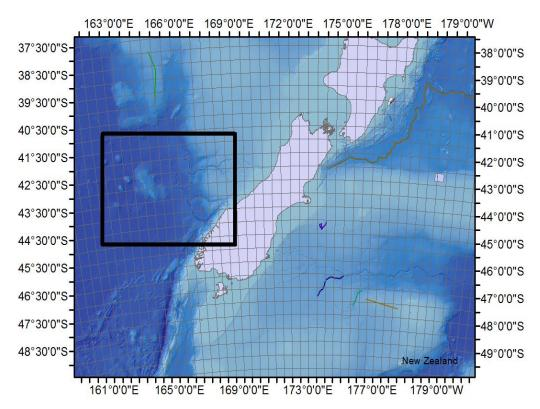
Puketuroto / Hoopers Canyon - Shapefile requested by Action SCUFN27/65.

Puketuroto / Hoopers Channel - Shapefile requested by Action SCUFN27/65.

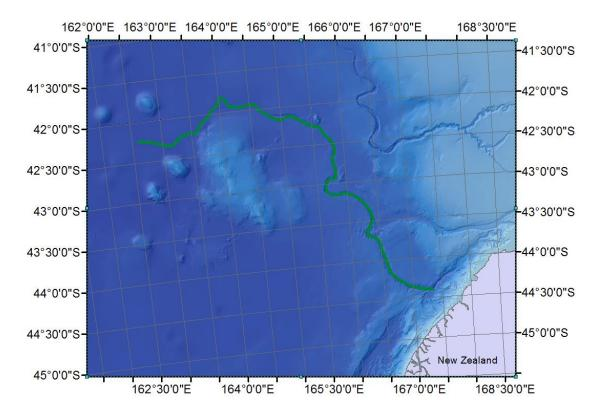
Taitimu / Caswell Ridge - Shapefile requested by Action SCUFN27/65.

Wanganella Bank - Shapefile was in wrong location – corrected.

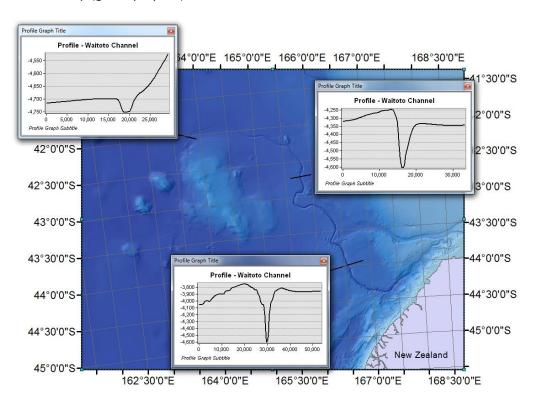
Waiatoto Channel – Shapefile requested by Action SCUFN27/65. A full proposal is coming to SCUFN.



Location Map



Feature map (green polyline)



(Profile elevations and distances in metres)