INTERNATIONAL HYDROGRAPHIC ORGANIZATION

INTERGOVERNMENTAL OCEANOGRAPHIC COMMISSION (of UNESCO)

UNDERSEA FEATURE NAME PROPOSAL

(See IHO-IOC Publication B-6 and NOTE overleaf)

Note: The boxes will expand as you fill the form.

Name Proposed:	Oushiza Seamount	Ocean or Sea:	N/A

Geometry that best defines the feature (Yes/No) :						
Point	Line	Polygon	Multiple points	Multiple lines*	Multiple polygons*	Combination of geometries*
		Yes				

* Geometry should be clearly distinguished when providing the coordinates below.

	Lat. (e.g. 63°32.6'N)	Long. (e.g. 046°21.3'W)
	16°14.74'N	133°15.75'E
	16°16.65'N	133°15.90'E
	16°22.11'N	133°17.62'E
Coordinates:	16°22.60'N	133°19.27'E
	16°20.94'N	133°22.90'E
	16°17.36'N	133°21.72'E
	16°14.74'N	133°15.75'E

Easterna	Maximum Depth:	5,860 m	Steepness :	N/A
reature Description.	Minimum Depth :	4,758 m	Shape :	Elongated
Description:	Total Relief :	1,102 m	Dimension/Size :	10 km × 10 km

Associated Features:

	Shown Named on Map/Chart:	6728
Chart/Map References:	Shown Unnamed on Map/Chart:	
	Within Area of Map/Chart:	

Reason for Choice of Name (if a person, state how associated with the feature to be named):	This feature is interpreted to be an Oceanic Core Complex (OCC) (see Remarks), and is located on the Philippine Basin, to the west of Kyushu- Palau Ridge and to the north of CBF Rise. The OCC is typically characterized with corrugated surface, which is almost normal to the regional bathymetric trend defined by the abyssal hills. The OCCs in this region are named after 12 ecliptical constellations. "Oushiza" is the Japanese that means the Taurus. The undersea features on/around the Kyushu-Palau Ridge at around this region are named after stars and planets.
--	---

Diagovery Foster	Discovery Date:	Jun. 1997
Discovery racis.	Discoverer (Individual, Ship):	Japanese survey vessel "Takuyo"

	Date of Survey:	Jun. 1997
Supporting Survey Data, including		Apr May 2007
Track Controls:	Survey Ship:	Japanese survey vessel "Shoyo" and
		"Takuyo"

Sounding Equipement:	Multibeam echo sounder Seabeam 2112 (2007) Seabeam 210A (1997)
Type of Navigation:	GPS without Selective Availability (2007) GPS with Selective Availability (1997)
Estimated Horizontal Accuracy, in nautical miles (M):	0.014 nm (26 m) (2007) 0.054 nm (100 m) (1997)
Survey Track Spacing:	3 nm
Supporting material can be submitted as Annex in analog or digital form.	

	Name(s):	JCUFN
	Date:	May 20, 2019
	E-mail:	ico@jodc.go.jp
	Organization and Address:	Hydrographic and Oceanographic
Proposer(s):		Department, Japan Coast Guard
		Kasumigaseki 3-1-1, Chiyoda-ku,
		Tokyo 100-8932, Japan
	Concurrer (name, e-mail, organization	
	and address):	

Remarks:	The position of the summit is located in (16°17.12'N, 133°18.54'E).
	 This feature is interpreted to be an Oceanic Core Complex (OCC). OCCs are domal bathymetric highs with axis-normal corrugations, interpreted as exhumed footwalls of low-angle detachment faults. Recently, many OCCs are identified in the Philippine Sea. Some of the relevant papers are: Blackman, D.K. J.P. Canales, and A. Harding, Geophysical signatures of oceanic core complexes, Geophysical Journal International, 178, 593-613, 2009. Escartin, J., and J. P. Canales, Detachments in oceanic lithosphere: deformation, magmatism, fluid flow, and ecosystems, EOS Transactions, AGU, 92, 31, DOI: 10.1029/2011EO040003., 2011. Ohara, Y., K. Okino, and J. Kasahara, Seismic study on oceanic core complexes in the Parece Vela back-arc basin, Island Arc, 16, 348-360, 2007. Ohara, Y., The Godzilla Megamullion, the largest oceanic core complex on the earth: a historical review, Island Arc, 25, 193-208, 2016.

NOTE: This form should be forwarded, when completed:

- a) If the undersea feature is located <u>inside the external limit</u> of the territorial sea:
 to your "National Authority for Approval of Undersea Feature Names" (see Publication B-6) or, if this does not exist or is not known, either to the IHO or to the IOC (see addresses below);
- b) If at least 50 % of the undersea feature is located <u>outside the external limits</u> of the territorial sea:
 - to the IHO or to the IOC, at the following addresses :

International Hydrographic Organization (IHO)	Intergovernmental Oceanographic Commission (IOC)
4b, Quai Antoine 1er	UNESCO
B.P. 445	Place de Fontenoy
MC 98011 MONACO CEDEX	75700 PARIS
Principality of MONACO	France
Fax: +377 93 10 81 40	Fax: +33 1 45 68 58 12
E-mail: info@iho.int	E-mail: info@unesco.org
Web: <u>www.iho.int</u>	Web: http://ioc-unesco.org/

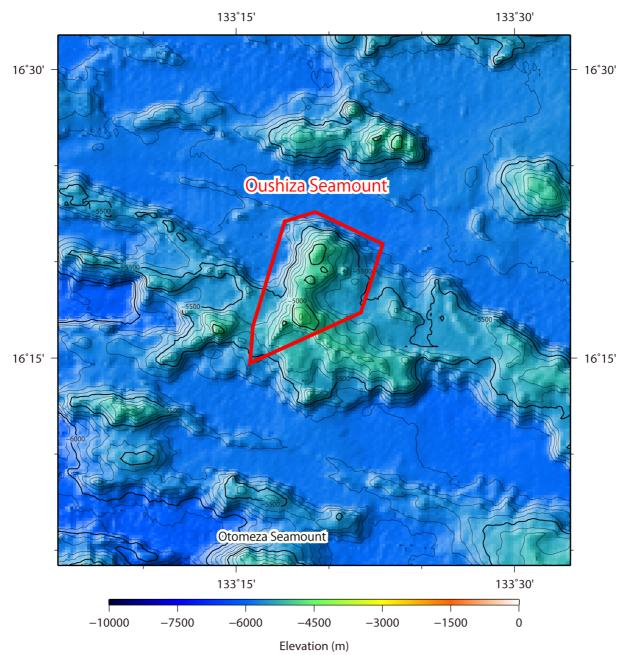


Fig. 1. Bathymetric map of the Oushiza Seamount. Contours are in 100 m.

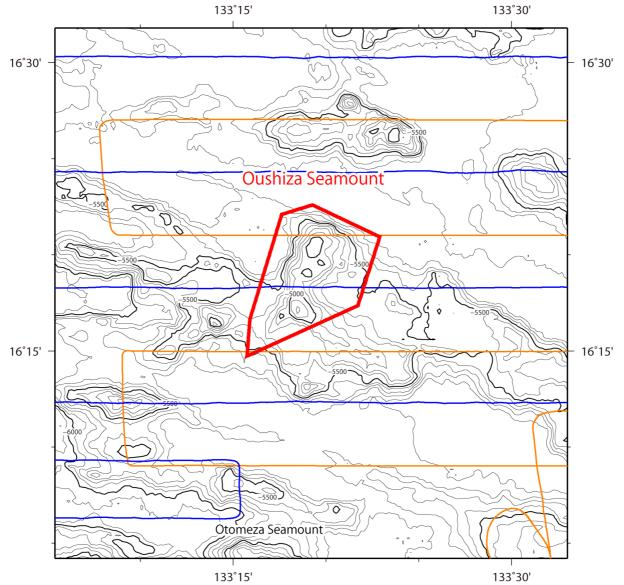


Fig. 2. Bathymetric map of the Oushiza Seamount, shown with track lines. Contours are in 100 m.

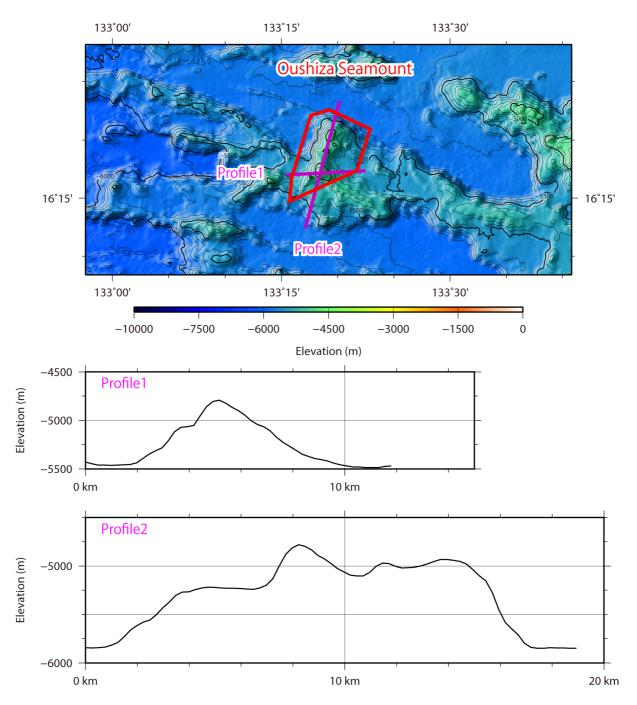


Fig. 3. Bathymetric profile across the Oushiza Seamount.