
HYDROGRAPHIC INSTITUTE OF THE REPUBLIC OF CROATIA



Appropriate Portfolio of up-to-date Paper Charts

SPLIT, June 2019

PREFACE

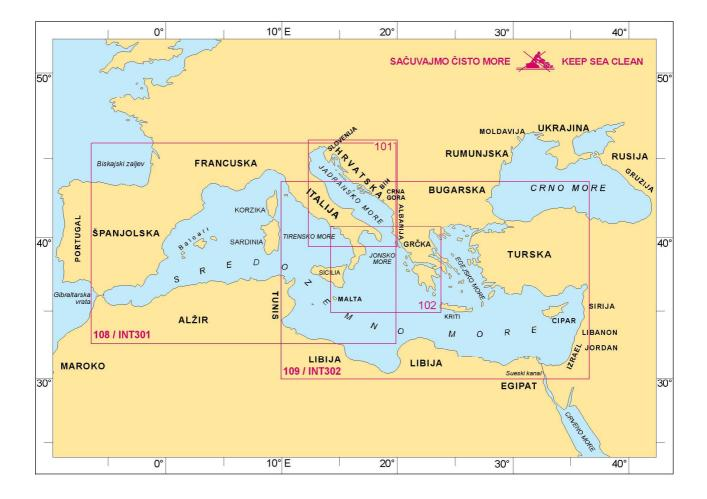
Waters for international shipping under Croatian responsibility are fully covered by ENCs, and:

- 1. No charts in RCDS mode shall be used;
- 2. Appropriate Portfolio of up-to-date Paper Charts (APC) for backup purposes for a single ECDIS using ENCs is listed in Catalogue of Nautical Charts and Publications (monthly updated);
- 3. Prior to each voyage, the decision on adequate and appropriate portfolio of up-to-date paper Charts for backup purposes shall be the responsibility of the Captain.

Please refer to Croatian "Notice to Mariners" in order to keep up-to-date the list of charts and nautical documents.

Online catalogue is available on: <u>http://www.hhi.hr/en/staticpages/index/catalogue</u>

PREGLEDNE KARTE / OVERVIEW CHARTS



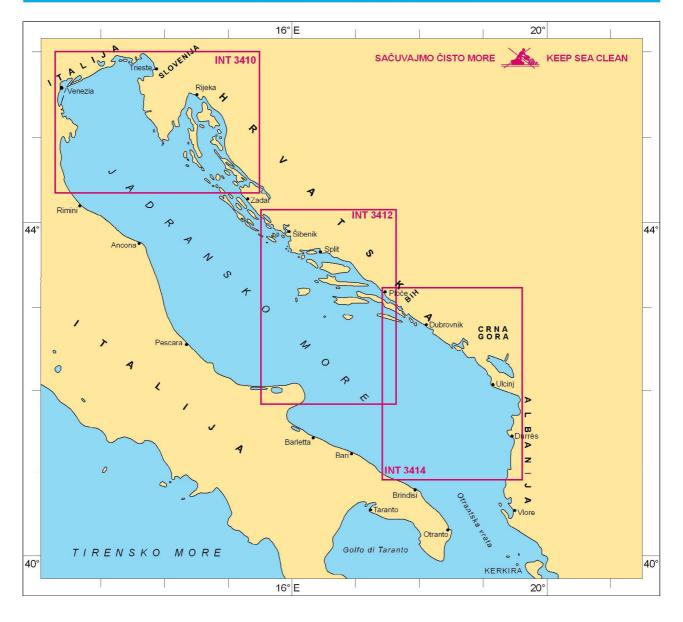
Broj karte Chart number	Naziv karte ili plana Chart tittle	Mjerilo 1: Scale 1:	Prvo izdanje First Edition	Novo izdanje New Edition	Nova naklada New Print	Format
101	Jadransko more	800 000	7-1998	6 - 2 0 0 5	3-2017	A 0
102	Jonsko more	800 000	3-2001			A 0
108/INT301	Sredozemno more, zapadni dio	2 250 000	12-2001			B1
109/INT302	Sredozemno more, istočni dio	2 250 000	12-2001			B 1

GENERALNE KARTE / GENERAL CHARTS



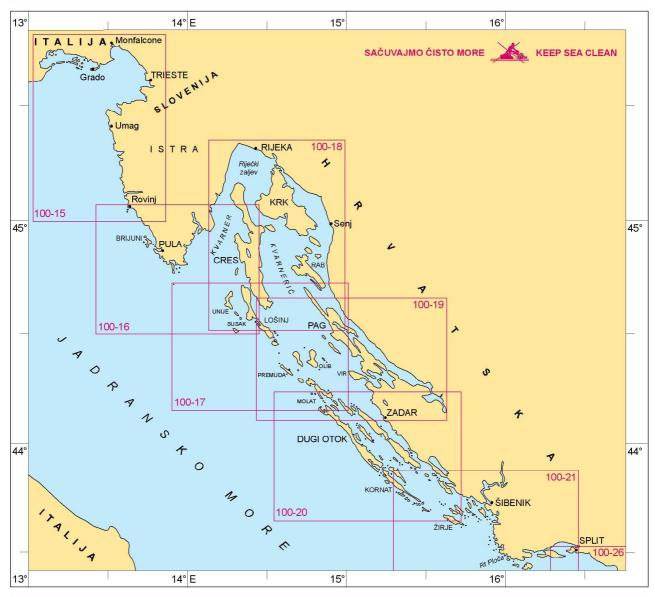
Broj karte Chart number	Naziv karte ili plana Chart tittle	Mjerilo 1: Scale 1:	Prvo izdanje First Edition	Novo izdanje New Edition	Nova naklada Reprint	Format
300-31	Venezia - Zadar	300 000	1981	7-2007		B1
300-32	Ancona - Šibenik	300 000	1977	7-2007		B1
300-33	Pescara - Split	300 000	1980	4-1999		B1
300-34	Barletta - Dubrovnik	300 000	1982	4-1999		B1
300-35	Bari - Ulcinj	300 000	1982	4-1999		B1
300-36	Golfo di Taranto - Otrantska vrata	300 000	1985	4-1999		B1
300-37	Otranto - Preveza	300 000	1985	4-1999		B1

OBALNE KARTE / COASTAL CHARTS



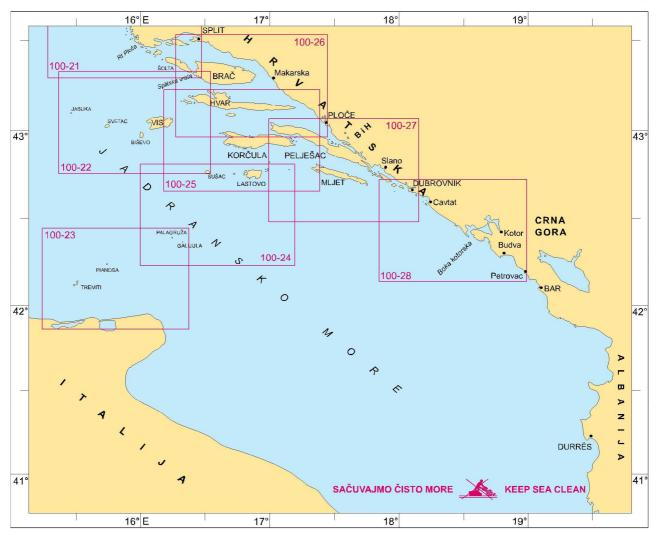
Broj karte Chart number	Naziv karte ili plana Chart tittle	Mjerilo 1: Scale 1:	Prvo izdanje First Edition	Novo izdanje New Edition	Nova naklada New Print	Format
INT 3410	Rijeka - Venezia	250 000	1988	7-2007		A 0
INT 3412	Split - Gargano	250 000	1991	6-2000		A0
INT 3414	Dubrovnik - Durrës	250 000	7-1998			A0

OBALNE KARTE / COASTAL CHARTS



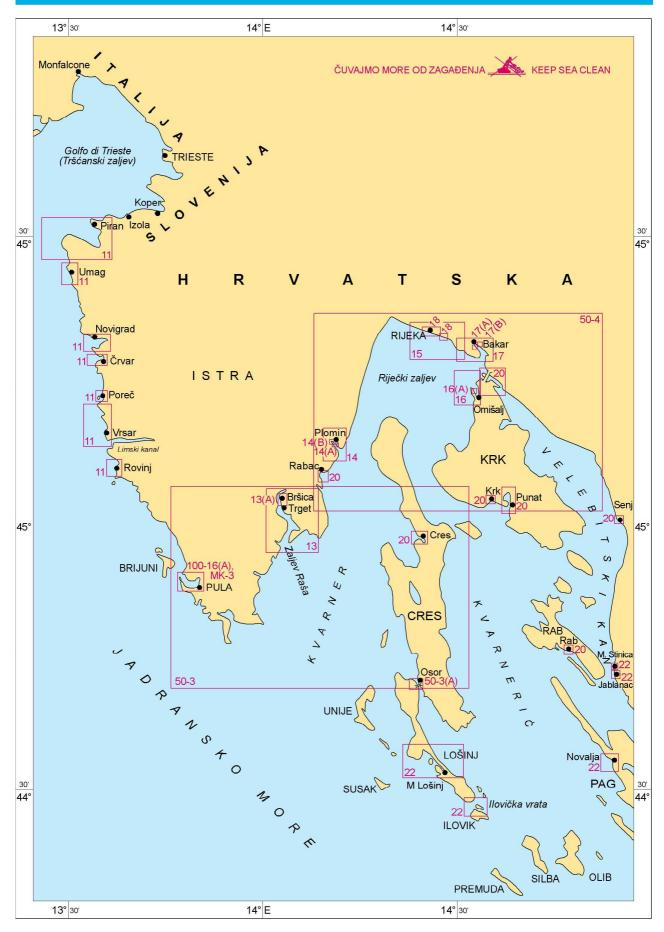
Broj karte Chart number	Naziv karte ili plana Chart tittle	Mjerilo 1: Scale 1:	Prvo izdanje First Edition	Novo izdanje New Edition	Nova naklada New Print	Format
100-15	Grado - Rovinj	100 000	1970	7-2013	3-2017	B1
100-16	Pula - Kvarner	100 000	1973	7-1998	8-2016	B1
	Pula	30 000				
100-17	Lošinj - Molat	100 000	1978	3-2005	6-2016	B1
100-18	Rijeka - Kvarnerić	100 000	1977	6-1996	4-2017	B1
100-19	Silba - Pag	100 000	1980	2-1997	10-2016	B1
	Pag	5 000				
	Uvala Žigljen	3 000				
	Uvala Prizna	3 000				
100-20	Dugi otok - Zadar	100 000	1970	4-1996	8-2016	B1
	Zadar	15 000				
	Luka Gaženica	10 000	2014			
100-21	Šibenik - Split	100 000	1973	3-1996	3-2017	B1
	Splitska vrata	15 000				

OBALNE KARTE / COASTAL CHARTS



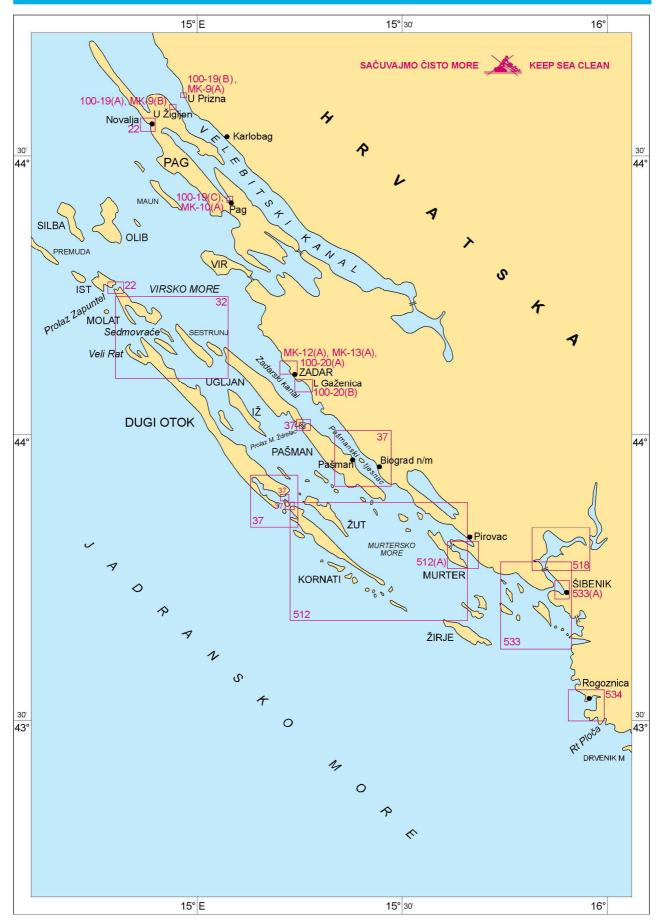
Broj karte Chart number	Naziv karte ili plana Chart tittle	Mjerilo 1: Scale 1:	Prvo izdanje First Edition	Novo izdanje New Edition	Nova naklada New Print	Format
100-21	Šibenik - Split	100 000	1973	3-1996	5-2018	B1
	Splitska vrata	15 000				
100-22	Jabuka - Vis	100 000	197 0	4-1995	6-2015	B1
100-23	Tremiti - Palagruža	100 000	1974	4-1995		B1
100-24	Palagruža - Lastovo	100 000	1970	4-1995	10-2016	B1
100-25	Hvar - Lastovo	100 000	1972	3-2003	4-2017	B1
100-26	Brač - Hvar	100 000	1972	10-1995	7-2017	B1
	Makarska	10 000				
100-27	Pelješac - Mljet	100 000	1970	12-1999	11-2017	B1
	Luka Polače	20 000				
	Luka Slano	15 000				
100-28	Dubrovnik - Budva	100 000	197 0	11-1997	4-2018	B1
	Cavtat	15 000				

PRILAZNE KARTE I PLANOVI / APPROACH, HARBOUR AND BERTHING CHARTS



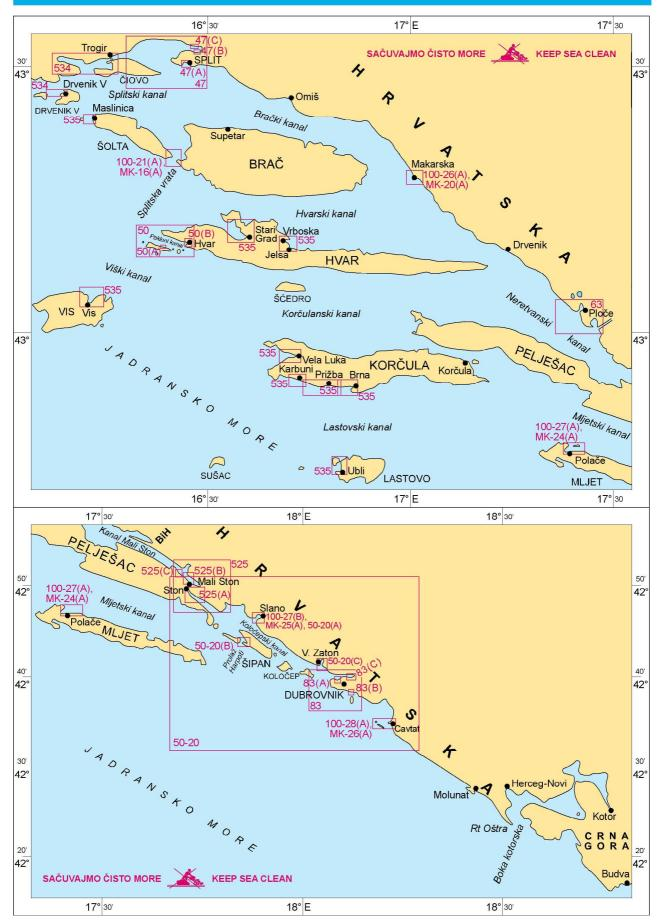
PRILAZNE KARTE I PLANOVI / APPROACH, HARBOUR AND BERTHING CHARTS						
Broj karte Chart number	Naziv karte ili plana Chart tittle	Mjerilo 1: Scale 1:	Prvo izdanje First Edition	Novo izdanje New Edition	Nova naklada New Print	Format
11	Zapadna obala Istre (planovi luka)		1970	1-1990	8-2014	B1
	Piranski zaljev	25 000				
	Umag	10 000				
	Novigrad	6 000				
	Luka Mirna i Novigrad	25 000				
	Luka Črvar	10 000				
	Poreč	10 000				
	Vrsar	25 000				
	Rovinj	11 000				
13	Zaljev Raša	20 000	1975	5-2004		B2
	Bršica-Trget	5 000				
14	Plominska luka	7 500	12-1999			A1
	Trajektna luka	2 000				
	Pristan za ugljen	2 000				
15	Rijeka	15 000	2004	10-2017		A1
18	Luka Rijeka i Rijeka - Brajdica	4 000	10-2017			A1
16	Omišaljski zaljev	10 000	6-2003			A1
	Tankerski vez Omišalj	3 500				
17	Bakarski zaljev	10 000	7-2004			A1
	Bakar - Goranin	2 000				
	Pristan Podbok	2 500				
20	Kvarner - Velebitski kanal (planovi luka	a)	1974	3-1994	6-2004	B2
	Rabac	10 000				
	Tihi kanal	30 000				
	Cres	10 000				
	Krk	10 000				
	Puntarska draga	15 000				
	Senj	5 000				
	Rab	5 000				
	Uvala Mala Stinica - Trajektni pristan	3 000	12-2012			
22	Kvarnerić (planovi luka)		12-1975		6-2004	B2
	Jablanac	5 000				
	Mali i Veli Lošinj	25 000				
	Novalja	15 000				
	Ilovička vrata	20 000				
	Prolaz Zapuntel	10 000				
50-3	Pula - Cres	55 000	7-1997		4-2007	A0
	Osorski tjesnac	10 000				
50-4	Riječki zaljev	55 000	1992	7-2001		A0
100-16	Pula - Kvarner		1973	7-1998	8-2016	B1
	Pula	30 000				

PRILAZNE KARTE I PLANOVI / APPROACH, HARBOUR AND BERTHING CHARTS



PRILAZNE KARTE I PLANOVI / APPROACH, HARBOUR AND BERTHING CHARTS							
Broj karte Chart number	Naziv karte ili plana Chart tittle	Mjerilo 1: Scale 1:	Prvo izdanje First Edition	Novo izdanje New Edition	Nova naklada New Print	Format	
22	Kvarnerić (planovi luka)		12-1975		6-2004	B2	
	Jablanac	5 000					
	Mali i Veli Lošinj	25 000					
	Novalja	15 000					
	llovička vrata	20 000					
	Prolaz Zapuntel	10 000					
32	Sedmovraće - Prolaz Veli Zdrelac	35 000	12-2009		5-2017	A1	
37	Srednji Jadran (planovi luka I prolaza)	5-2004			A1	
	Luka Ždrelac	7 500		6-2013			
	Prolaz Mali Ždrelac	2 500		6-2013			
	Pašmanski tjesnac	30 000					
	Luka Telašćica	25 000					
	Prolaz Mala Proversa	2 000					
	Prolaz Vela Proversa	5 000					
512	Kornat - Murter	40 000	1951	12-1971	12-2008	B1	
	Murterski kanal - SE dio	20 000					
518	Rijeka Krka i Prokljansko jezero	15 000	1938	7-1973	1-1983	B1	
533	Šibenski kanal	25 000	1953	4-2015	5-2017	A1	
	Luka Šibenik	10 000	4-2015				
534	Rogoznica, Trogirski zaljev, Drvenik i	Trogirski kanal	1953	1-1974		B2	
	Luka Rogoznica	30 000					
	Luka Drvenik	28 800					
	Trogirski zalje∨	28 800					
100-19	Silba - Pag		1980	2-1997	11-2016	B1	
	Pag	5 000					
	Uvala Žigljen	3 000					
	Uvala Prizna	3 000					
100-20	Dugi otok - Zadar		1970	4-1996	9-2016	B1	
	Zadar	15 000					
	Luka Gaženica	10 000	2014				

PRILAZNE KARTE I PLANOVI / APPROACH, HARBOUR AND BERTHING CHARTS



PRILAZNE KARTE I PLANOVI / APPROACH, HARBOUR AND BERTHING CHARTS							
Broj karte Chart number	Naziv karte ili plana Chart tittle	Mjerilo 1: Scale 1:	Prvo izdanje First Edition	Novo izdanje New Edition	Nova naklada New Print	Format	
534	Rogoznica, Trogirski zaljev, Drve	nik i Trogirski kanal	1953	1-1974		B2	
	Luka Rogoznica	30 000					
	Luka Drvenik	28 800					
	Trogirski zaljev	28 800					
47	Split - Kaštelanski zaljev	15 000	2002	4-2017		A0	
	Split - Gradska luka	4 000					
	Bazen Vranjic	4 000					
	Bazen Solin	5 000					
50	Pakleni kanal	18 000	3-2008		5-2017	A1	
	Marina Palmižana	2 500					
	Luka Hvar	5 000					
63	Ploče	8 000	6-1992	5-2011	3-2017	A0	
83	Dubrovnik	10 000	4-2001			A0	
	Luka Gruž	5 000					
	Stara luka Maning Dukasunik	2 000					
5.05	Marina Dubrovnik	2 500	4020	40 4075	6 4092	B 4	
525	Stonska prevlaka	17 500	1938	10-1975	6-1983	B1	
	Luka Mali Ston	5 000 5 000					
	Ston	7 500					
535	Vis, Stari Grad, Vrboska i Jelsa, E						
000	Vela Luka, Prižba,Karbuni, Velji i		1953	11-1983		B2	
	Maslinica	28 800	1000	11-1555		52	
	Viška luka	20 000					
	Starogradski zaljev	28 800					
	Vrboska i Jelsa	28 800					
	Zaljev Vela Luka	28 800					
	Karbuni	28 800					
	Sidrište Prižba	28 800					
	Brna	28 800					
	Velji i Mali Lago	28 800					
50-20	Dubrovnik	50 000	4-1990		6-2006	A0	
	Šipanska Luka i prolaz Harpoti	15 000					
	Luka Zaton	10 000					
	Luka Slano	15 000		5-2016			
100-21	Šibenik - Split		1973	3-1996	3-2017	B1	
	Splitska vrata	15 000					
100-26	Brač - Hvar		1972	10-1995	7-2017	B1	
	Makarska	10 000					
100-27	Pelješac - Mljet		1970	12-1999	11-2017	B1	
	Luka Polače	20 000					
	Luka Slano	15 000					
100-28	Dubrovnik - Budva		1970	11-1997	4-2018	B1	
	Cavtat	15 000					