HYDROGRAPHIC COMMISSION ON ANTRADCTICA






HYDROGRAPHY PRIORITIES WORKING GROUP HCA16 PRAGUE, CZECH REPUBLIC JULY 2019

Work completed since HCA15

- Review of paper chart and ENC scheme for Region M (HCA16-07.4A)
- Review of MSRs and updating of Survey Priorities lists (HCA 16-07.3B)
- Proposal to add one new MSR to support new INT chart proposals (HCA16-07.4A)
- IAATO 2018/19 visitor statistics checked against MSRs and INT chart/ENC coverage
- Use of IAATO "real time" AIS to monitor vessel locations and deficiencies in navigational coverage.

Work completed since HCA15 cont'd

- HPWG collation of submissions to the list for vessels to report on Navigational Aids
- New survey activity
- Annual reminders!



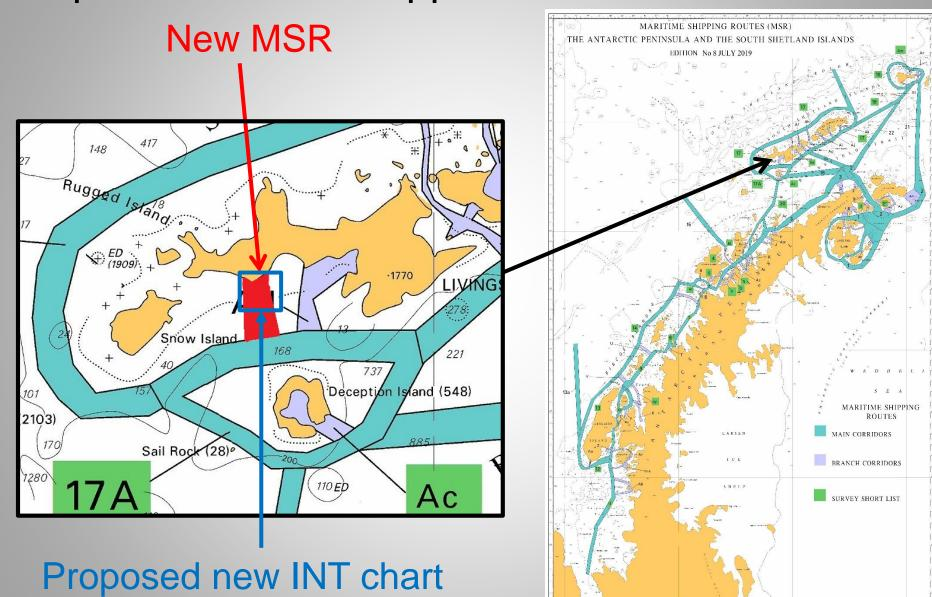
Proposal to add one new MSR to existing plan and priorities list (HCA15-07.3B) to support new INT chart proposals (HCA15-07.4A)

Elephant Point, Livingston Island, South Shetlands.

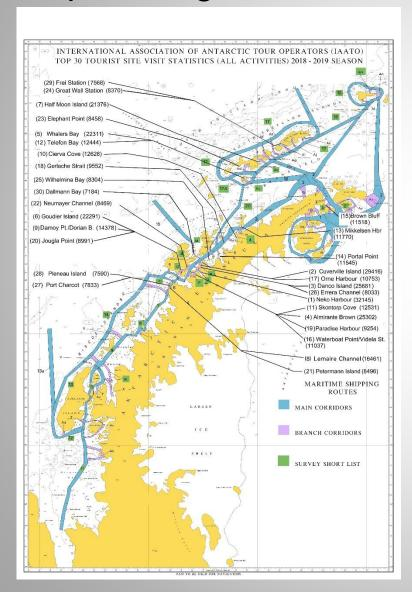
- New INT chart and ENC proposed
- Increased tourist vessel activity
- Currently not charted at a safe scale.

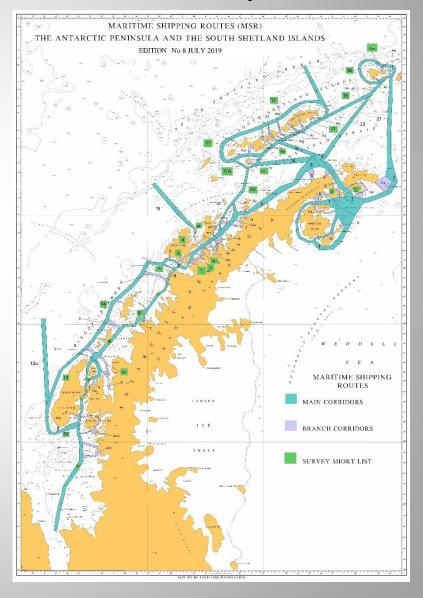


Elephant Point and approaches

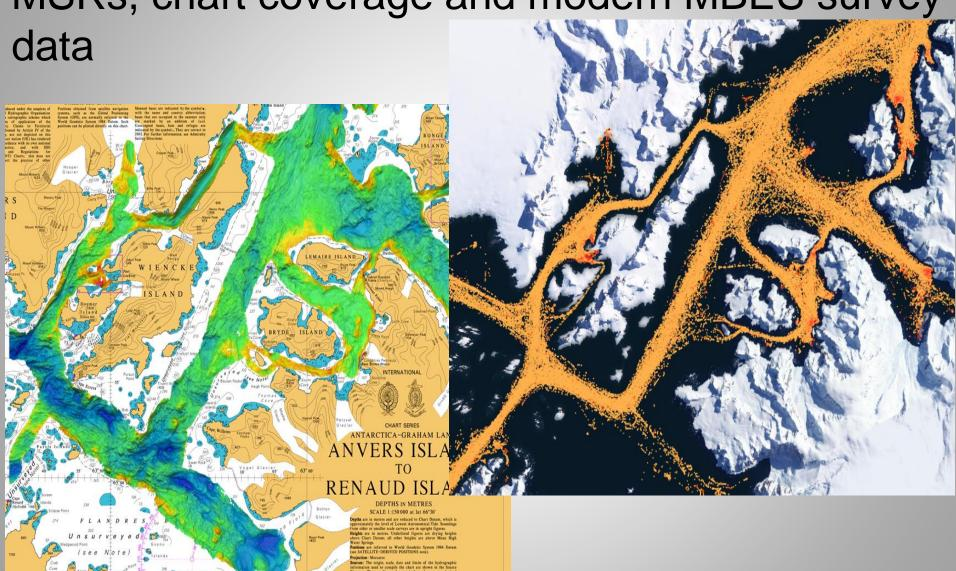


Updated IAATO top 30 visit statistics for 2018/19 season compared against current MSR routes and priorities





IAATO AIS data checked annually against existing MSRs, chart coverage and modern MBES survey



Navigational aids – do they exist and are there any more?

- For years charts have shown lights and beacons with very few reports of existence. How can we keep the list of navigational aids current?
- The HPWG Chair compiled a list of all lights and beacons in the Antarctic Peninsula.
- Following HCA15, Member States and stakeholders were tasked to compare the list with their own chart coverage for a completeness check and issue to all vessels navigating these waters



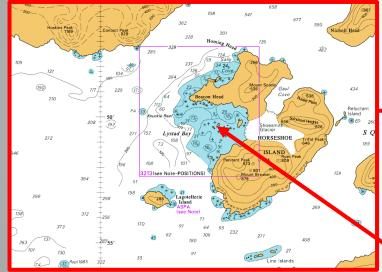
Since HCA15 the HPWG Chair has received feedback information from three organisations! Argentina, a British Antarctic Survey vessel and an IAATO vessel. Please can we have more participation



New survey activity

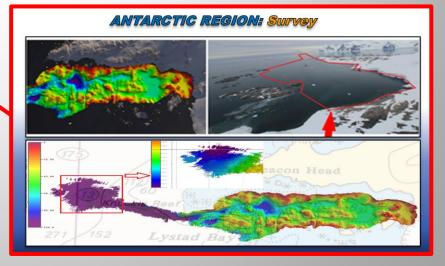
Turkey reported at the latest meeting of the Mediterranean and Black Seas Hydrographic Commission (MBSHC) that they have been surveying in Antarctica. They have offered to supply this data to the HPWG Chair for charting use in

INT9113.








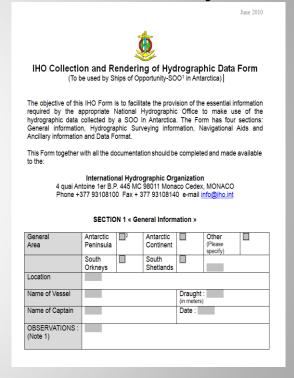


ANNUAL REMINDERS

MS to supply HCA HPWG Chair of planned surveys

MS and Observers to encourage the use of the IHO Data Rendering Form





MS to remember to use "Request for Bathymetric Data" form when commencing INT chart production

THANK YOU ANY QUESTIONS

