



# PRACTICAL INITIATIVES TO IMPROVE HYDROGRAPHY AND NAUTICAL CARTOGRAPHY IN ANTARCTICA

### **TABLE OF CONTENTS**

Introduction to "The Problem".

"Ships of Opportunity" a Potential Contribution of COMNAP.

3. Some Measures to Support the Actions of the Couple COMNAP- IHO.


4. Conclusions and Recommendations.



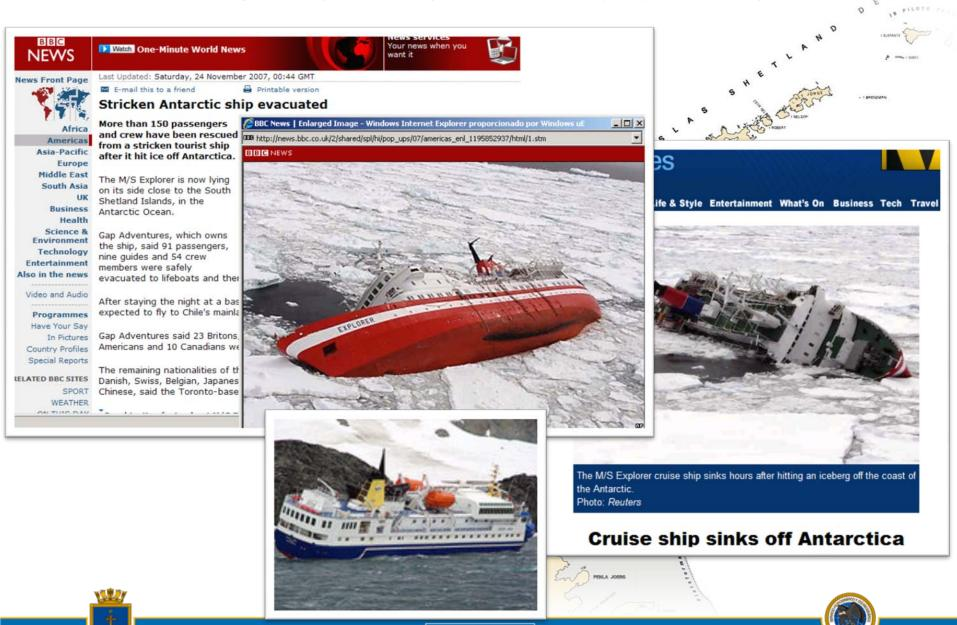




# THE IMPORTANCE OF THE ROLE OF HYDROGRAPHY IN ANTARCTICA



### **AVOIDING THE RISK IN ANTARCTIC WATERS**



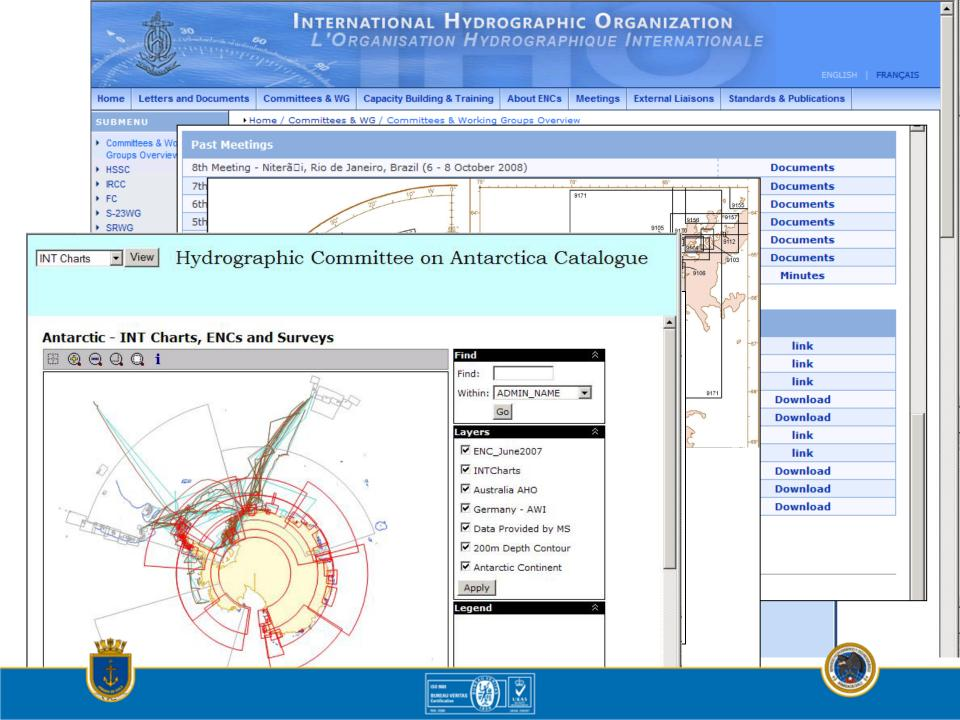
## **The Problem**

The rate of the hydrographic data collection does not satisfy the expectations of availability of new reliable INT Charts of Antarctic waters.

The Contribution of the The Hydrographic Commission on Antarctica







# Status of the International Antarctic Charts (Until Dec 2009)

	Total	%
INT Antarctic	100	100
Published	67	67
Pending	33	33

	Total	Year
Planned to be Produced	14	2010 - 2015
Not yet considered in planning	19	/







## **The Problem**

The problem is not chart planning it is lack of hydrographic information.

Looking for the solution using Ships of Opportunity (S.O.O.)









# Looking for the solution using Ships of Opportunity (S.O.O.)



They are vessels conducting other missions in Antarctic waters that being fitted with standard modern navigational equipment could collect hydrographic data, mainly bathymetry of great utility to update or complement current nautical charts.









### Cons Asociated to S.O.O.



- Some Captains are concerned that their watch keepers are not concentrating on their navigational tasks when collecting the data.
- Scientific data collection might clash with hydrographic data collection. Different settings and parameters for each?
- Some troubles getting marine surveyors away from their normal duties to do what essentially private work.





## **Pros Asociated to S.O.O.**



- Extra data gathering potential by Captains of vessels that are experienced and are aware of the inherent dangers the area contains.
- Antarctic INT Charts can be updated for the good of everybody.
- With IHB guidance data can be collected to strict guidelines and thus negating the possibility of unusable rendered data.
- Using HCA/IHO survey plans considering the support of COMNAP it will be possible to get the bathymetric data of the high priority areas.







# Modes of Operation Associated to S.O.O.



- These are split into "own means" whereby the vessels crew will conduct operations and be responsible for data gathering.
- Non trained personnel will need to be made aware of the guidelines.
- External personnel might be seconded to the vessel and be highly trained surveyors.
- This will increase the potential speed of data gathering, but will depend on whether ships equipment is used or portable "brought in" survey equipment.







# **Collection and rendering data**




# IHO COLLECTION AND RENDERING OF HYDROGRAPHIC DATA FORM


It was conceived by the Hydrographic Commission of Antartica, using views, comments and observations from Navies, scientific bodies and IAATO Captains.











7966 CAPE TOWN SOUTH AFRICA Ph: +27 21 787 2408

Fax: +27 21 787 2228

- Name, Model and frequency in KHz of Depth sounder used for measuring water depths.
- 5. Port of Departure/date of departure
- 6. Port of Arrival/date of arrival

Water depth data should include data as follows:

Year, month, day, hour, minute, latitude, longitude and bathymetric depth (preferably in units of meters).

The preferred exchange format for data submission is MGD77. Information about MGD77 can

#### ANNEX "B"

#### GUIDANCE DOCUMENT FOR COLLECTION OF HYDROGRAPHIC DATA SHIPS OF OPPORTUNITY OPERATING IN THE SOUTHERN OCEAN/ANTARCTIC REGION

Purpose: This document is to describe how Ships of Opportunity, e.g., cruise ships, scientific vessels and commercial vessels on transit, might best provide water depth information for use by scientists and nautical charting authorities.

Background: Official government Hydrographic Offices that conduct systematic hydrographic surveys to International Hydrographic Organization standards for use in compiling nautical charts for support of safe ship navigation, exercise great care in collection of data. They conduct sonar investigations of the entire chart area and for waters less than 200-meters water depth install tide gauges around the survey area to record actual water levels for the time of survey and often conduct side scan surveys to identify wrecks and obstructions that might lie within critical navigation areas.

Hydrographic Offices do not want to imply that areas are safe for navigation by building charts with less than IHO quality data, however, data collection by ships operating in waters deeper than 200 meters, where real-time tide correction is not an issue, or for the reporting of significant hazards in areas where no significant data exist, is an important factor in maritime safety. These data from Ships of Opportunity are of interest to nautical chart compilers. Little data exists for the Southern Ocean/Antarctic region and acquisition of water depth data by Ships of Opportunity is needed in that the resources to conduct IHO quality systematic surveys are extremely limited.

Observations Needed by Ships of Opportunity: Legacy track-line data typically was collected by recording dead reckoning or LORAN positions for water depth observations on perhaps a 15minute interval; this was a manual task for the ship navigator. With the advent of digital chart navigation systems, integrated with digital depth recorders and GPS positioning, observations by Ships of Opportunity can be automated through integration of a large hard drive and a DVD recorder to collect/disseminate important. Ship of Opportunity information at a very marginal added cost. With an internet connection, the data can be submitted electronically.

#### What Should be Collected and in What Format?:

Each data set needs to include "header information" to identify the vessel and systems used for quisition as follows:

of Vessel and Model of GPS Navigation System (Datum must be WGS-84) by bathymetric data but. uld be rull or standard interface to guide the

mic and Atmospheric GDC) at the following

not only the U.S. data Data Center for Digital tal charting authorities Antarctic Region.

ds to navigation, e.g., available to other enience to the relevant.

faritime)

ity (AMSA)

6230 6868

nd Rescue/Distress and Safety Communications/Mar

60 0161

tm/index.html

rector, Hydrographic and Oceanographic Service of

2 266 542

rios/numawradioavi01.htm









# PROCEDURE FOLLOWED.

- 1. To analyze the problem and then, looking for the solution
- 2. To give a close examination to the document submitted by USA at the HCA 8.
- 3. To compare the document submitted by USA with the Marine Geophysical Data Exchange Format







#### Note 1

Observations: Proposed amendments to the existing text of the Sailing Directions and/or Antarctic Pilot are always welcome. Comments or remarks that the mariner thinks would improve charting coverage or the Sailing Directions is always appreciated by the IHO. Examples of these include transit notes and tracings or chart cuttings delineating areas of kelp. Constructive comments on chart coverage or the lack of it are useful for the future planning of charts and surveying.

#### Note 2

- 4. <u>Visual fixes:</u> To ensure the greatest accuracy, a fix defined by compass bearings or ranges, should consist if possible of more than two observations. These observations should be taken as nearly as possible simultaneously, carefully recorded at the time and listed in the report with any corrections that have been applied to them.
- GPS positions: The report should state which datum was set on the receiver outputting positions, (e.g., WGS84 Datum) and/or whether any shifts quoted on the chart have been applied.
- Observed differences: Mariners are requested to report observed differences between positions referred to chart system and those from GPS, referenced to WGS84 Datum.

#### Note 3

- The speed of sound in sea water in meters per second equivalent to the stylus speed.
- 10. Whether soundings have been corrected from Echo-sounding correction tables.
- 11. Zero Scale Setting. That is whether depths are recorded from the sea surface or from under the keel.
- 12. Where the displacement of the transducers from the position of the GPS receiver or other instrument used to fix is appreciable, the amount of this displacement and whether allowance has been made for it should be reported.

#### Note 4

If an echo trace is rendered it should be marked as follows:

- A line drawn across it each time a fix is taken, and at regular intervals.
- The times of each fix and alteration of course inserted, and times of interval marks at not more than 15 minute intervals.
- The position of each fix and other recorded events inserted where possible, unless a GPS printout or separate list of times and corresponding positions is enclosed with the report.
- The recorded depths of all peak soundings inserted.
- The limits of the phase or scale change in which the set is running marked, noting particularly when a change is made.
- Name of ship, date, zone time used and scale reading of the shoaling edge of the transmission line should be marked on the trace. (diagram 8.14.in NP100)

#### Note 5

Photographs should be obtained whenever possible and where such view would help the mariner. An imperfect photograph, correctly annotated, can often be used to produce a view of considerable help to the mariner.

The various types of views and examples are given the following names:

- Panoramic. A composite view made up from a series of overlapping photographs. This type of view is intended to show the offshore aspect including hinterland.
- Dilatera A single as compasite visus from the specials according to a backers as persons obtained and leading







# Coordination Procedures and Measures to Support the Actions of the Couple COMNAP- IHO.



As with all surveying activities in Antarctica, it is imperative to have a coordinated approach.

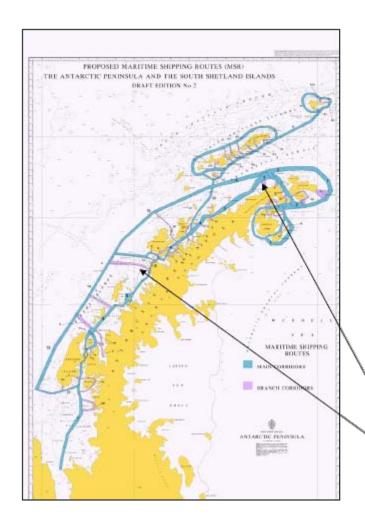
To ensure there is no duplication of effort and to ensure that the most urgent priorities are considered first.







# Coordination Procedures and Measures to Support the Actions of the Couple COMNAP- IHO.







Considering that government vessel are working in areas of their current national interest. The Maritime Shipping Routes (MSR) could be an useful graphic tool for planning.









# **Conclusions and Recommendations**



- It is a fact that the Antarctic is still largely under charted and any offers of help to further improve our charting is priceless.
- We appreciate that government spending is controlled for such activities, but to improve the safety of navigation and reduce risk is always going to be looked favorably upon.
- We should continue with the relationship HO(HCA) COMNAP, working closely in order to achieve this dream.









# PRACTICAL INITIATIVES TO IMPROVE HYDROGRAPHY AND NAUTICAL CARTOGRAPHY IN ANTARCTICA