


Charting Bathymetry

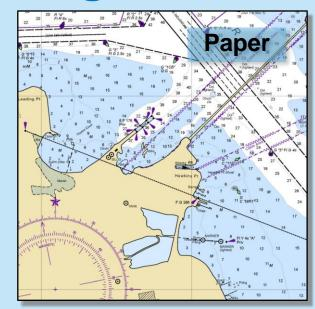


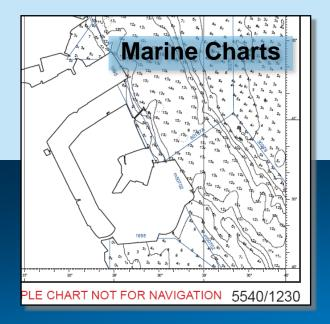


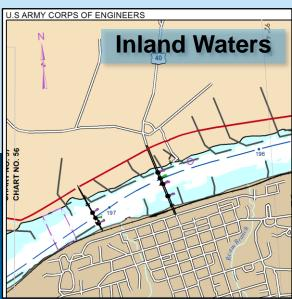
Create, maintain and publish nautical data and charts for navigational and marine purposes.

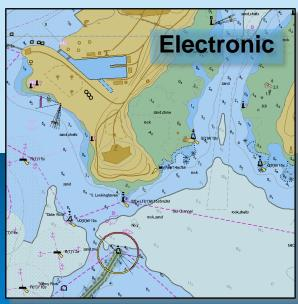
Store, discover, model and manage bathymetric data.

- Official and unofficial products
- High quality cartography
- Integration with full GIS





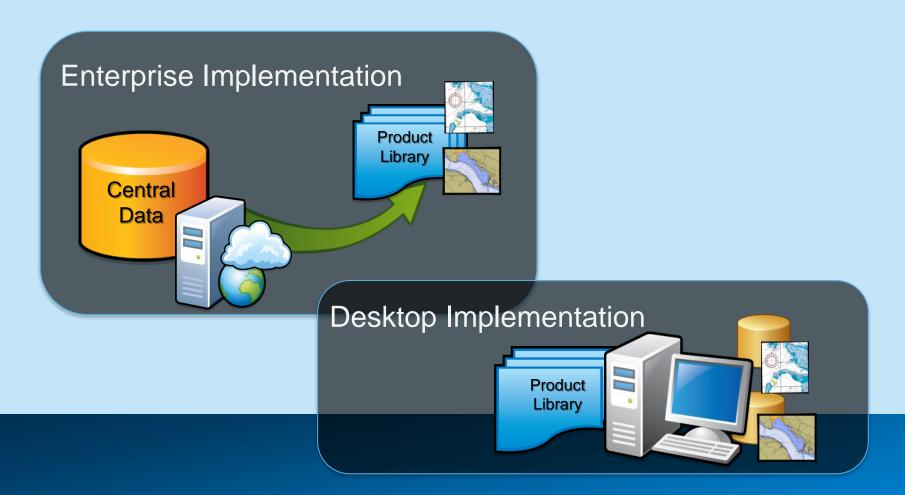




What

A production system for the **creation** and **maintenance** of navigational products and nautical spatial data.





What's new at 10.1

- New Symbology Engine
- New Export Wizard
- New Product Wizard
- Cartography Tools
- Stability/Usability focus

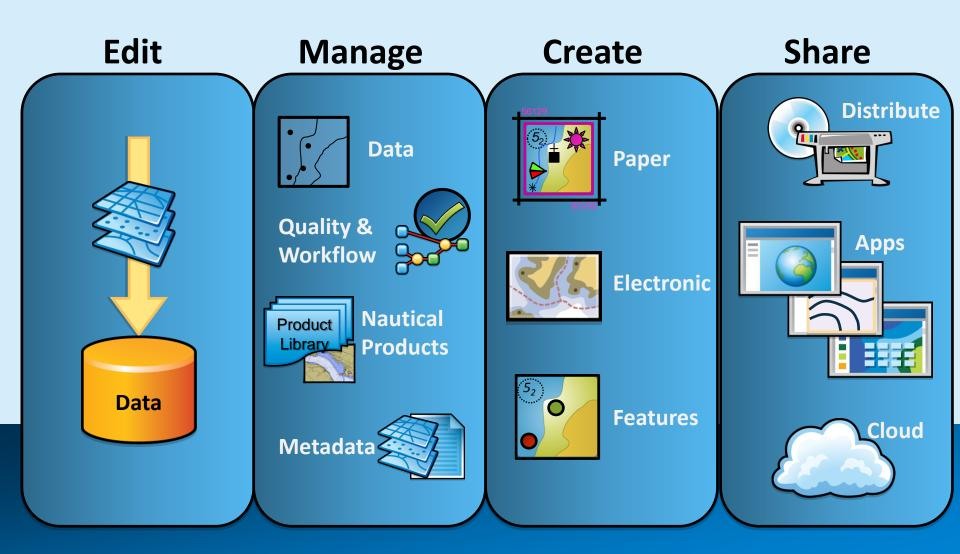


Why

Solves problems

- Centralizes data
- Improves efficiency
- Database driven cartography
- Same data, different products
- GIS based, Server enabled

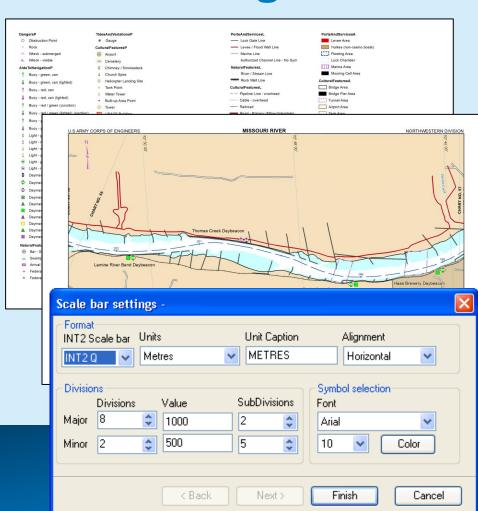
How





Cartography

- Toolbar reorganization
- Support for BSB
- Masking tools (easy/fast)
- New symbology engine
- New scale bar tool
- Source Diagram tool
- Interactive workflows



Centralized data

- Product Neutral Geodatabase
- Scale banded (configurable)
- Hybrid S-57/INT-1 data model (extendable)
- Multiple cartographic displays supported
- Single Application
- Secure historical archive
- Multi-user access



ArcGIS for Maritime: Charting Product Management

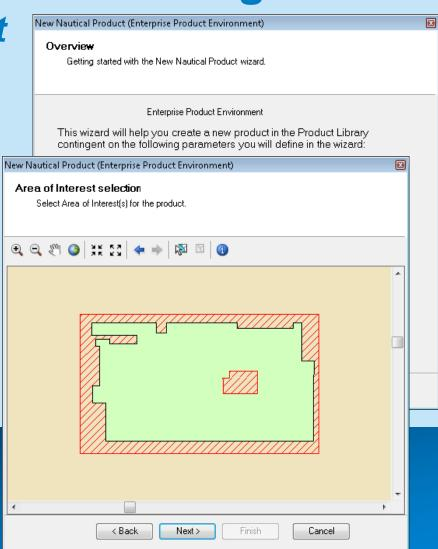
- Framework within ArcGIS for effective management of products and associated metadata.
- Products managed internally through "Check-in/out" process
- Symbology, validation rules, conditions stored centrally
- Multiuser access

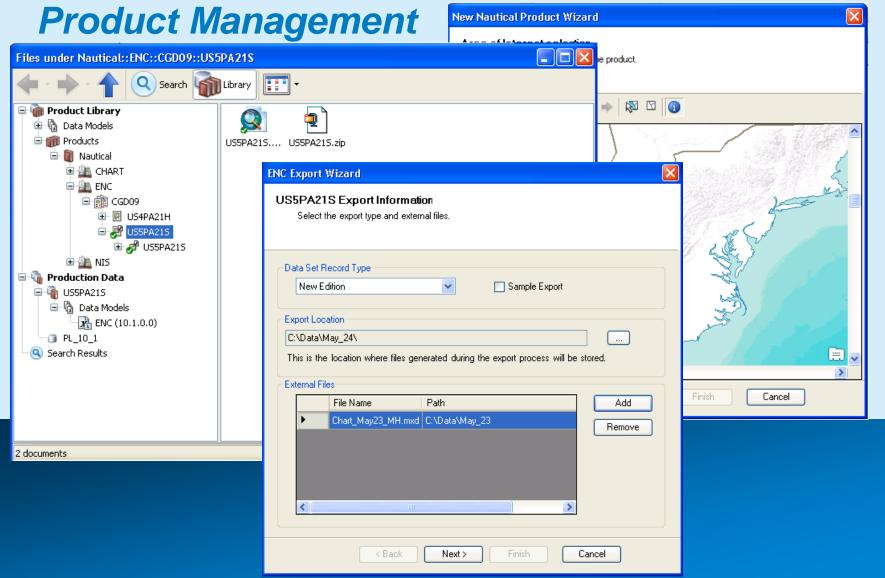




Product Management

- New Metadata engine for traditional and S-57 charts
- Create Product Wizard
 - Faster product creation
 - Integrated with metadata
- Export Product Wizard
- PDF Publisher





ArcGIS for Maritime: Charting Editing

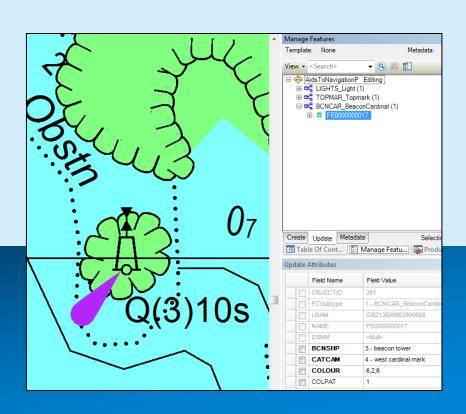
Feature Manager

- Efficiently manage features while editing
- Symbolized favorites (Templates)
- Integrated with Product Library
- Use of construction tools
- Integrated metadata

Field display

Validation rules

Metadata configuration



Workflow Management



ArcGIS for Maritime: Charting Workflow Management

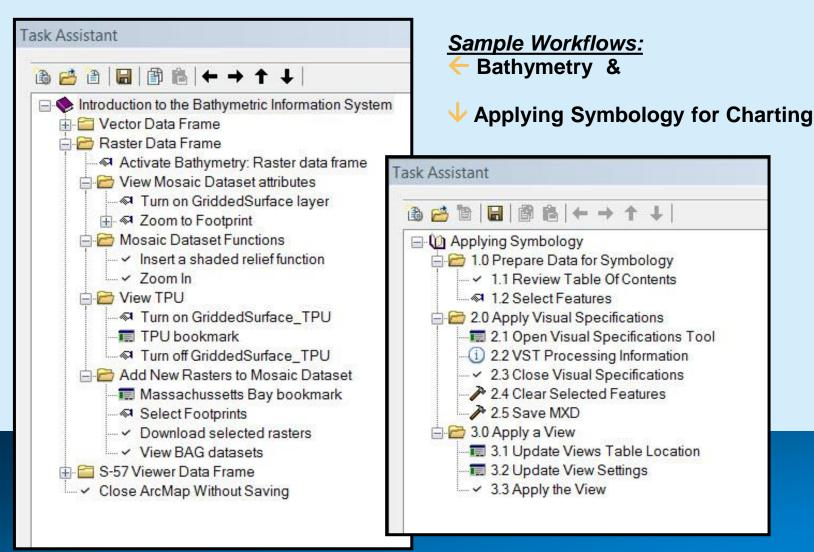
Workflow Manager Extension

- Bundled with ArcGIS for Maritime
- Equipped for the enterprise (Server enabled)
- Build standardized workflows
- Assign, share and monitor jobs

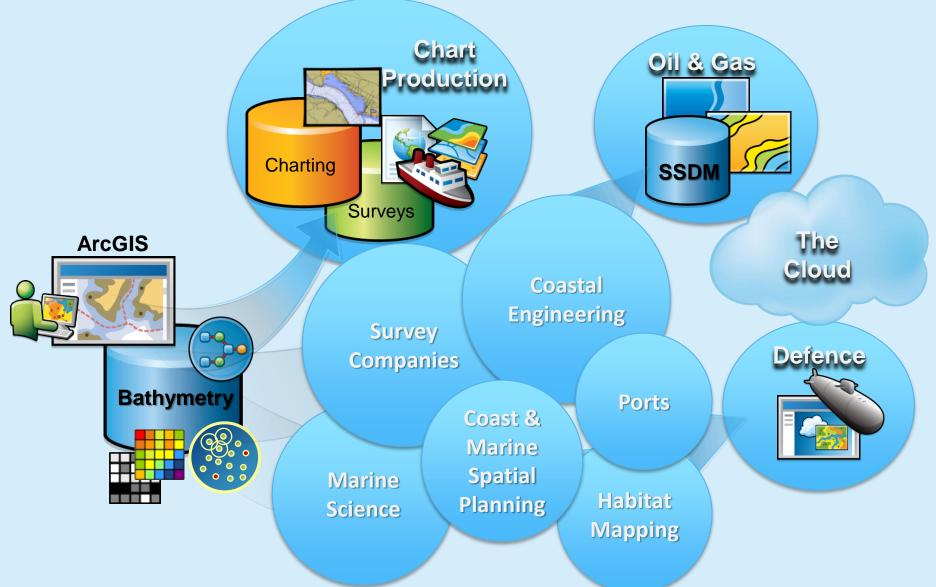
Task Assistant Manager

- Bundled with ArcGIS for Maritime
- Deployable through centralized location or locally
- Build detailed workflow steps (akin to SOPs)
- Start/stop, pass to other users and chart progress

Task Assistant Workflows



From GIS to anywhere...



Thank you.

Rafael Ponce rponce@esri.com

