

Login	
Username	
Password	
	Login
	Login

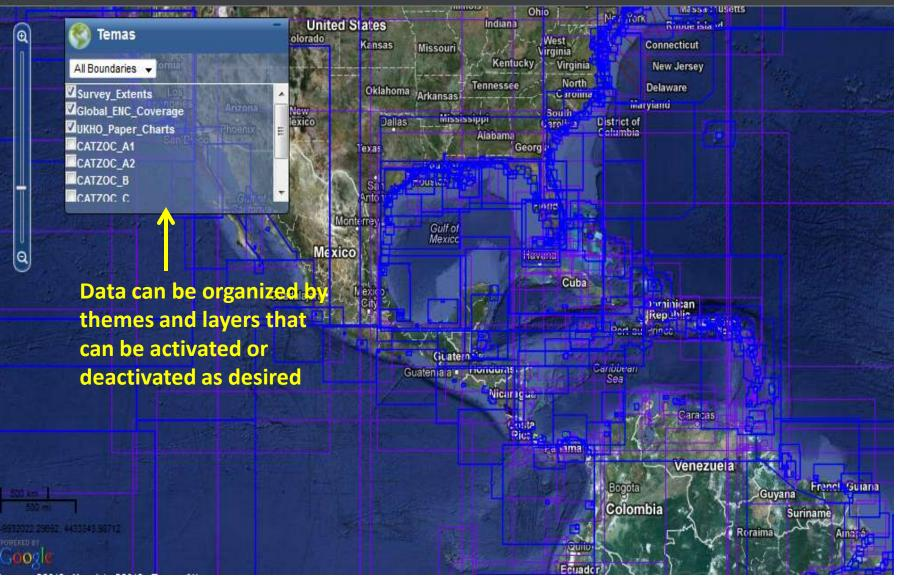
Forgot your password?

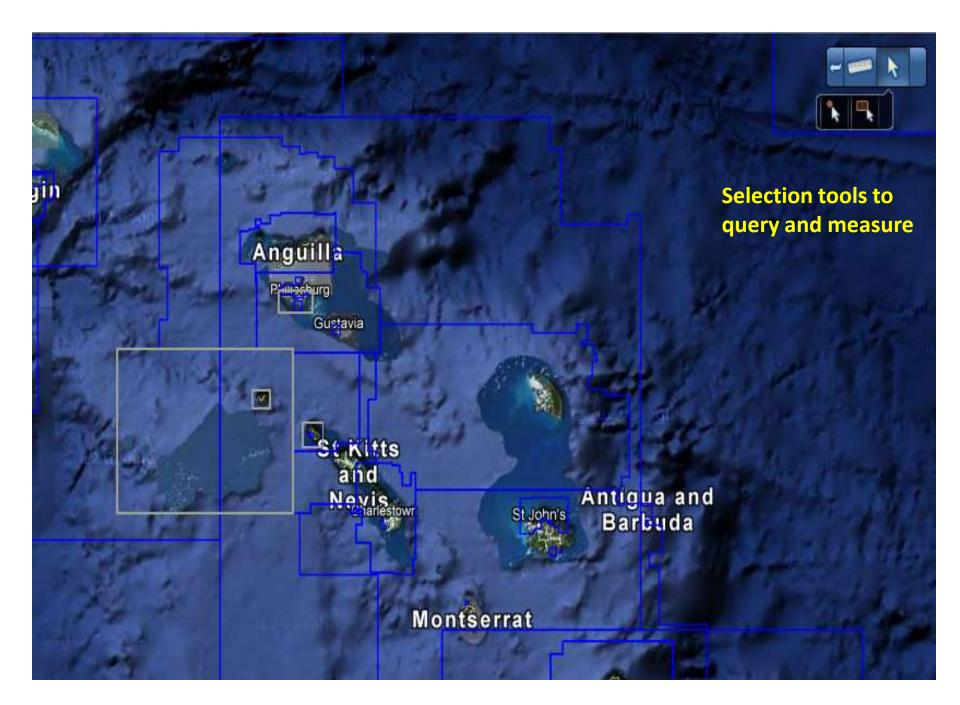
Data can be stored safely behind an authentication protocol



International Hydrographic Organization MesoAmerican-Caribbean Sea Hydrographic Commission

🚽 Imprima | Enlace | Información de la carta







Batimetria

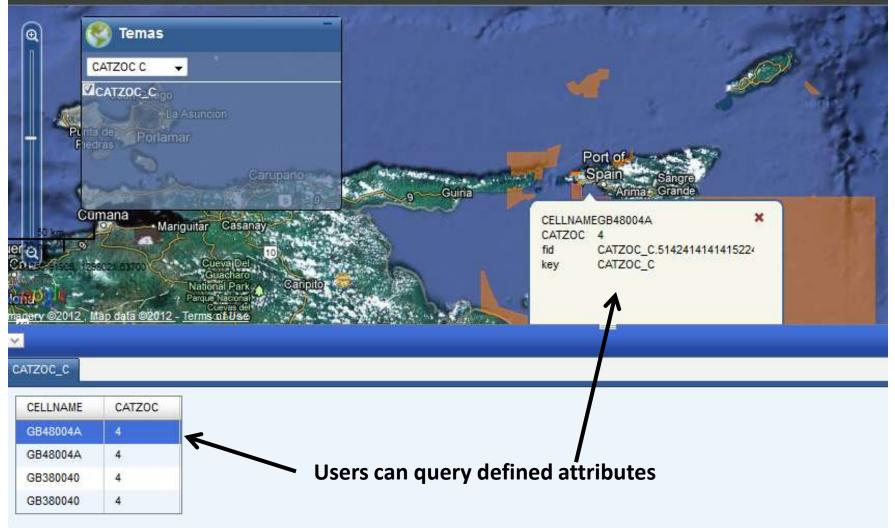
Х	Y	Depth		
-63.50108	17.40787	-2 <mark>4.7</mark> 15		
-63.50108	17.40805	-24.707		
-63.50108	17.40823	-24.707		
-63.50108	17.40841	-24.708		
-63.50108	17.40697	-24.650		
-63.50108	17.40859	-24.708		
-63.50108	17.40715	-24.650		
-63.50108	17.40877	-24.711		

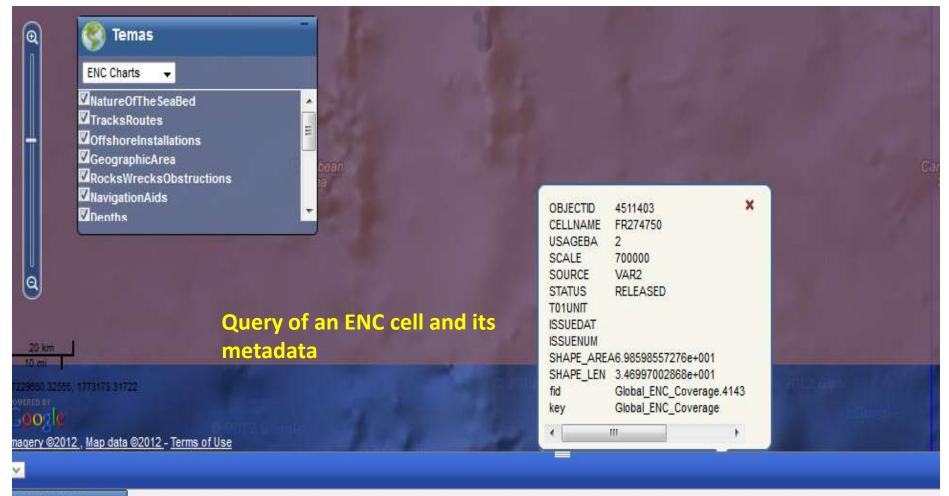
Bathymetry query



International Hydrographic Organization MesoAmerican-Caribbean Sea Hydrographic Commission

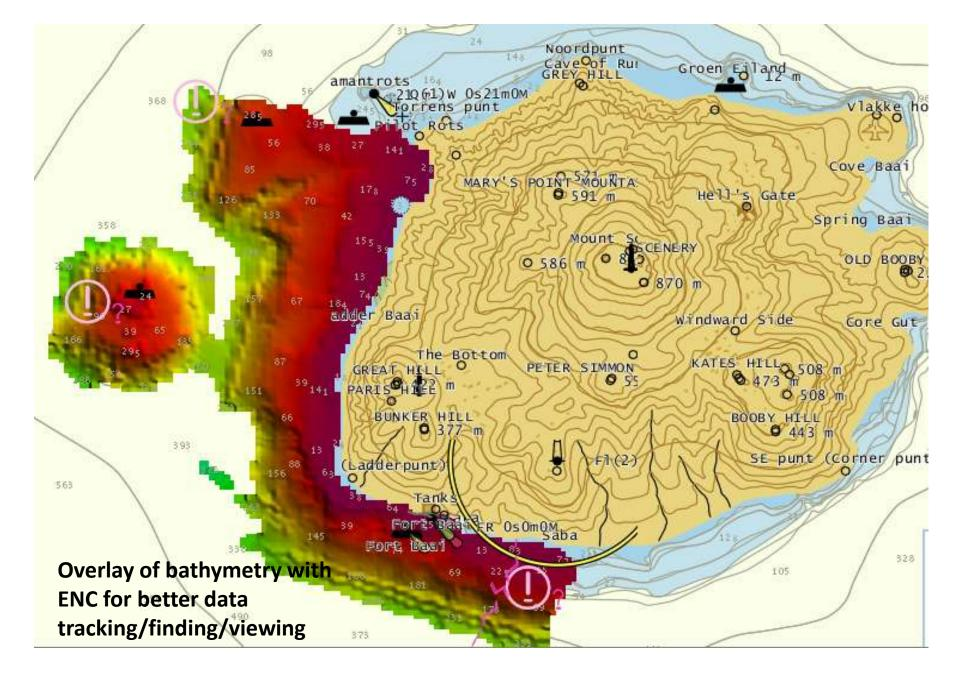
Imprima | Enlace | Información de la carta





Global_ENC_Coverage

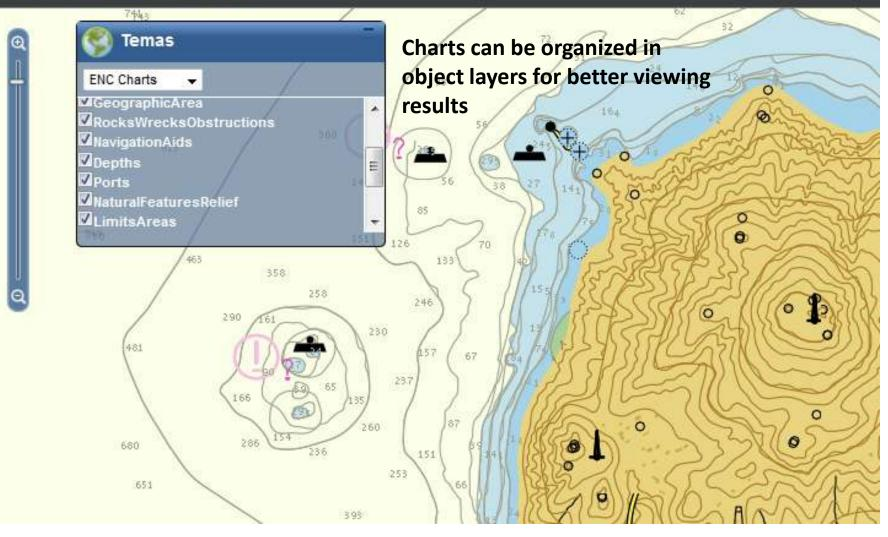
OBJECTID	CELLNAME	USAGEBA	SCALE	SOURCE	STATUS	T01UNIT	ISSUEDAT	ISSUENUM	SHAPE_AREA	SHAPE_LEN
4511403	FR274750	2	700000	VAR2	RELEASED				6.98598557276e+001	3.46997002868e+001
4511760	GB104402	1	1500000	VAR2	RELEASED				3.03441581444e+002	8.62094592027e+001
4511425	FR353010	3	301202	VAR2	RELEASED				5.12303723905e+000	1.02735000143e+001
4511557	FR474710	4	45000	VAR2	RELEASED				2.05518063444e-001	2.04713694223e+000



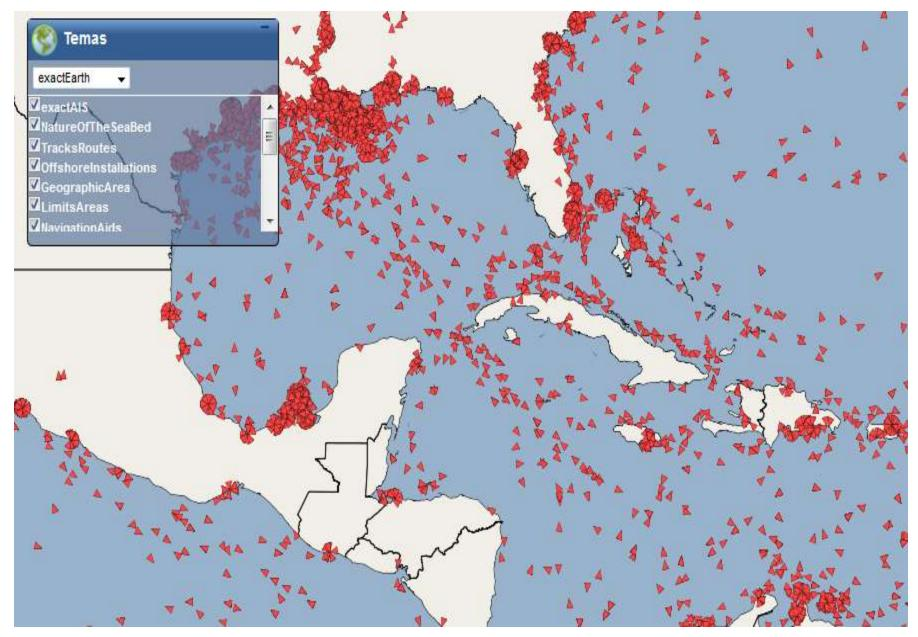


International Hydrographic Organization MesoAmerican-Caribbean Sea Hydrographic Commission

Imprima | Enlace | Información de la carta



Crowd Source Bathymetry tracks



AIS data display