

Hydrographic Commission Featured Content



This is the Marine SDI of the Commission

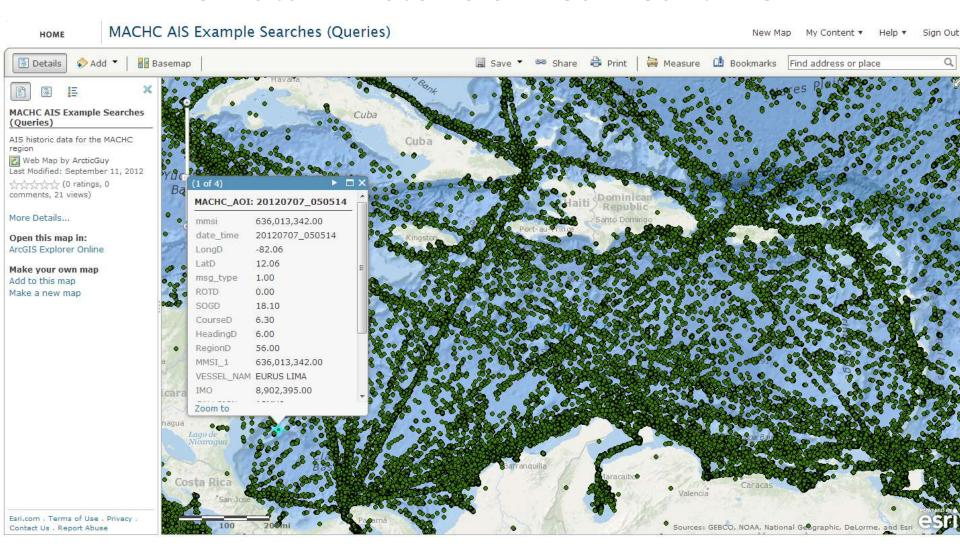
Make a Map »

Create a map that can be viewed in a browser, desktop or mobile device. Share it on a blog, via email, or embed it in a website.

ArcGIS Online for Developers »

Build custom web and mobile applications that incorporate your maps and data.

AIS Data – Historic or near real time



GALLERY

MAP

GROUPS

MY CONTENT

Find maps, applications and more... Q



Hydrographic Commission Featured Content

Maps Web Apps Mobile Apps



MACHC_ ENC



Ocean Basemap



Survey Areas



CATZOC



MultipurposeMarineCadastre



GOM_Layers



MACHC AIS Example Searches





Survey Areas

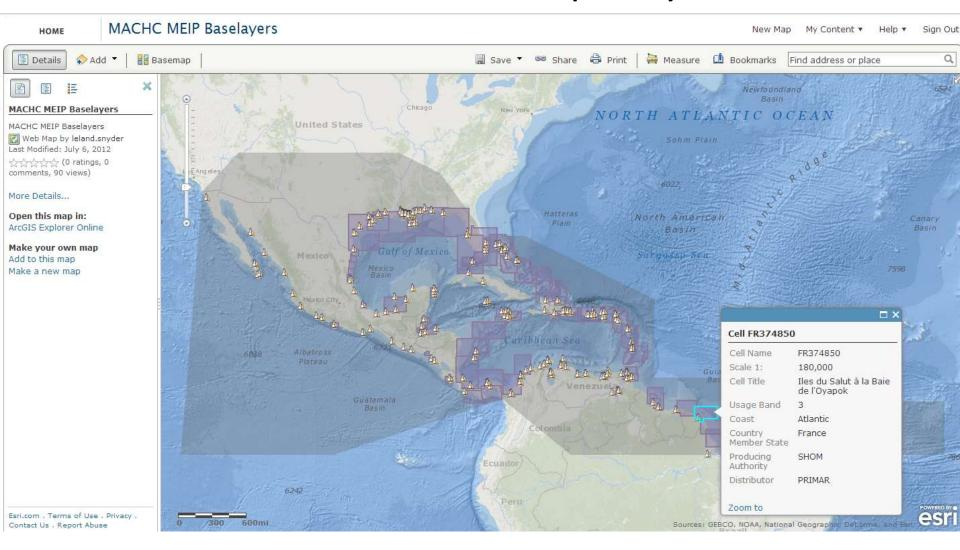
Find...

The most viewed items in the organization

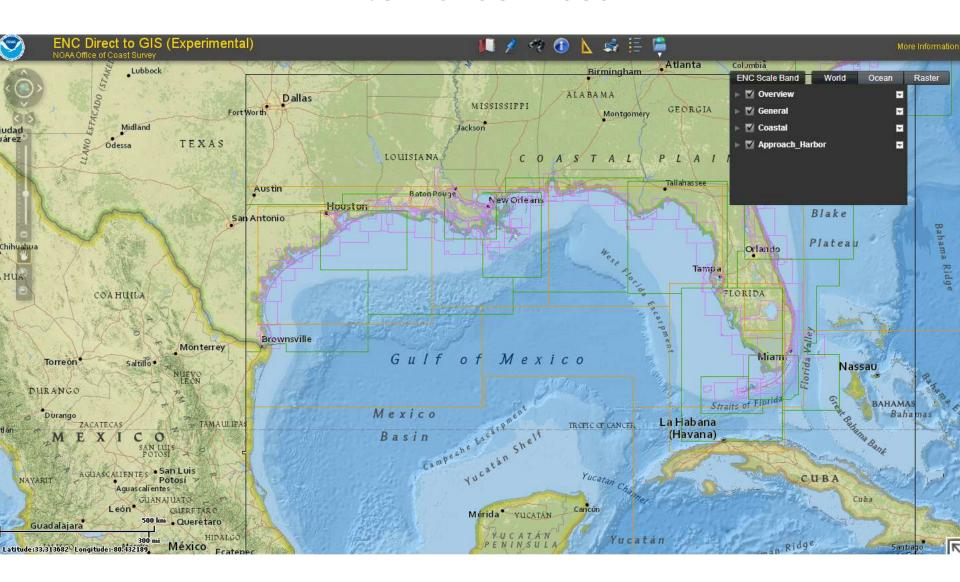
Items recently added by the organization's users

The organization's groups

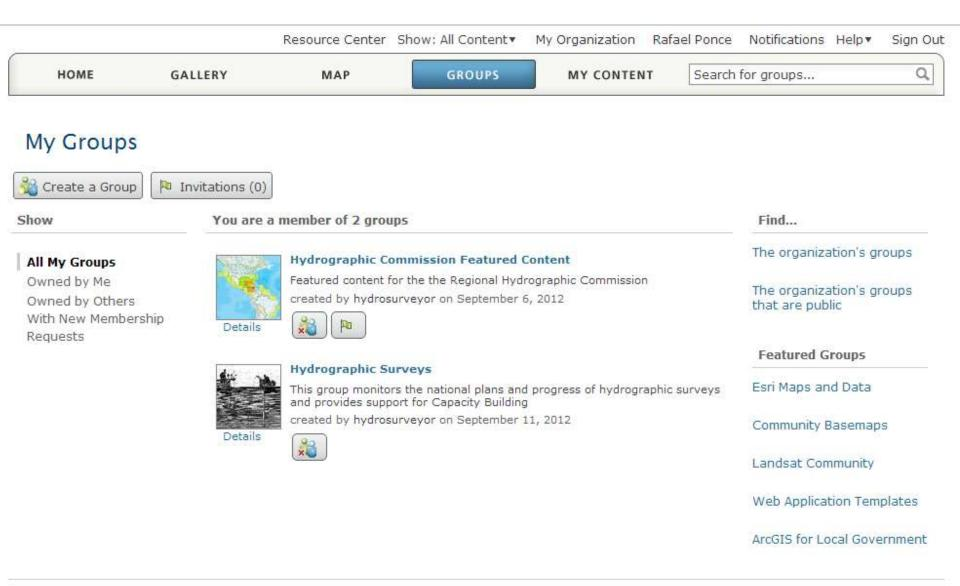
Combination of multiple layers



External services



Groups creation and management



HOME GALLERY

MAP

GROUPS

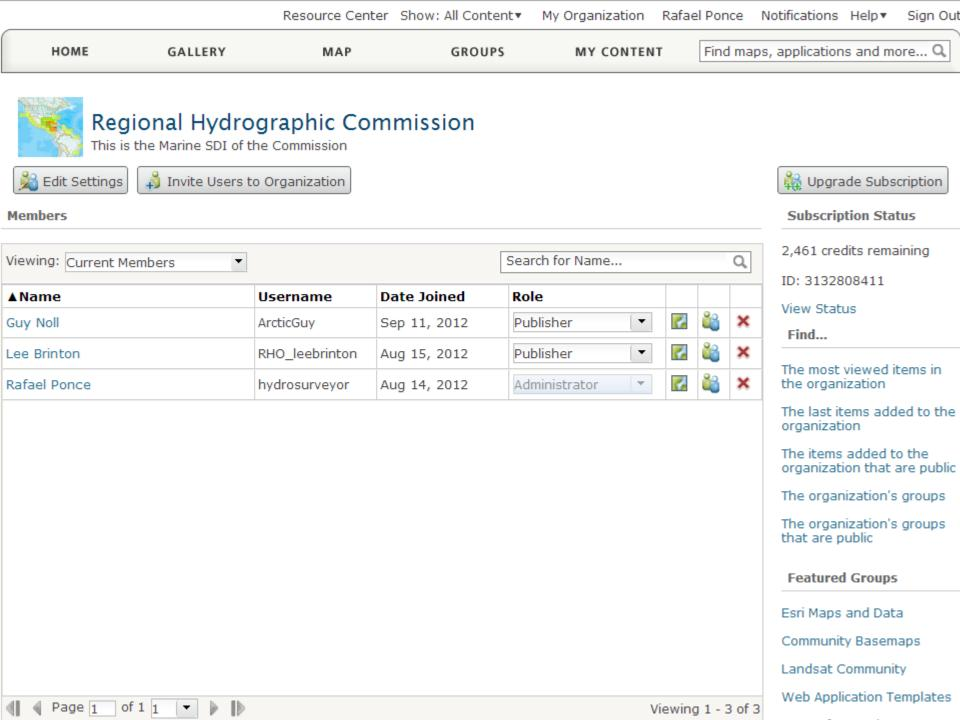
MY CONTENT

Find maps, applications and more...Q



My Content

New Delete	4	Add	Item Create Map 🖺 Share	× Delete	Move To ▼	Publish 🚨	Change Owner	
— 📂 hydrosurveyor			▲Title	Туре	Modified	Shared	Size	
		6	Bathymetry and Digital Elevation Models	Web Mapping Application	Sep 11, 2012	Group	1 KB	
		6	Buoys viewer in the Caribbean	Web Mapping Application	Nov 20, 2012	Not Shared	1 KB	
		\rightarrow	CARIS Web Map Service	WMS	Sep 13, 2012	Organization	1 KB	
		6	ENC Direct to GIS	Web Mapping Application	OCL 2, 2012	Group	1 KB	
			Flooding analysis	Web Mapping Application	Sep 27, 2012	Everyone	1 KB	
			Global Active Natural Hazards	Web Mapping Application	Sep 7, 2012	Organization	1 KB	
			Global ENC Coverage	Shapefile	Sep 6, 2012	Organization	3 MB	Ξ
		\rightarrow	Global ENC Coverage	Feature Service	Sep 6, 2012	Organization	3 MB	
		6	HELCOM Survey	Web Mapping Application	Oct 4, 2012	Not Shared	1 KB	
		6	MACHC Route and ENC coevrage analysis	Web Mapping Application	Sep 25, 2012	Group	1 KB	
			MACHC Route and ENC coverage analysis	Web Map	Sep 25, 2012	Organization	16 KB	
		\rightarrow	MACHC_AIS Layer	Map Service	Sep 4, 2012	Not Shared	1 KB	
			MACHC_AIS_Example	Web Map	Sep 4, 2012	Organization	4 KB	
		7	MACHC_NL_BathyData	Web Map	Nov 16, 2012	Not Shared	4 KB	
			MACHC_NL_ENCs	Web Map	Nov 16, 2012	Not Shared	1 KB	
			NOAA nowCOAST service	Web Mapping Application	Sep 6, 2012	Everyone	1 KB	
		_		Fastura				T



HOME GALLERY MAP GROUPS MY CONTENT Find maps, applications and more. Q

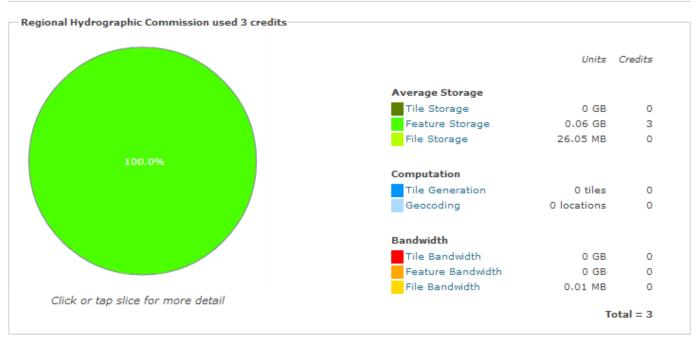



Regional Hydrographic Commission

Organization created on: Aug 14, 2012; expires on: Aug 15, 2013 Members: 3 of 5 2,461 credits remaining

Learn more about the statistics on this page

Show statistics for Last 30 days





ArcGIS

GALLERY

MAP

GROUPS

MY CONTENT

caribbean sea

Search Results

Many online resources ready to consume

Relevance Title Owner Rating Views Date

Show

All Results

Maps

Applications

Tools

Related Searches

Find items published by Esri related to "caribbean sea"

Find groups related to "caribbean sea"

28 results

Open v

Oil and Gas Pipelines for the Wider Caribbean Region

This dataset depicts all pipelines for countries bordering the Gulf of Mexico and Caribbean Sea and the islands of the Caribbean Sea from the VMAP Level 0 database. VMAP Level 0 is a comprehensive 1:1,000,000 scale vector basemap of the world.

Layer Package by consbio Last Modified: May 11, 2011

(Data Basin Dataset)

AAAA (0 ratings, 0 comments, 214 downloads)



Details

Open ▼ Details

Relative sediment delivery at the river mouth for watersheds draining into the Caribbean Sea and Gulf of Mexico (combined) (Data Basin Dataset)

An indicator of relative sediment delivery at the river mouth for each of over 3,000 watersheds draining into the Caribbean Sea and Gulf of Mexico.

Layer Package by consbio Last Modified: May 11, 2011

(0 ratings, 0 comments, 16 downloads)



Relative sediment delivery at the river mouth for watersheds draining into the Caribbean Sea and Gulf of Mexico (combined) (Data Basin Dataset)

An indicator of relative sediment delivery at the river mouth for each of over 3,000 watersheds draining into the Caribbean Sea and Gulf of Mexico.

Layer Package by WorldResourcesInstitute Last Modified: June 8, 2011

More Information

What types of items can I find here?

a

Advanced search options

Finding layer packages and other ArcGIS desktop content.