

MESOAMERICAN & CARIBBEAN SEA HYDROGRAPHIC COMMISSION (MACHC) XXV Meeting, Manzanillo, Colima, Mexico, 10-13 December 2014

NATIONAL REPORT

GUATEMALA

Maritime Affairs Directorship Ministry of Defense



Hydrographic Office / Service:

- •Maritime Affair's Direcotrship Ministry of Defense
- Maritime Authority of Guatemala

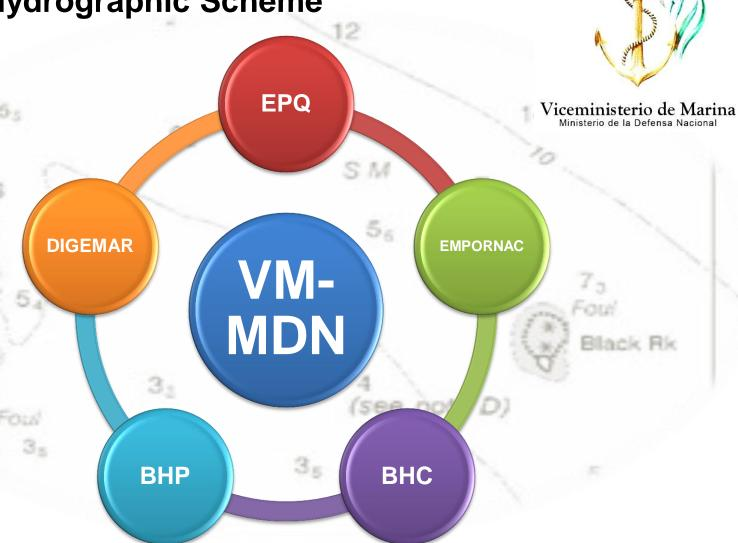








National Hydrographic Scheme

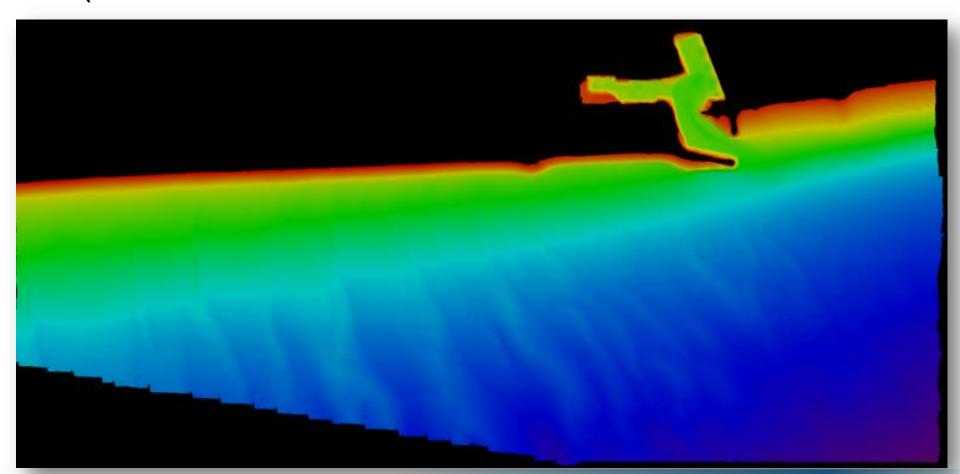




Hydrographic Surveys

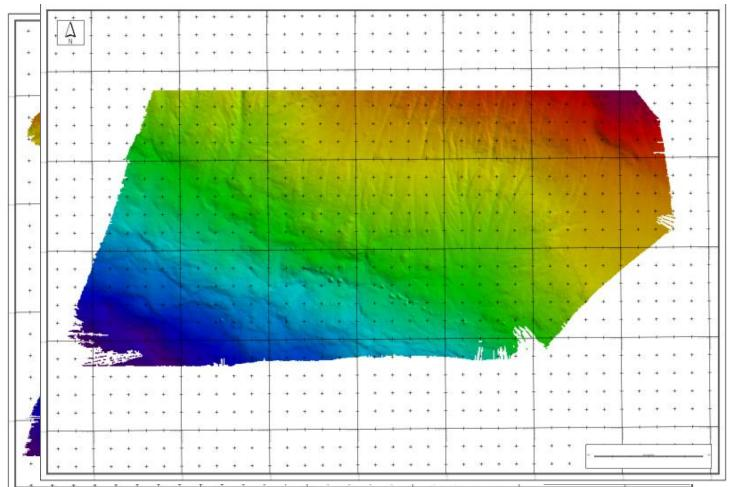
Pacific Coast:

(Approaches to Port Quetzal, docking, shelter and mooring areas)





• RRS James Cook (JC097) Jan-Feb 2014





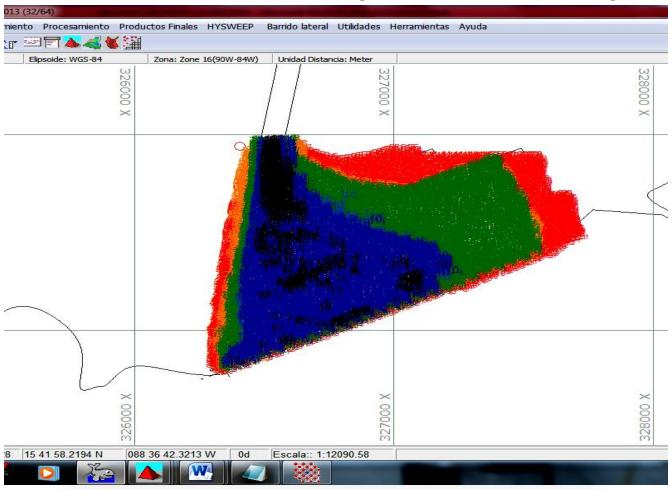






Caribbean Coast:

(Approaches to Port Quetzal, docking, shelter and mooring areas)





Lake Atitlán:

Area: 541 km², Max Depth: 327.53 mt, Volume: ~25 km³















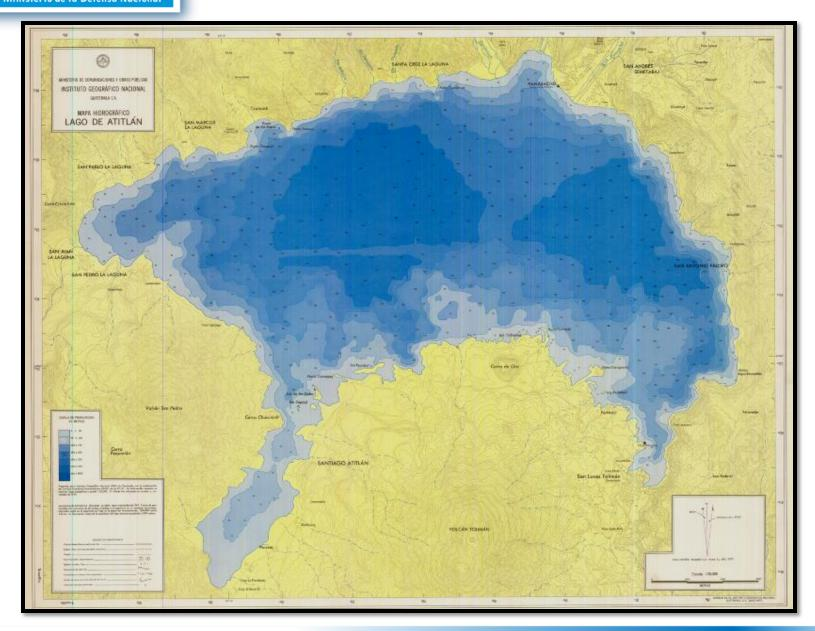




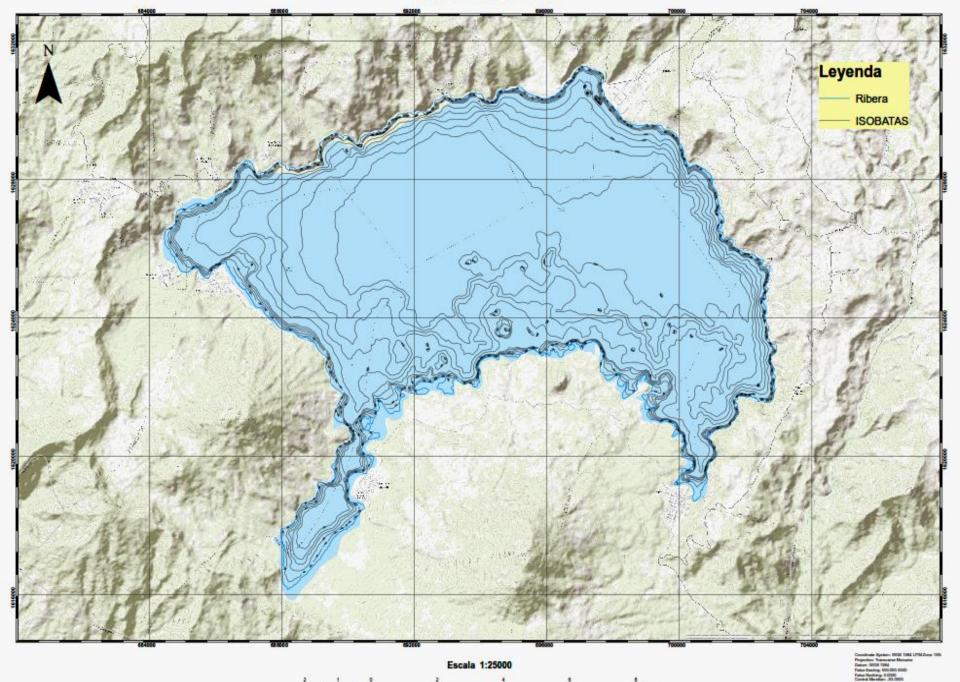




Ministerio de la Defensa Nacional



LAGO ATITLÁN





Capacity Building

Training needed in the fields of:
 Hydrography, Cartography & Oceanography.

Training received:

Caris Workshop (17-21 Nov, sponsored PAIGH)
Basic Hydrographic Survey (Sep-Oct Nicaragua)



Oceanographic Activities:

JC097 & Lake Atitlan Observations CTD, SVP, pH, ORP, measurements were collected.







