

MACHC20 Santo Domingo, Dominican Republic 2-6 December 2019

On the Future of the Paper Nautical Chart

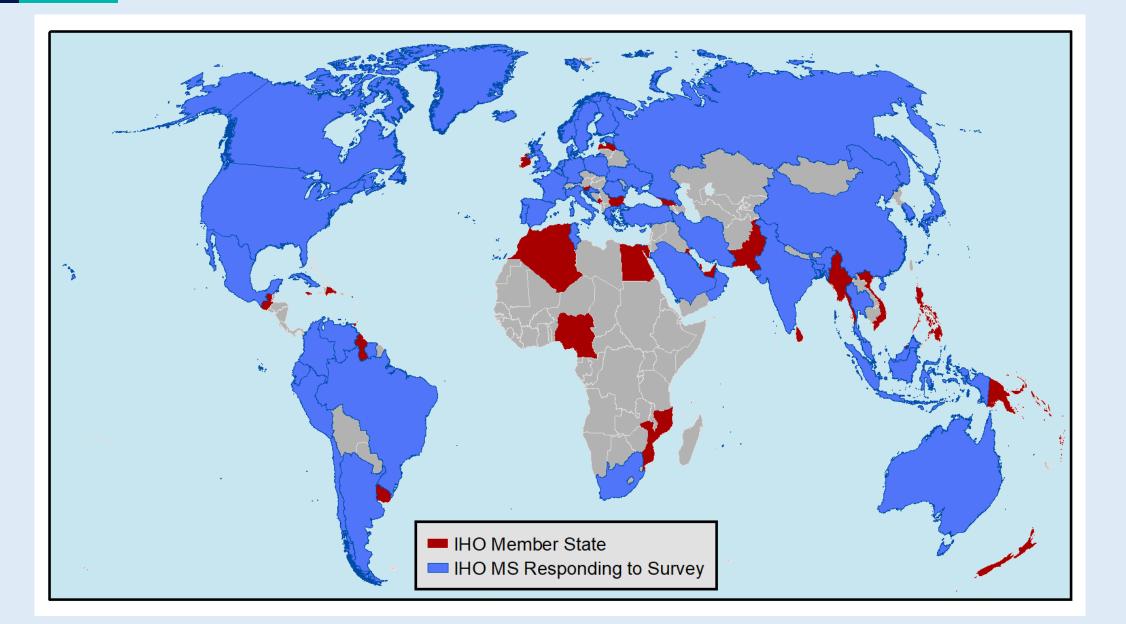
based on reports submitted to the Nautical Cartography Working Group NCWG5, Stockholm, Sweden, 5-8 November 2019



Survey of IHO Member States on the future of nautical paper charts



IHO IHO MEMBER STATES RESPONDING TO THE SURVEY





IHO

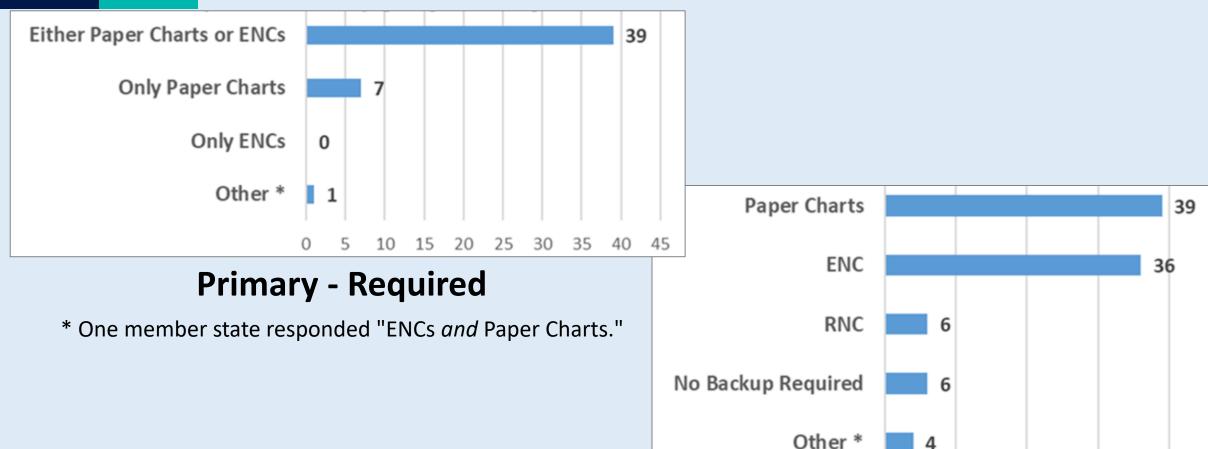
52 IHO MEMBER STATES RESPONDED TO SURVEY

Argentina	Ecuador	Korea (Rep of)	Saudi Arabia ^[2]
Australia	Estonia	Malaysia	Singapore
Bahrain	Denmark ^[1]	Malta	South Africa
Bangladesh	Finland	Mauritius	Spain
Belgium	France	Mexico	Suriname
Brazil	Germany	Netherlands	Sweden
Canada	Greece	Norway	Thailand
Chile	Iceland	Oman	Tunisia
China ^[1]	India	Peru	Turkey
Colombia	Indonesia	Poland	Ukraine
Croatia	Iran	Portugal	United Kingdom
Cuba	Italy	Romania	United States
Cyprus	Japan	Russian Federation	Venezuela

[1] Survey responses from China and Denmark were received too late to incorporate into report to NCWG-5.[2] Saudi Arabia responded to IHO Circular Letter 29/2019, but abstained from submitting a survey questionnaire.



IHO **CARRIAGE REQUIREMENTS FOR DOMESTIC VOYAGES**

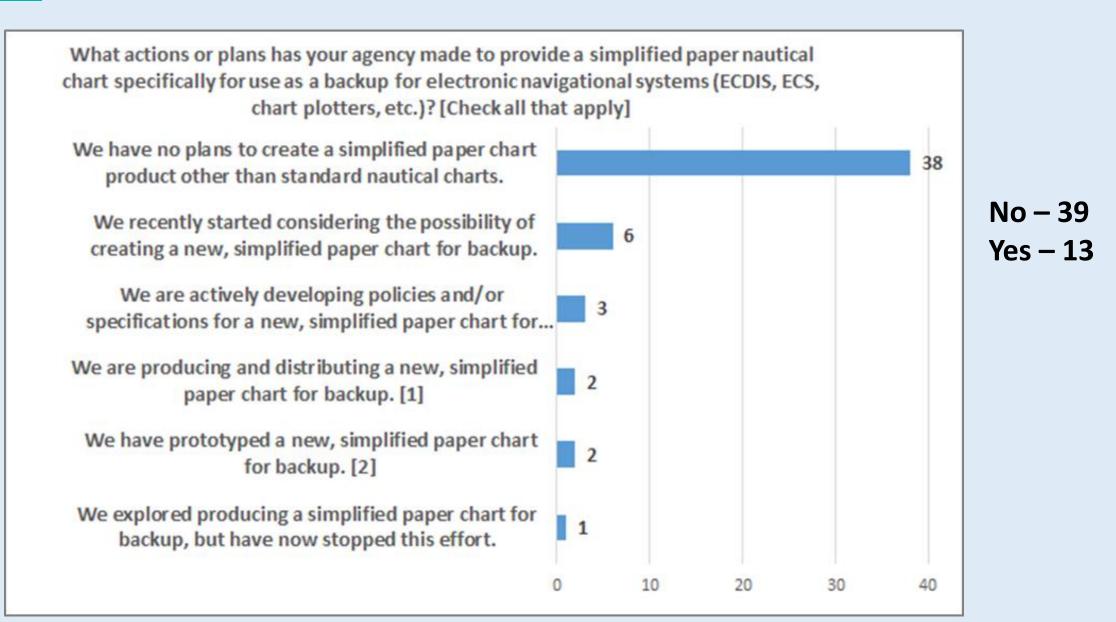


Backup – Allowed * Four member states responded "Other"

and referred to ECDIS or ECS usage.

іно

PLANS FOR DEVELOPING SIMPLIFIED PAPER CHART AS BACKUP FOR ELECTRONIC SYSTEMS





IHO SINGLE PRODUCTION DATABASE FOR BOTH PAPER - ENC

Is your agency using, or moving toward the use of, a single production database that stores data to maintain both ENC and paper charts? [Check closest answer]

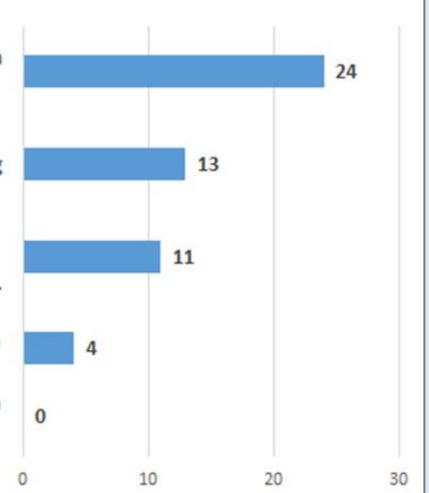
Have or are moving toward a single database Our ENC and paper charts are produced from a single database.

Our ENC and paper charts are produced from separate databases, but we are actively migrating toward use of a single production database.

Our ENC and paper charts are produced from separate databases, but we are considering a move toward use of a single production database.

Other *

Our ENC and paper charts are produced from separate databases.



IHO USE S-57 ENCODED DATA TO PRODUCE S-4 SYMBOLS ON RASTER CHARTS

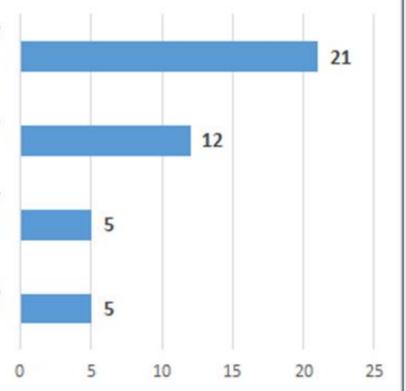
Is your agency using S-57 encoded data to produce S-4 based symbolization on raster chart products? (Ref FPNC 2.4.b) [Check the closest answer]

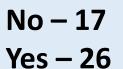
Yes. The symbolization of raster charts nearly automated, but some manual "finishing" is required to completely symbolize the chart.

No. Our raster charts are not created from S-57 encoded data.

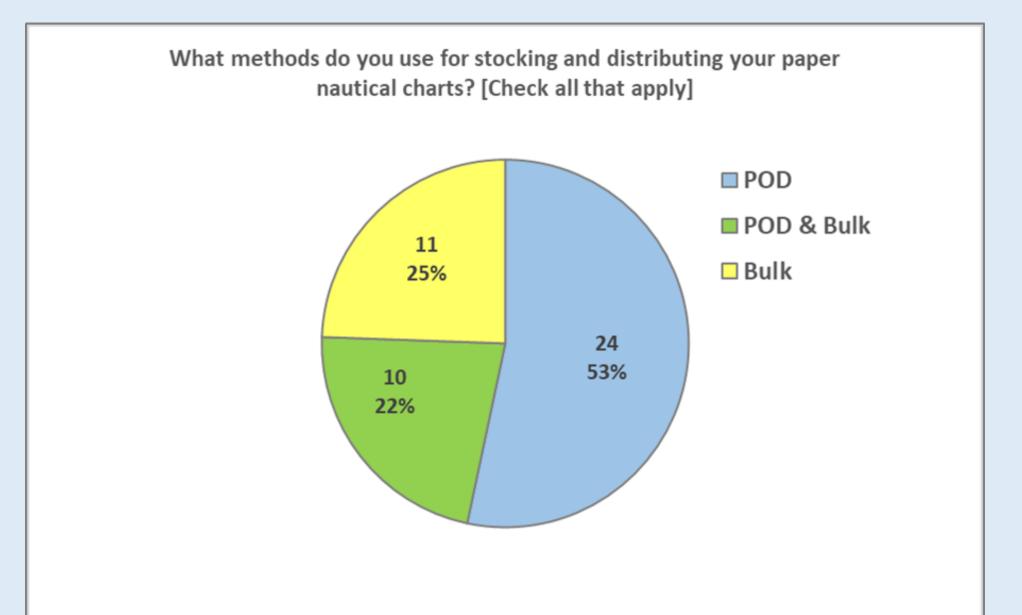
No. We use S-57 encoded data to create raster charts, but raster symbolization is generated from additional (non-S-57) attribution.

Yes. The symbolization of raster charts totally automated.

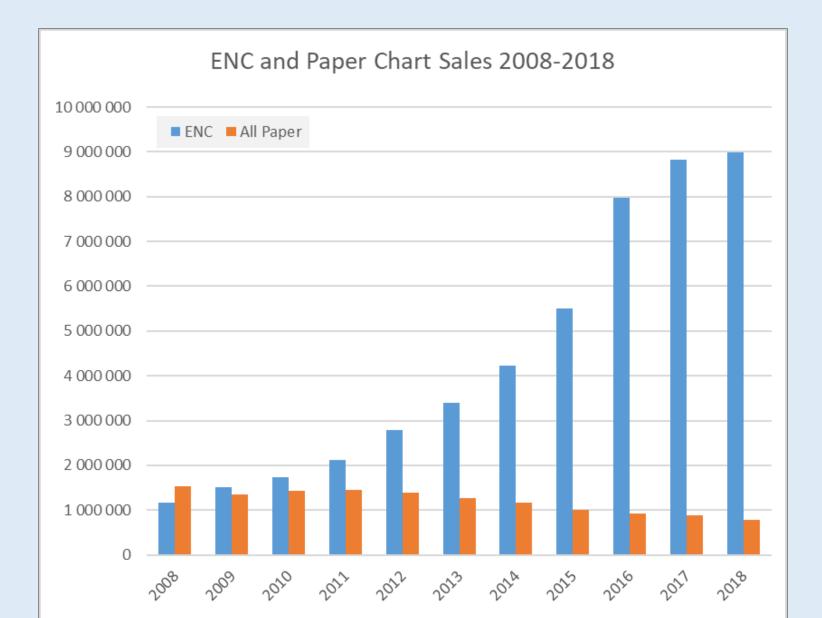




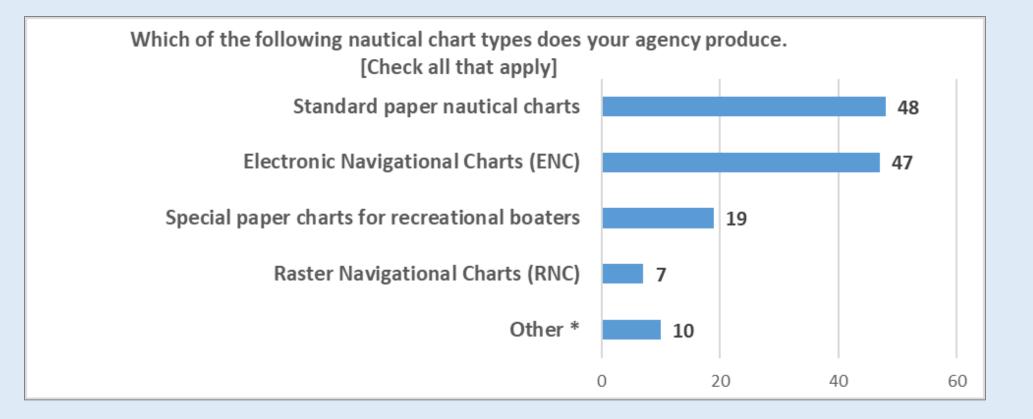
IHO PAPER CHART DISTRIBUTION METHOD BY AGENCY



IHO ENC AND PAPER CHART SALES COMPARED



IHO TYPES OF NAUTICAL CHARTS BEING PRODUCED





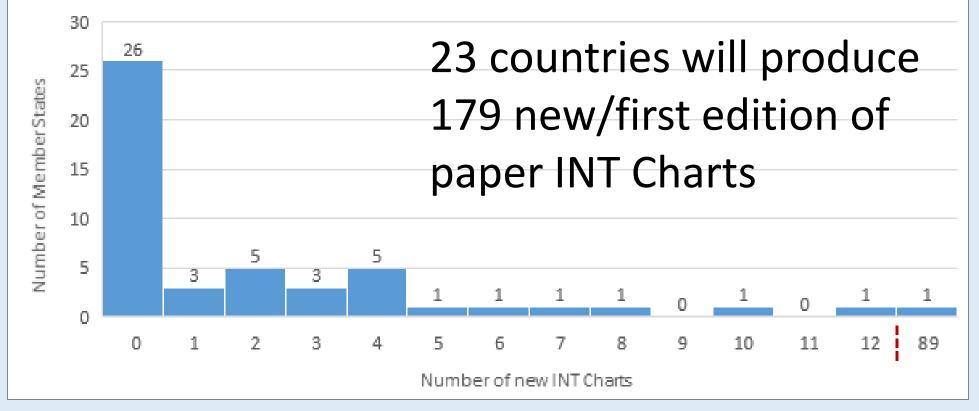
Inland ENC Harmonization Group reports that

55 629 km of iENC coverage has been produced by the countries listed below.

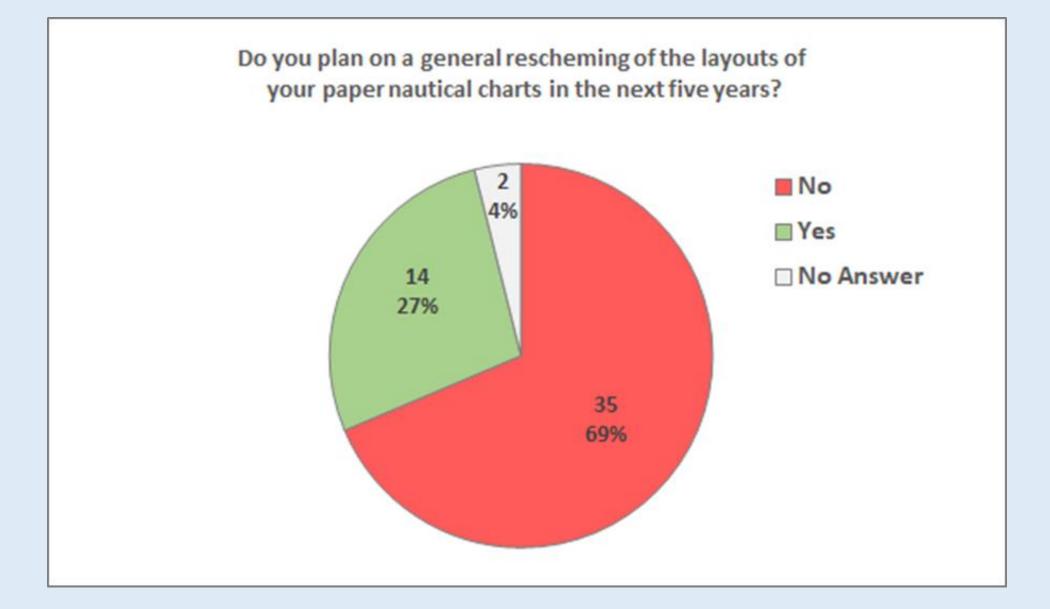
Australia	France	Russian
Belgium	Germany	Federation
Brazil	Hungary	Serbia
Bulgaria	Luxembourg	Slovakia
China	Netherlands	Switzerland
Croatia	Poland	Ukraine
Czech Republic	Romania	United States



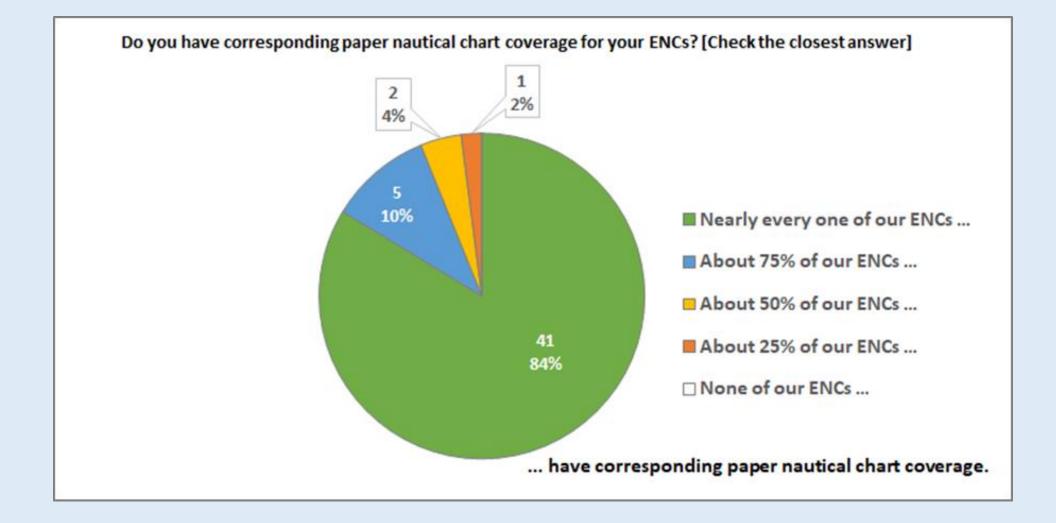
How many new (first edition) paper INT charts does your agency expect to create in the next three years?




IHO PLANS TO RESCHEME PAPER/RASTER CHARTS



IHO CORRESPONDING PAPER CHART COVERAGE

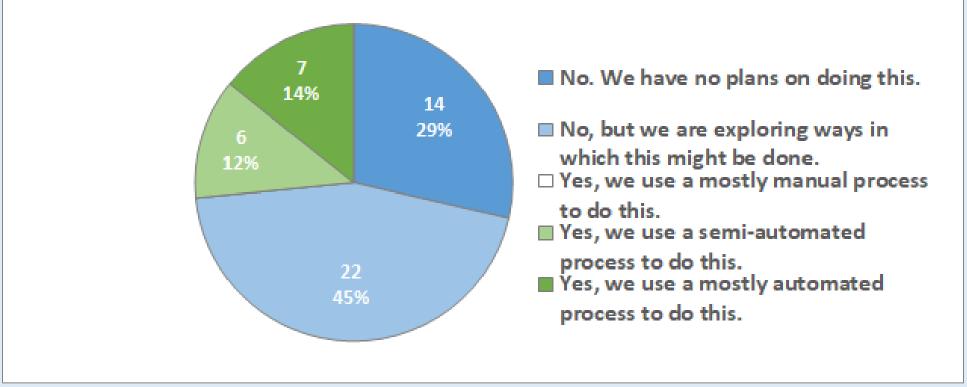


IHO PRODUCTS CREATED FOR NEW COVERAGE



IHO PAPER CHARTS DIRECTLY FROM ENC DATA

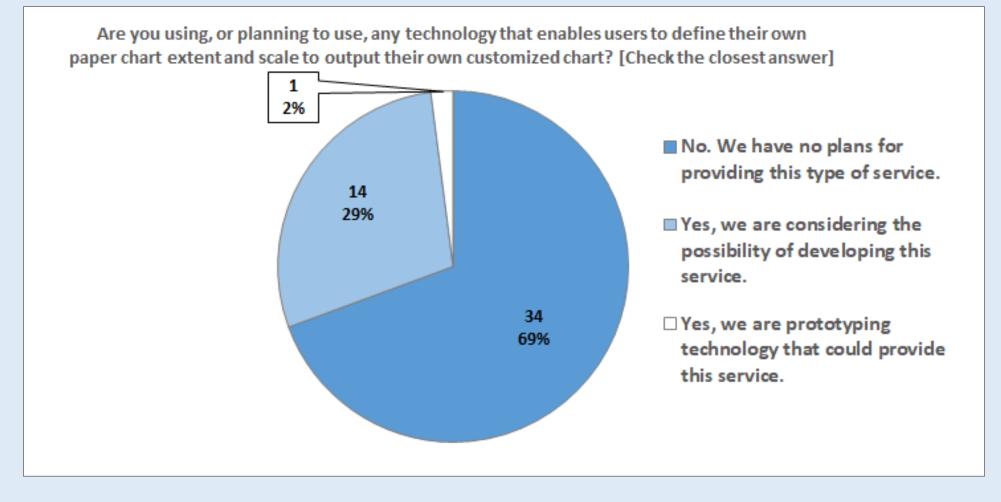
Are you using or planning to use any technology that would print paper charts directly from ENC data? [Check the closest answer]



29% – No 71% – Yes, in some manner or considering doing so



IHO CUSTOMIZED CHARTS



69% – No 31% – Considering the option or already doing so.



Report of the team on Finalizing the Future of the Paper Nautical Chart

The final report will be submitted to HSSC12 in May 2020



<u>Possible</u> recommendations for activities to be undertaken by NCWG:

1. <u>S-4 Portrayal Catalogue</u> - Implement standard S-4 symbology in an S-100 Portrayal Catalogue for raster paper/charts

2. <u>Freezing S-4</u> and the S-4 based portions of national INT1 and Chart 1 documents, so that future NCWG efforts can focus exclusively on enhancing the portrayal of S-57 and S-101 ENCs and other S-100 based products.



IHO PERCEPTION OF IMPACTS OF A PAPERLESS WORLD

Possible recommendations for activities to be undertaken by NCWG:

- 3. <u>Enhance ECDIS Portrayal of ENC</u> for both S-57 and S-101 and help facilitate ways to make the current and <u>future display of ENCs</u> <u>as acceptable to mariners as the presentation on paper charts</u>.
- 4. <u>Raster from ENC</u> Develop a standard means of generating raster nautical charts from ENC data.
- 5. <u>Backup Chart Specification</u> Develop a specification for or general guidelines for a <u>simplified paper/raster chart</u> that would be suitable as a back-up for ECDIS and ECS.



IHO PERCEPTION OF IMPACTS OF A PAPERLESS WORLD

Possible recommendations for activities to be undertaken by NCWG:

6. <u>Chart on Demand / Custom Chart</u> – Coordinate efforts of various
HOs that are developing online "Chart on Demand" or bespoke
"Custom Chart" capabilities

7. INT Chart Production and Coordination – What, if any,

recommendations does NCWG want to make regarding the future of production or INT charts and coordination efforts related to INT charts or ENC within ICCWGs? Does it make sense to freeze INT Charts Schemes for instance. If yes, what is the impact on S-11?



Possible recommendations for activities to be undertaken by NCWG:

8. <u>Minimum Paper Chart Standard</u> - Develop a new "minimum" standard for Paper Chart Production derived from Chart Content Databases (also used for ENC Production), meeting functional requirements and regulatory obligations (SOLAS back-up for instance, but not only, national as well).



Food for thought



- What are your national needs as a producer?
- What do your customers and users need?
- What are the legal aspects?
- Why to change your national framework?
- What are the needs for international voyages?
- Why to participate in the discussions?







Thank you!