





ANTARCTIC

GENERAL BATHYMETRIC CHART OF THE OCEANS (GEBCO) an IHO-IOC Joint Project

8th ROPME Sea Area Hydrographic Commission (RSAHC) Meeting, Islamabad, Pakistan 18-20 February 2019





The General Bathymetric Chart of the Oceans (GEBCO)

(see www.gebco.net)

- Aims to provide the most authoritative, publicly-available bathymetric data sets for the world's oceans
- Operates under the joint auspices of the

What is GEBCO?

- International Hydrographic Organization (IHO), and
- Intergovernmental Oceanographic Commission (IOC) of UNESCO
- First GEBCO paper chart series initiated in 1903
- Forum for Future Ocean Floor Mapping (June 2016): www.iho.int/mtg_docs/com_wg/GEBCO/FOFF/index.html



GEBCO Project organisational structure

- GEBCO is led by a Guiding Committee consisting of five IHO-appointed members; five IOC-appointed members; Sub-committee Chairs and the Director of the IHO-DCDB
- It has 4 sub-committees and a number of working groups:
 - Sub-Committee on Undersea Feature Names (SCUFN)
 - Technical Sub-Committee on Ocean Mapping (TSCOM)
 - Sub-Committee on Regional Undersea Mapping (SCRUM)
 - Sub-Committee on Communications, Outreach and Public Engagement (SCOPE)
 - IHO-IOC GEBCO Cook Book

www.gebco.net/about_us/committees_and_groups/



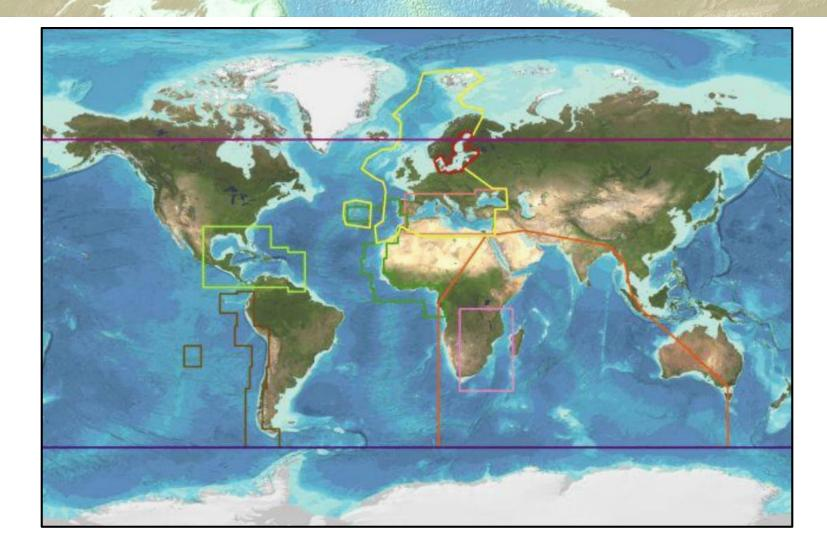


Cultural Organization





Regional mapping projects



Bat/

Oceanographic Commission

ucational, Scientific and Cultural Organization



GEBCO products

Our bathymetric data sets and products:

- Global gridded bathymetric data set (30 arc-second interval)
- GEBCO Gazetteer of Undersea Feature Names
- GEBCO Digital Atlas
- Grid viewing software
- Printable maps
- Web Map Service (WMS)
- IHO-IOC GEBCO Cook Book

www.gebco.net/data_and_products/



GEBCO products: global bathymetric grid

The GEBCO Grid is a global terrain model at 30 arc-second intervals:

- Largely based on a database of ship-track soundings with interpolation between soundings guided by satellite-derived gravity data
- Includes regional grids which may be based on different interpolation models



• Accompanied by a Source Identifier Grid showing which cells are based on soundings or existing grids and which are interpolated

GEBCO's grids are made available for non-navigational purposes:

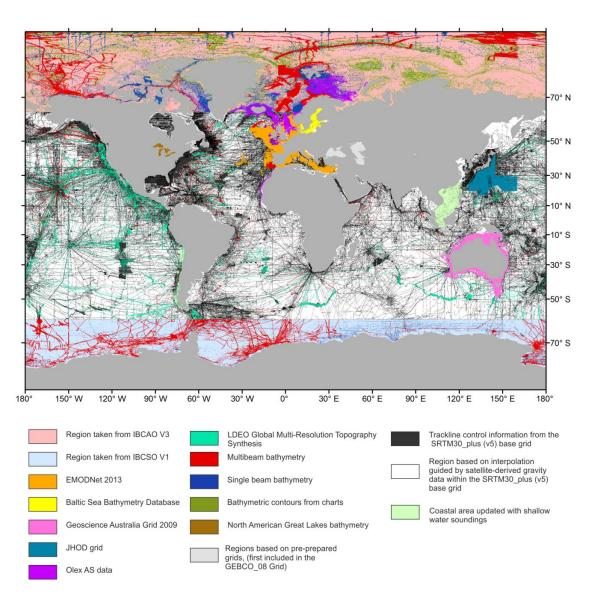
www.gebco.net/data_and_products/gridded_bathymetry_data/



GEBCO products: Source Identifier Grid

The GEBCO Source Identifier (SID) Grid:

Shows the source of depth value in each grid cell, *i.e.* if it is based on track-line data; pre-existing grids or if it is based on interpolation



Scientific and

Cultural Organization

ceanographic

Commission



Filling the data gaps

- Raising awareness of the 'data gaps' to encourage data collection in these regions
- Encouraging organizations to make their bathymetric data sets easily discoverable and accessible, either directly or by contributing data to international publically-available databases such as the IHO Data Center for Digital Bathymetry (IHO-DCDB)
- Crowdsourced bathymetry (CSB) initiatives such as the IHO CSB Working Group
- GEBCO initiative to request shallow water bathymetry data extracted from Electronic Navigation Charts from the Hydrographic Community



Seabed 2030

Seabed 2030 is a global initiative to cooperatively work towards creating a high resolution complete map of the world's ocean floor by 2030.



-The **Nippon Foundation** is a private Japanese-based, non-profit <u>grant-making organization</u> with a mission based around philanthropic activities to pursue global <u>maritime development</u> and assistance for <u>humanitarian work</u>.

-The **General Bathymetric Chart of the Oceans (GEBCO)** organization operates under the joint auspices of the <u>International</u> <u>Hydrographic Organization</u> (IHO) and the <u>Intergovernmental Oceanographic Commission</u> (IOC) of UNESCO

Empower the world to *make policy decisions, use the ocean sustainably*, and *undertake scientific research* that is informed by a detailed understanding of the global ocean floor.

Only a small portion of the ocean has been mapped with direct measurement. ~ 50% of the world's coastal waters remain unsurveyed


As of GEBCO 2019 - only 6% of our global goal is met



What can depth information be used for?

- Nautical charts
- Oil and gas exploration
- Safety and storm surge/tsunami inundation models
- Ecosystem identification and management
- Emergency response
- Satellite verification models

- Coastal and Marine Spatial
 Planning
- Coastal Hazard Assessment
- Ocean Exploration
- Coastal Change Analysis
- Sea Level Rise Mitigation
- New Energy Siting
- Marine heritage







The UN Decade of Ocean Science for Sustainable Development (2021-2030)

CONSERVE AND SUSTAINABLY USE THE OCEANS, SEAS AND MARINE RESOURCES FOR SUSTAINABLE DEVELOPMENT

14 LIFE BELOW WATER

A Vision for the Decade

Develop scientific knowledge, build infrastructure and foster partnerships for a sustainable and healthy ocean







United Nations Intergovernmen Educational, Scientific and Oceanographic Cultural Organization Commission

mental Sustainable phic Developmen n Goals



AMERICA

RTH

Seabed 2030 Regional Data Assembly

ASIA



GEBCO Global Products



Seabed 2030: Regional Centers

- Coordinate with stakeholders
 - Build upon ongoing regional efforts including IBCs
 - Develop mechanisms for attribution
 - Assemble regional data products

North Pacific-Arctic Ocean Atlantic-Indian Ocean South and WestPacific Ocean Southern Ocean

THE NIPPON FOUNDATION

ENC Data Contributions to GEBCO

Usage bands 2 & 3 provided after IHO calls 2006 and 2016



Coordinating with IBCs

- Seabed 2030 Atlantic/Indian Oceans RDACC
 - IBC of the Caribbean Sea & Gulf of Mexico (IBCCA)
 - IBC of the Central Eastern Atlantic (IBCEA)
 - IBC of the Mediterranean (IBCM)
 - IBC of the Western Indian Ocean (IBCWIO)
- Seabed 2030 South & West Pacific RDACC
 - IBC of the South Eastern Pacific (IBCSEP)
- Seabed 2030 Arctic/North Pacific RDACC
 - IBC of the Arctic Ocean (IBCAO)
 - IBC of the Caribbean Sea & Gulf of Mexico (IBCCA)
- Seabed 2030 Southern Ocean RDACC
 - IBC of the Southern Ocean (IBCSO)





- ✓ Data centers established 2018
- Initial regional data products generated and passed to Global Center
- New GEBCO grid to be released at spring of 2019
- Establishing connections with regional stakeholders






How to participate

- Contribute information about existing data coverage
- Contribute data
 - Gridded data products
 - Points from ENCs
- Share information about future mapping plans
- Participate in 2019 Regional Mapping Meetings & GEBCO Meetings

atlantic-indian@seabed2030.org





Capacity-building initiative:

The Postgraduate Certificate in Ocean Bathymetry

Designed to train a new generation of scientists and hydrographers in ocean bathymetry



and taught at: The Center for Coastal and Ocean Mapping / Joint Hydrographic Center; University of New Hampshire, USA

SEE CIRCULAR LETTER 12/2019 - 11 February 2019



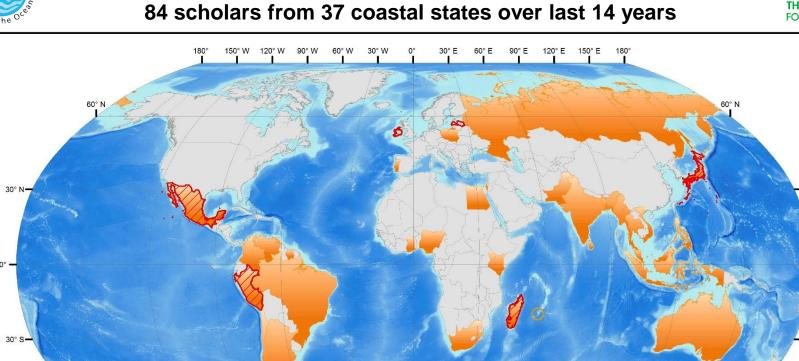


The Nippon Foundation / UNH Postgraduate Certificate in Ocean Bathymetry Designed to train a new generation of scientists and hydrographers in ocean bathymetry





60° S





60° S

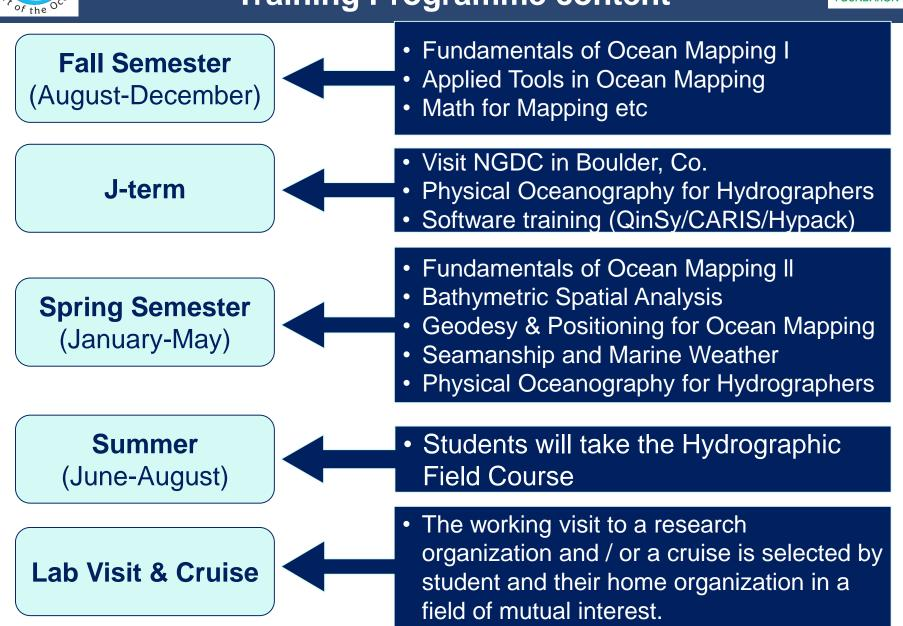


Bath

GEBC

Postgraduate Certificate in Ocean Bathymetry Training Programme content








Nippon Foundation / UNH Training programme

- •Students **MUST** also undertake a working visit to another research organization and a research cruise over the summer (selected by student and home organization in field of interest)
- The lab is included to round out the students training, to help them build their new make new contacts and to deepen some of their newly-acquired theoretical knowledge.
- This training includes familiarization with the programs the visited organization is engaged in, as well as some directed work under supervision.
- BUILDS ALUMNI NETWORK





- Postgraduate certificate in Ocean Bathymetry
- UNH Graduate Certificate in Ocean Mapping
- FIG/IHO/ICA Category A hydrography (theory)
- Networks they develop are most significant
 - amongst GEBCO scholars and CCOM graduate students as well as other alumni of the training programme
 - through interactions with academic, scientific and business leaders at CCOM through lab visits, internships, cruises and other GEBCO meetings and projects



Thank you!

David Wyatt Assistant Director, Survey and Operations IHO Secretariat adso@iho.int

https://seabed2030.gebco.net