

# UNITED KINGDOM NATIONAL REPORT

## 10<sup>TH</sup> SOUTHERN AFRICA AND ISLANDS HYDROGRAPHIC COMMISSION (SAIHC) MEETING

Lisbon, Portugal

17<sup>th</sup> – 18<sup>th</sup> September 2013

This report supplements the UK Generic National Report, posted on the UKHO website (see www.ukho.gov.uk → About Us → Role & Purpose → UK National Report) and describes UK's activities of direct relevance to the SAIHC Region.

Page intentionally left blank

#### 1. UNITED KINGDOM HYDROGRAPHIC OFFICE (UKHO)

#### **UK Delivery of Hydrographic Services**

**1.1** The UK delivery of hydrographic services is described in the UK Generic National Report. However, it is worth highlighting the close liaison which exists between UK's Hydrographic Office (UKHO) and UK's maritime administration Maritime & Coastguard Agency (MCA) in providing a co-ordinated approach to hydrographic and maritime safety representation both nationally and internationally.

## **UKHO Governance and Targets**


1.2 This is described in the UK Generic National Report, see www.ukho.gov.uk  $\rightarrow$  About Us  $\rightarrow$  Role & Purpose  $\rightarrow$  UK National Report



**1.3** Details of the UKHO's organization are provided in the UK Generic National Report (section 1) together with general contact details. Specific contact details relevant to the SAIHC region are included at the end of this report.

## **Production Systems**

**1.4** This is described in the UK Generic National Report.



**1.5** The UK is committed to the bilateral arrangements which it has developed in cooperation with other international government hydrographic authorities, covering a range of topics, including the use of copyright data, and also promotes other forms of co-operation between the participants, helping to enhance international maritime safety and protection of the environment.

#### 2. SURVEYS

2.1 Details of the management of civil hydrographic surveys in UK Home Waters are provided in the UK Generic National Report, and on the UKHO website. UK's National Hydrographic Committee (known as the UK Civil Hydrography Annual Seminar (CHAS)) meets on an annual basis and provides the necessary breadth of interests to ensure that all surveying requirements are taken into account when prioritizing the work of the Civil Hydrography Programme (CHP). CHAS was expanded in 2007 to include a much wider range of organisations which conduct hydrographic surveys, and has been considerable successful in promoting co-operation between these organisations.

- 2.2 Any requests for survey assistance from nations within the SAIHC region will be assessed within the UK MoD, with advice from UKHO. UKHO can also contribute to project management of hydrographic surveys, and has a post dedicated to the phased development of new international survey activity and capability. It acts as the initial point of contact for UKHO involvement in direct overseas surveying schemes, including UK Overseas Territories and involvement in Regional Hydrographic Commission initiatives. Further information can be obtained from (InternationalPartenering@ukho.gov.uk).
- 2.3 In September 2012 HMS Protector undertook three surveys around St. Helena in the South Atlantic. An approach survey to James Bay was undertaken, results of the survey can be see in Figure 1.

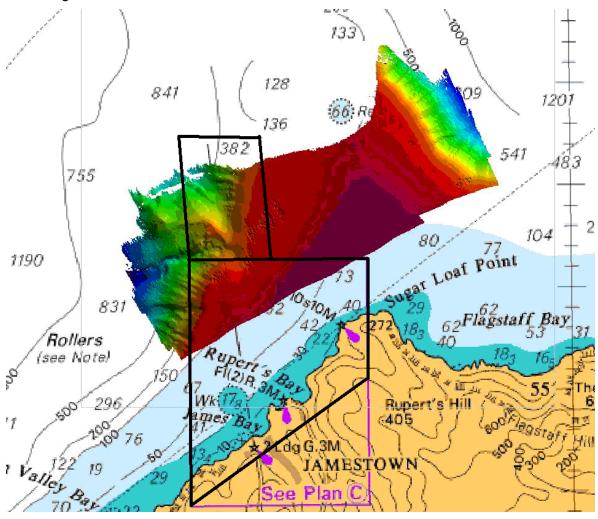


Figure 1 Survey of James Bay, St Helena

An investigation was undertaken on the wreck RFA Darkdale with minimum depth 17.8m to confirm its true position and the results can be see in Figure 2.

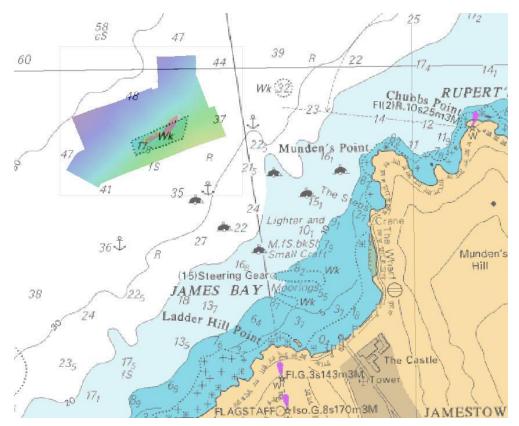


Figure 2 Wreck investigation survey

Whilst at St Helena HMS Protector took the opportunity to survey the 200m contour as can be seen

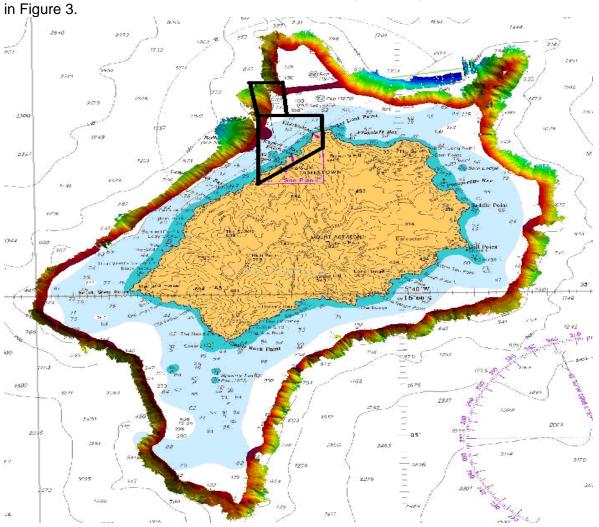


Figure 3 Survey to define the 200m contour

#### 3 CHARTS

**3.1** UK's Generic National Report provides information on UK's portfolio of chart products and services. The following paragraphs provide information specifically relevant to the SAIHC region.

## **Paper Charts**



3.2 Information on UK's chart portfolio is provided on the UKHO website. The following paragraphs provide information specifically relevant to the SAIHC region.

The following charts have been published since the last SAIHC meeting as New Charts or full New Editions:

GB Chart Number	INT Chart Number	Title	Published
665	7695	Approaches to Zanzibar	13/09/12
693	7692	Dar es Salaam	11/10/12
4137	2612	Walvis Bay Harbour	08/11/12
4138	2613	Approaches to Walvis Bay	08/11/12
4163	7550	Mbashe Point to Port Shepstone	08/11/12
644	7581	Baia de Maputo	29/11/12
1769	2655	Islands and Anchorages in the South Atlantic	27/12/12
1497	7735	La Reunion	11/04/13
4160	7533	Ngqura Harbour	18/04/13
2758	-	Porto da Beira	09/05/13
666	7702	Port Mombassa	30/05/13
3877	7055	Mozambique Channel (Northern part)	18/07/13
646	-	Porto de Maputo	25/07/13

The following charts are scheduled for publication in the next six months:

GB Chart Number	INT Chart Number	Title
4171	7560	Port Shepstone to Tugela River
2949	7056	Mtwara to Lamu
3878	-	Mozambique Channel (Central part)
3880	-	Mozambique Channel (Southern part)

## **Digital Charts**



**3.3** As noted in section 3.1, UK's Generic National Report provides information on UK's portfolio of chart products and services. The following paragraphs provide information specifically relevant to the SAIHC region.

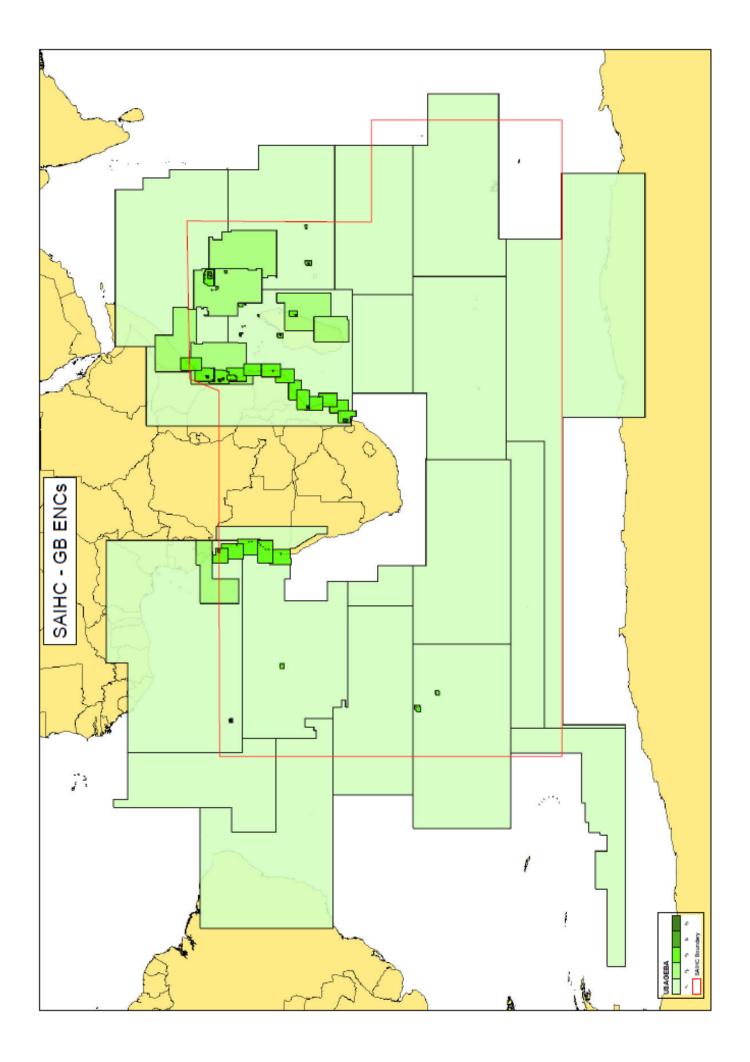
## **ENCs**

3.4 Within the SAIHC Region, UK has published 109 ENC cells.

The breakdown by usage band is shown in the table below:

SAIHC Region			
ENC Usage Band	Number of GB ENC's		
Usage Band 1	20		
Usage Band 2	7		
Usage Band 3	33		
Usage Band 4	33		
Usage Band 5	16		
Usage Band 6	0		
Total Number of ENC'S	109		


The diagram overleaf shows the current status of UK ENC's within the SAIHC Region.



#### **ENC** Distribution

**3.6** The UKHO, along with other European hydrographic offices, was a founder member of the IC-ENC RENC. IC-ENC (International Centre for ENCs) concentrates its efforts on the validation and consistency of ENC data and leaves the marketing of ENCs to the shipping industry to its value-added resellers and chart agents. Additional details can be found on the IC-ENC website (<a href="www.ic-enc.org">www.ic-enc.org</a>). UKHO actively supports IC-ENC as the world's leading facilitator of getting carriage-compliant ENCs on to the bridges of shipping across the globe.

### 4. PUBLICATIONS



The current status of Admiralty Sailing Directions in the SAIHC region is as follows:

NP01 Africa Pilot Vol 1 July 2012

New Editions Published since last SAIHC meeting:

NP03 Africa Pilot Vol 3 May 2013

New Editions to be published in next twelve months

NP02 Africa Pilot Vol 2 due March 2014 NP39 South Indian Ocean Pilot due September 2014

These publications are all maintained on a continuous revision cycle with new editions approximately every three to five years.

## 4.2 Digital Publications



The UKHO continues to develop digital equivalents to its existing paper publications; these have advantages to the mariner of providing additional functionality and minimising the task of updating.

**4.3** The Admiralty digital catalogue may be downloaded free from the UKHO website (www.ukho.gov.uk); it includes details of all paper and digital charts and publications and is updated weekly. It is a useful tool to check on the ENC coverage within the region and to show the latest edition dates of both charts and publications.

#### 5. MARITIME SAFETY INFORMATION



- **5.1** The UK's principal responsibility within the SAIHC region is for its British Overseas Territories namely St Helena, Ascension and Tristan da Cunha, along with those Commonwealth of Nations countries where the United Kingdom is the producer of primary charting, including Kenya, Maldives, Mauritius, Seychelles, and Tanzania.
- **5.2** UK maintains close liaison with the co-ordinators for NAVAREA VII (South Africa which covers most of the SAIHC area) and NAVAREA VIII (India which covers a small part of the area to the NE and East). Meteorological Information and Navigational Warnings are promulgated on SAFETYNET through the AOR(E) and IOR satellites; coastal warnings are broadcast on NAVTEX from stations at Walvis Bay, Cape Town, Port Elizabeth and Durban. Walvis Bay NAVTEX, which has been out-of-service since February 2011, is expected to be recommissioned by the end of 2013, or early 2014. Coastal warnings are also available on SAFETYNET for the areas around Mayotte, Reunion, and the Kerguelen Islands.
- 5.3 There is only a limited availability of MSI in the SAIHC region with only South Africa and Namibia having established GMDSS or WWWNS facilities. Whilst the International SAFETYNET service has been in existence for many years, expansion of NAVTEX services are required, particularly to cover the area of the Mozambique Channel. An IMO proposal to establish a NAVTEX site on the Seychelles has not progressed beyond the request for tenders stage. The implementation of such a site, particularly in this area of the world where acts of piracy are a major concern, would be fully supported by the IMO NAVTEX Coordinating Panel.

#### 6. C-55 (previously known as S-55) LATEST UPDATE

- 6.1 As described in the UK Generic National Report, the UKHO is committed to providing regular updates to the C-55 entries for UK Home Waters and its Overseas Territories. For the latest update see C-55; we have incorporated the additional breakdown of chart coverage (percentage of metric and WGS84 charts) as requested in IHO Circular Letter 102/2008.
- **6.2** UK has also provided assistance to update C-55 entries to other countries, including Kenya, Maldives, Mauritius, Seychelles, and Tanzania, where the UKHO is the producer of primary charting, recognising that local input remains critical to the maintenance of C-55 as an up-to-date and authoritative reference document.

#### 7. CAPACITY BUILDING

- **7.1** UK fully supports the IHO Capacity Building Sub-Committee (CBSC) strategy and particularly its emphasis on putting in place Phase 1 and appropriate Phase 2 capacity in place to enable coastal states to meet their obligations under SOLAS Chapter V Regulations 4 and 9. UK will continue to contribute resources to both CBSC initiatives and to providing bilateral assistance.
- **7.2** UKHO has a post dedicated to capacity building. Its key aims are to ensure that capacity building is properly considered in UKHO activity and that UKHO's capacity building activities are fully coordinated. It acts as the initial point of contact for UKHO involvement in capacity building activities, including UK involvement in regional hydrographic commission initiatives and IHO Capacity Building Sub Committee activities. It will have a particular responsibility for UK

Overseas Territories and liaison with UK's Foreign and Commonwealth Office and with overseas High Commissions to generate phased development of capability and new survey activity. Further information can be obtained from Mr. Jeff Bryant (<a href="mailto:ieff.bryant@ukho.gov.uk">ieff.bryant@ukho.gov.uk</a>). Mr. Bryant is the Capacity Building Coordinator for the MACHC, NIOHC and RSAHC regions.



A general description of training provided by UKHO is included in the UK Generic National Report. Further details of the training opportunities offered by the UKHO can be found on the UKHO website.



The UKHO strongly supports the successful uptake of ECDIS using ENC, and is happy to assist other nations to produce, maintain and distribute ENCs. Details of courses, sponsorship, venues and options for bespoke training provided by the UKHO are included in the UK Generic National Report.

## 7.5 Survey Training at Flag Officer Sea Training - Hydrography, Meteorology and Oceanography (FOST-HM)

Nationally and internationally certified courses delivered by FOST-HM in Plymouth, are described in the UK Generic National Report.

### 8. OCEANOGRAPHIC ACTIVITIES

This is described in the UK Generic National Report.

#### 9. OTHER ACTIVITIES

## **UK Celebrations for World Hydrography Day**

The IHO theme for the 2013 World Hydrography day was

"Hydrography - underpinning the blue economy"

The UKHO will be celebrating World Hydrography Day 2013 at a reception held the National Oceanography Centre, Southampton on 28<sup>th</sup> October 2013, hosted by Mr Ian Moncrieff CBE (Chief Executive, UKHO) and Rear Admiral Tom Karsten (National Hydrographer, UKHO).



This year our co-hosts will be the Maritime and Coastguard Agency, Associated British Ports; Southampton and the National Oceanography Centre, reflecting the wide reaching theme. Our guests have been invited from across the maritime sector to a presentation and networking event highlighting the value of hydrography to the UK Economy.

The annual presentation of the Alexander Dalrymple award will be made at the reception. The award is a symbol of recognition for outstanding dedication and contribution to hydrography and as such is an extremely prestigious award in this sector. It takes its name from Alexander Dalrymple who established the Hydrographic Office in 1795 and is regarded as a leading figure in the history of the development of hydrography.

## 10. CONCLUSION

The UKHO continues its commitment to carrying forward hydrographic activities through the work of the IHO's Regional Hydrographic Commissions, and notes that each commission has its own particular opportunities and challenges.

UK has a strong commitment to the Southern Africa region, through its primary charting responsibilities and through its continuing interest in developing regional hydrographic self-sufficiency through capacity building measures.

The UK, through the UKHO and the national maritime administration (MCA), continues to pursue opportunities to improve access to bathymetric data gathering in waters around British Overseas Territories, particularly to support long-haul deep-sea traffic.

There is a continuing challenge to link the scarce local data gathering resources into a broad programme of prioritised chart compilations and new editions.

The provision of adequate ENC coverage, in support of the IMO carriage requirement for ECDIS that comes progressively into force from 2012, presents a significant challenge in the SAIHC region as well as others.

With a diverse range of shipping interests in the Region, improving the effective distribution of hydrographic publications and updates remains paramount.

Taunton, September 2013

#### **UKHO POINTS OF CONTACT**

UKHO Website: www.ukho.gov.uk

The general UKHO address is:

United Kingdom Hydrographic Office,

Admiralty Way, TAUNTON Somerset TA1 2DN

United Kingdom

E-mail: <u>international relations.ukho@ukho.gov.uk</u>

Telephone: +44 (0)1823 337900 Fax: +44 (0)1823 284077

For further information on this report, UKHO representation in international fora, and UKHO activities in general, please contact:

or

Mr Nigel Sutton, Miss Kerrie Howard,

International Relations Manager International Relations Specialist,

Telephone: +44 (0)1823 337900 ext 4123 Telephone: +44 (0)1823 337900 ext 3684 E-mail: +44 (0)1823 337900 ext 3684 E-mail: +44 (0)1823 337900 ext 3684 Kerrie.howard@ukho.gov.uk

For bilateral arrangements and other international partnering matters within the MACHC region, please contact:

Mr George Wallace,

Mr Jeff Bryant,

Mr George Wallace, Head of International Partnering (Middle East and Africa)

International Capacity

Manager

Telephone: +44 (0) 1823 337900 ext 5053 E-mail: George.Wallace@ukho.gov.uk

Telephone: +44 337900 ext 3821

E-mail:

Jeff.Bryar

<u>.gov.uk</u>

For charting matters in the SAIHC region, please contact:

Mrs Cathy Tunks,

Geographic Manager, Regional Team 4C

E-mail: Cathy.Tunks@ukho.gov.uk
Telephone: +44 (0)1823 337900 ext 4133

For matters related to Sailing Directions within the SAIHC, please contact:
Coast of Africa
Southern Indian Ocean
Mr Richard Ley,
Mr Simon Thomas,

E-mail: Richard.Ley@ukho.gov.uk
Telephone: +44 (0)1823 337900 ext 4232
E-mail: Simon.Thomas@ukho.gov.uk
Telephone: +44 (0)1823 337900 ext 5021